



# ANNUAL STATUS UPDATE FOR: REDUCTION OF TOXICS LOADINGS TO THE NIAGARA RIVER FROM HAZARDOUS WASTE SITES IN THE UNITED STATES

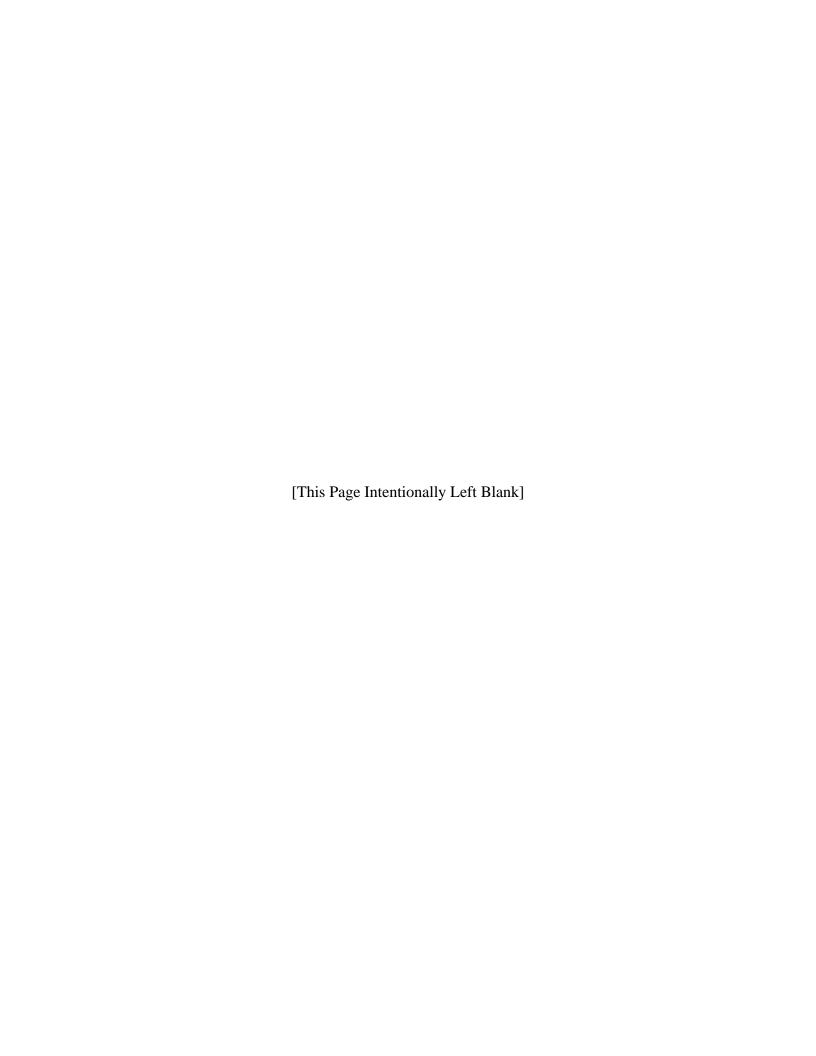
# Report for the Year Ending 2011

Prepared by the United States Environmental Protection Agency-Region 2 in conjunction with the New York State Department of Environmental

Conservation-Region 9

FINAL

March 23, 2012



# TABLE OF CONTENTS

Executive Summaryi
Introduction
Status of Remediation Progress
Overview
Project Highlights
Estimated Remediation Costs
Future Challenges and Opportunities for the NRTMP
Glossary
References 24
Appendix A: Priority Niagara River Hazardous Waste Sites: Site Remediation Status Summaries
1) Occidental Chemical Corporation, Buffalo Avenue
2) Niagara County Refuse Disposal
3) DuPont Necco Park
4) CECOS International
5) Occidental Chemical Corporation, Hyde Park
6) 102nd Street
7) Bell Aerospace Textron
8) Durez Corporation, Packard Rd. Facility, Niagara Falls (formerly OCC-Durez Div)
9) Occidental Chemical Corporation, S-Area
10) Stauffer Chemical
11) Solvent Chemical
12) Vanadium Corporation of America (formerly SKW Alloys)
13) Olin Corporation
14) DuPont, Buffalo Avenue
15) Buffalo Color Corporation Site
16) Buffalo Color Corporation, Area D
17) Bethlehem Steel Corporation Site
18) River Road (INS Equipment)
19) Niagara Mohawk Cherry Farm
20) Frontier Chemical, Pendleton
21) Frontier Chemical, Royal Avenue
22) Occidental Chemical Corporation, Durez Division, North Tonawanda
23) Gratwick Riverside Park
24) Mobil Oil
25) Iroquois Gas-Westwood Pharmaceutical
26) Booth Oil

Appendix B: Remediation of Additional Pollutant Source Summaries: Site Remediation Status Summaries

# LIST OF TABLES

Table 1. 18 NRTMP Priority Toxic Chemicals	1
Table 2. Gradient/Geotrans Prioritization of Waste Sites According to Potential Toxic Loadings	
to Niagara River in 1988.	4
Table 3. Summary Status of the 26 Priority Waste Sites.	5
Table 4. Beneficial Use Impairments for Niagara River and Buffalo River AOCs	13
LIST OF FIGURES	
Figure 1. Location of significant Niagara River waste sites addressed in the NRTMP	2
Figure 2. Environment Canada's Niagara River Upstream/Downstream Surface Water Sampling	5
Locations	14



# **Executive Summary**

For over two decades, the Niagara River has been the focus of attention between four environmental agencies in the United States and Canada ("the Four Parties"). On February 4, 1987, the Four Parties signed a Declaration of Intent (DOI) to achieve significant reductions of toxic chemical pollutants in the Niagara River. The DOI outlined the principles and activities to be followed and was combined with a detailed annual work plan which forms the Niagara River Toxics Management Plan (NRTMP). The Four Parties agreed upon a specific list of 18 'priority toxics' targeted for reduction through the NRTMP. A key sub-objective and milestone of the NRTMP DOI was to achieve a 50% reduction of ten specific priority toxics believed to be from significant Niagara River sources by 1996. Overall, the NRTMP has met its 50% reduction goal for the ten targeted priority toxics, and some by more than 75% through actions addressing point and non-point sources of toxic contamination. In December 1996, the Four Parties formally re-affirmed, by Letter of Support, their commitment to continue reductions of priority toxic loadings to the Niagara River.

A 1988 study identified 33 hazardous waste site clusters identified as the principal sources of toxic pollutant loadings to the Niagara River. The sites were prioritized into three categories: Category I (sites with loadings greater than 50 lbs/day), Category II (sites with loadings between 1 and 50 lbs/day), and Category III (sites with loadings less than 1 lb/day). The EPA and New York State Department of Environmental Conservation (DEC) consolidated the 33 cluster sites into a priority list of 26 sites consisting mostly of Category I and II, which were determined to be responsible for ~700 lbs/day of the 18 priority toxic chemical loadings to the Niagara River, and, represented the most significant input of non-point source loadings (99.9%) from the U.S. side. The complete remediation of these sites became the primary focus of the NRTMP to achieve the common goals of the Four Parties agreement. To date, key actions addressing non-point sources include completing 21 of the total 26 priority hazardous waste sites. The remaining five sites (Mobil Oil, Frontier Chemical - Royal Ave., Vanadium Corporation Operable Unit (OU) #3, Bethlehem Steel Corporation, and Buffalo Color Corporation Areas A,B,C, and E) have remedial actions pending or underway (detailed status discussed later in this report). Upstream/Downstream (U/D) water quality monitoring data for the period April 2004 through March 2005 shows annual average concentrations for 6 of the 18 priority toxics (mercury, arsenic, lead, total chlordane, octachlorostyrene (OCS), and benzo(a)anthracene (a polycyclic aromatic hydrocarbon [PAH]) are now below the most stringent agency water quality criteria at Fort Erie (FE) and Niagara-on-the-Lake (NOTL), the two primary sampling stations of Environment Canada's Upstream/Downstream Niagara River monitoring program. It is important to note that principal sources for 2 of the priority toxics (tetrachloroethylene and toxaphene), although not being measured as part of the U/D program, have been eliminated by actions taken in other programs. Specifically, tetrachloroethylene contaminated water previously discharged from the Falls Street Tunnel to the Niagara River has been redirected to the Niagara Falls Wastewater Treatment Plant. Toxaphene use as a pesticide was discontinued in 1982 before EPA banned all general uses of the compound in the United States and its territories in 1990.

The commitment to reduce toxic loadings through the NRTMP continues. The Four Parties are in the process of evaluating past achievements and future opportunities that exist to coordinate with other related program initiatives occurring within the basin utilizing available expertise and resources. Further evaluation is needed on the opportunities that exist to continue to reduce toxic contaminant levels from U.S. sources within the Niagara River. To meet this challenge, the NYSDEC will be conducting a project titled "Reassessment of Niagara River Area of Concern (AOC) Sources of Contamination" in 2012 and 2013. This project, funded by the EPA Great Lakes Restoration Initiative, supports the NRTMP and the Great Lakes Water Quality Agreement, pursuant to Public Law 112-10 and builds upon previous studies and monitoring efforts (completed in the late 1980s to mid 1990s) conducted through the NRTMP. Sample collection and analysis will focus on hazardous waste sites, wastewater discharges and primary tributaries. The expected outcomes

include further reduction of toxic substances entering the Niagara River and the eventual removal of five of the seven beneficial use impairments (BUIs) present at this AOC. Specifically, this action will help meet these goals by making progress towards delisting the following five BUIs: restrictions on fish and wildlife consumption; fish tumors or other deformities; restrictions on dredging activities; degradation of benthos; and bird or animal deformities or reproduction problems.

[This Page Intentionally Left Blank]

# Acronyms

AOC area of concern

BNR Buffalo Niagara Riverkeeper BSC Bethlehem Steel Corporation BUI Beneficial Use Impairment

CMS Corrective Measure Study COC Chemical of concern

DDT primarily 1,1'-(2,2,2-trichloroethylidene)-bis/4 chlorobenzene
DEC New York State Department of Environmental Conservation

DNAPL Dense non-aqueous phase liquids

DOI Declaration of Intent

EC Environment Canada

EPA U.S. Environmental Protection Agency ERP Environmental Remediation Project

FE Fort Erie

HSWA Hazardous and Solid Waste Amendments

IRM Interim Remedial Measure

LNAPL light nonaqueous phase liquid

MGP Manufactured gas plant

MOE Ontario Ministry of the Environment

NAPL Non-aqueous phase liquids NOTL Niagara-on-the-Lake NPL National Priority List

NRTMP Niagara River Toxics Management Plan

OCC Occidental Chemical Corporation

OCS octachlorostyrene

OM&M Operation, Maintenance & Monitoring

OU Operable Unit

PAH Polycyclic aromatic hydrocarbon

PCBs Polychlorinated biphenyls PRP Potentially Responsible Party

RA Remedial Action

RAC Remedial Advisory Committee

RAP Remedial Action Plan
RAS Remedial Action Selection

RCRA Resource Conservation and Recovery Act RD/RA Remedial Design/Remedial Action

RFI RCRA Facility Investigation

RI/FS Remedial Investigation/Feasibility Study

ROD Record of Decision

RRT Requisite Remedial Technology

SPDES New York State Pollutant Discharge Elimination System

SVOC semivolatile organic carbon

SWMU Solid Waste Management Unit

TCDD Tetrachlorodibenzo-p-dioxin

TCLP Toxicity characteristic leaching procedure

TCP Trichlorophenol

U/D upstream/downstream USGS U.S. Geological Survey

VHB Vertical hydraulic barrier VOC Volatile organic compounds

WWTP Wastewater treatment plant

#### Introduction

Since 1987, the Niagara River has been the focus of attention for four environmental agencies in the U.S. and Canada, called "The Four Parties". The Four Parties signed a Niagara River Declaration of Intent, pledging

#### THE FOUR PARTIES

U.S. Environmental Protection Agency (EPA)

Environment Canada (EC)

NY State Department of Environmental Conservation (DEC) Ontario Ministry of the Environment (MOE)

cooperation to achieve significant reductions of toxic chemical pollutants in the Niagara River (DOI 1987). The Declaration of Intent and a work plan form the Niagara River Toxics Management Plan (NRTMP).

#### **Table 1. 18 NRTMP Priority Toxic Chemicals**

Benz(a)anthracene*	Mirex/PhotoMirex*
Benzo(a)pyrene*	Octachlorostyrene
Benzo(b)fluoranthene*	PCBs*

Benzo(k)fluoranthene\* DDTs
Chlordane Dioxin\*

Chrysene Tetrachloroethylene\*

Dieldrin Arsenic
Hexachlorobenzene\* Lead
Mercury\* Toxaphene

\* Targeted for 50% load reduction by 1996 from point & non-point Niagara River watershed sources using 1987 as a baseline.

Compounds in italics no longer exceed strictest agency criteria at Fort Erie (FE) and Niagara-on-the-Lake (NOTL).

Under the NRTMP, the Four Parties identified 18 persistent toxic chemicals as 'priority toxics' (Table 1). Actions to reduce the inputs of these priority toxics to the Niagara River have been aimed at point sources and non-point sources. Significant point sources on both sides of the Niagara River have been identified and are being addressed in U.S. and Canadian point source plans. In November 2010, EC (R.B Hill and P. Klawunn) completed a concentrations, loads, and trends report of toxic contaminants covering a 20-year period (1986/87 – 2004/05) based on data generated on a total 72 Niagara River analytes (including the 18 priority toxics) by the Upstream/Downstream (U/D) Monitoring Program.

The report observed the following long-term loading trends: most of the 72 analytes have a downward trend and are not exceeding the strictest agency criteria; certain polycyclic aromatic hydrocarbon (PAH) class compounds show upward trends most recently; most of the compounds that still exceed the strictest agency criteria show downward trends; and NOTL appears to have a greater number of compounds with a downward trend. Based on the most recent data available (U/D Program, 2004/05), 6 of the 18 priority toxics (mercury, arsenic, lead, chlordane, octachlorostyrene, and benzo(a)anthracene) are below the strictest criteria at both Fort Erie (FE) and Niagara-on-the-Lake (NOTL), the two primary sampling stations of Environment Canada's Upstream/Downstream Niagara River monitoring program. The downward trends of most compounds at NOTL suggest sources from the Niagara River watershed are being reduced or eliminated and existing management actions under the NRTMP are, in fact, working. The data does show that further study and evaluation is needed to identify, characterize, and eliminate certain sources of PAH class compounds, specifically benzo(a)pyrene and benzo(b/k)fluoranthene. A targeted study and evaluation to determine if the principal sources of these compounds are generated upstream of the Niagara River or Great Lakes basin agency -wide may be warranted.

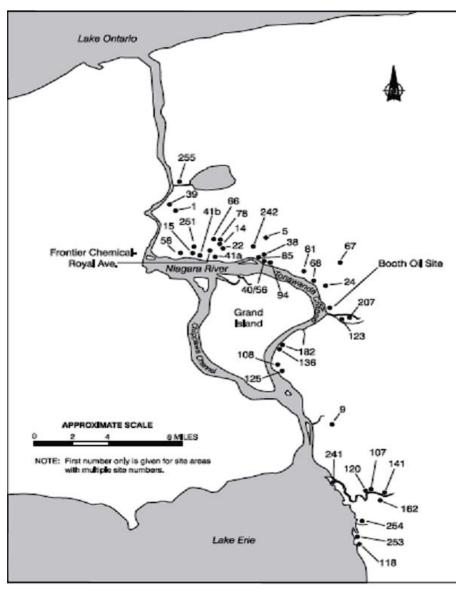


Figure 1. Location of significant Niagara River waste sites addressed in the NRTMP

USGS Site #s	Site Name
41b-49	Occidental Chemical Corp. (OCC), Buffalo Ave. Avenue
81	Niagara County Refuse Disposal
14	DuPont Necco Park
78a,b	CECOS International/Niagara Recycling
39	OCC, Hyde Park
40,56,85,94	102nd Street (Occidental 102nd Street site (#40), Olin 102nd Street site (#56), Griffon Park (#85), and Niagara River Belden site (#94)
5	Bell Aerospace Textron
66	Durez Corporation, Packard Road Facility (formally OCC, Durez Div.)
41a	OCC, S-Area
255	Stauffer Plant (PASNY)
251	Solvent Chemical
1	Vanadium Corp. (formerly SKW Alloys)
58,59,248	Olin, Buffalo Avenue
15-19,250	DuPont, Buffalo Avenue Plant
254	Buffalo Harbor Containment
120-122	Buffalo Color Corporation, including Area D
118	Bethlehem Steel Corporation
136	River Road (INS Equipment)
67	Frontier Chemical, Pendleton
24-37	OCC, Durez, North Tonawanda
253	Small Boat Harbor Containment
68	Gratwick Riverside Park
141	Mobil Oil
162	Alltift Realty
242	Charles Gibson
22	Great Lakes Carbon
182	Niagara Mohawk Cherry Farm
241	Times Beach Containment
108	Tonawanda Coke
107	Allied Chemical
207	Tonawanda Landfill
125-127	Dunlop Tire and Rubber
123	Columbus-McKinnon
38	Love Canal
9-15-141	Iroquois Gas/Westwood Pharmaceutical

Non-point sources of toxic chemicals to the Niagara River (e.g., leachate from hazardous waste sites, storm water runoff, and atmospheric deposition) are more difficult to quantify and control. Given the limited information available about non-point sources, the U.S. has proceeded with its actions based on the assumption that hazardous waste sites are the most significant non-point sources of toxic chemicals to the Niagara River.

In 1988, an EPA study estimated potential toxic pollutant loadings to the Niagara River from all known hazardous waste sites on the U.S. side of the Niagara River (Gradient Corp/Geotrans Inc 1988). The study compiled a list of 70 sites into 33 "cluster sites" largely based on the manner in which data has historically been collected. The study further placed them into three categories based on their potential loadings (in lbs/day) to the Niagara River. Figure 1 shows the locations of these 33 site clusters, as well as several other additional hazardous waste sites.

The study showed that a total estimated 694 lbs/day (315 kg/day) of toxic chemicals have the potential of migrating from these 33 cluster sites to the Niagara River. Because collection of site-specific transport data is ongoing, estimates were made based on certain assumptions, e.g. that groundwater flow is horizontal, and that pollutants behave in a conservative manner. These assumptions yielded conservative estimates (i.e., estimates of toxic loadings that are expected to be higher than the actual loadings).

Table 2 presents the 33 cluster sites divided into the three categories, based on Gradient/Geotrans 1988 estimates of their potential toxic loads to the Niagara River. The categories are as follows:

Category I: Sites with loading greater than 50 lb/day Category II: Sites with loadings from 1 to 50 lb/day Category III: Sites with loadings less than 1 lb/day

Sites from Category I and II collectively represented 99.9% of the total estimated loadings.

In November 1989, EPA and DEC issued a report which prioritized the 33 cluster sites into a list of 26 hazardous waste sites, consisting mostly of Category I and II, which were determined to be responsible for the ~700 lbs/day of the 18 priority toxic chemical loadings to the Niagara River (EPA/DEC 1989). Since 1989, EPA and DEC have reevaluated the universe of hazardous waste sites to identify those that new information shows are significant sources of toxic chemicals to the Niagara River. Seven additional sites have been added as potential significant sources. Updates on remediation progress at these seven sites are discussed later and summarized in Appendix B of this report.

EPA estimates actual input loading reductions from completed hazardous waste site remedial actions (RAs) have been from ~700 lbs/day to less than 50 lbs/day; this represents an approximate 94% reduction from the 1988 baselines for polychlorinated biphenyls (PCBs), dichlorodiphenyltrichloroethane (DDT), mirex, octachlorostyrene, chlordane, hexachlorobenzene, benz(a)anthracene, lead and others to the Niagara River. This estimate is based primarily on assuming 100% reduction at sites where the final RA is completed. It does not include the load reductions at other sites where interim remedial controls are in place (e.g.,

Table 2. Gradient/Geotrans Prioritization of Waste Sites According to Potential Toxic Loadings to Niagara River in 1988.

Category I: greater than 50	Category II: between 1 - 50	Category III: less than 1
lb/day	lb/day	lb/day
OCC, Buffalo Ave.	OCC, 102nd Street	Alltift Realty
Niagara County Refuse Disposal	Bell Aerospace Textron	Charles Gibson
Dane Marca Dada anda' 1	Durez Corporation, Packard	
DuPont Necco Park combined	Road Facility (formerly OCC, Great Lakes Carbon	
with CECOS International	Durez Division, Niagara Falls)	
OCC, Hyde Park	OCC, S-Area	Niagara Mohawk, Cherry Farm
	Stauffer Plant (PASNY)	Times Beach Containment
	Solvent Chemical	Tonawanda Coke
	Vanadium Corp. (formerly SKW Alloys)	Allied Chemical
	Olin, Buffalo Avenue Plant	Dunlop Tire and Rubber
	DuPont, Buffalo Avenue Plant	Columbus-McKinnon
	Buffalo Harbor Containment	Love Canal
	Buffalo Color Corporation,	Tonawanda Landfill
	including Area D	Tollawalida Landiiii
	Bethlehem Steel Corporation	
	River Road (INS Equipment)	
	Frontier Chemical, Pendleton	
	OCC, Durez, North Tonawanda	
	Small Boat Harbor Containment	
	Gratwick Riverside Park	
	Mobil Oil	

groundwater pump-and-treat systems are functioning at 3 of the 4 sites where remediation is underway and are expected to have already reduced off-site loadings). Since estimates could not be made for these sites with on-going remediation, actual reductions to date may be greater than the estimated 94%. Table 3 identifies the sites where final RAs are complete and the sites where remediation is not yet completed, but which have interim operational remedial systems that are expected to have reduced contaminant loads to the Niagara River.

Upon completion of 2 additional RAs, EPA's best estimates are that the estimated toxic chemical inputs from all sites collectively should be reduced by almost 98% from the 1989 inputs (EPA/DEC 1989).

Other estimates have been made of the potential loadings of the NRTMP priority chemical concentrations in groundwater and groundwater flow to the Niagara River from priority waste sites. These estimates are based on information that was not available when the Gradient/Geotrans estimates were developed. For example, a report by several site potentially responsible parties (PRPs) addressing groundwater loadings for ten of the NRTMP priority waste

Table 3. Summary Status of the 26 Priority Waste Sites.

The sites in interim remediation are also under investigation or design, and therefore are listed twice.

Investigation and Design Status	Remedial Action Status
Potentially Responsible Party (PRP) Search	Interim Remedy in Place, Final Pending or
	Under Construction
No sites in this phase	VANADIUM CORPORATION: OU#3 <sup>1</sup>
Site Investigation Underway	Frontier Chemical - Royal Avenue <sup>2</sup>
BETHLEHEM STEEL SITE <sup>3</sup>	BETHLEHEM STEEL <sup>3</sup>
Feasibility Study Underway	Buffalo Color Corporation Area A
MOBIL OIL: OU#2, #3, #5	MOBIL OIL: OU#1 and OU#3
	Remediation Completed (Operation,
Remedial Design Underway	Maintenance and Monitoring [OM&M]
2	Ongoing)
Frontier Chemical – Royal Avenue <sup>2</sup>	Stauffer Chemical
Buffalo Color Corporation Areas A and B	Frontier Chemical, Pendleton
Mobil Oil OU#4	Bell Aerospace Textron
	CECOS International
	Dupont Necco Park
	Durez Corporation, Packard Road Facility
	OCC, Durez, North Tonawanda
	DuPont Plant Site Buffalo Avenue
	Olin Plant Site
	Buffalo Color, Area D
	OCC, Buffalo Avenue
	102nd Street (Olin /OCC)
	River Road
	Niagara Mohawk, Cherry Farm
	Niagara County Refuse Disposal
	Iroquois Gas-Westwood Pharmacy
	Gratwick Riverside Park
	OCC S-Area
	Solvent Chemical
	Booth Oil
	OCC-Hyde Park

**<bol>
 Bolded** sites have updated project highlights reported below in more detail.

<CAPS> These sites, though not completed, have operational remedial systems that are expected to have reduced contaminant loadings to the Niagara River.

<sup>&</sup>lt;sup>1</sup> Preliminary investigations were completed. Two Interim Remedial Measures (IRMs) have been completed by PRPs for OU#1 and OU#2. A "No Further Action" Record of Decision was issued for OUs #1 and #2 in March 2006.

<sup>&</sup>lt;sup>2</sup> The remedial investigation/feasibility study (RI/FS) for soils and the upper bedrock (OU1) were completed in 2004 with a record of decision (ROD) issued in March 2006. PRP group to implement remedy under Order or will be referred to State Superfund for design of remedial action.

<sup>&</sup>lt;sup>3</sup> In 2004 DEC approved an interim corrective measures plan for the remediation of the Benzol Plant Area (i.e., the Coke Oven Area). Recovery-well installation was completed in December 2004. The system includes light non-aqueous phase liquids (LNAPL) recovery and groundwater collection and treatment. The system began operating in April 2005.

sites estimated priority chemical loadings from ten sites at 5.6 lbs/day (2.5 kg/day) prior to RA, and 0.0048 lbs/day (0.002 kg/day) after RA completion, a reduction of over 99% (CRA 1998). Since these estimates only consider the NRTMP priority chemicals, they are not comparable to the Gradient/Geotrans estimates of total toxic chemical loading. In addition, the report also used some assumptions (i.e. non-conservative assumptions) that would tend to reduce load estimates. Therefore, although actual loadings are likely greater than the estimates, the estimates do corroborate the reduction in toxic chemical loadings to the Niagara River achieved through remedial programs.

In addition to remediation efforts at the waste sites themselves under the NRTMP, it is also important to recognize the role of the Niagara Falls Waste Water Treatment Plant (WWTP) in reducing toxic inputs from a number of waste sites to the Niagara River. Based on information available in 1987, the U.S. identified the Falls Street Tunnel, a major unlined industrial sewer cut into the bedrock under the City of Niagara Falls, as the largest source of toxic pollutants from any of its point sources. By the mid-1980s, the Tunnel was only receiving overflows of wastewater from the sewers of a Niagara Falls industrial area, in addition to contaminated groundwater infiltrating from major waste sites via cracks in the Tunnel's bedrock walls. In contrast to flows from other point sources, effluent from the Falls Street Tunnel entered the Niagara River untreated. In 1993, EPA and DEC required the City of Niagara Falls to treat the Falls Street Tunnel discharges during dry weather at the Niagara Falls WWTP. Data gathered by the U.S. indicate that WWTP treatment of the Tunnel's dry weather discharge has reduced mercury loadings by 70% relative to 1980 loads, tetrachloroethylene loadings by 85%, and the loadings of four other priority toxic chemicals by almost 100%.

Since the Falls Street Tunnel captures portions of the upper Lockport bedrock groundwater flow from seven hazardous waste sites, the actions taken to control discharge from the Tunnel reduce loadings from the following sites:

DuPont, Buffalo Avenue
OCC, Buffalo Avenue
Frontier Chemical, Royal Avenue
DuPont Necco Park
Durez Division, Packard Road Facility (formally OCC)

For this report, estimates of site loading reductions do not include those obtained through treatment of the Falls Street Tunnel dry weather flow.

Other program actions outside the NRTMP have eliminated principal sources of priority toxic compounds, such as toxaphene, primarily used in pesticides in the Great Lakes Region during the 1970s. Toxaphene, although not being measured as part of the U/D Program, was discontinued for use as a pesticide in 1982 before EPA banned all general uses of the compound in the United States and its territories in 1990. Although toxaphene is considered a very persistent chemical when released to soil lasting for up to 14 years, it is reasonable to conclude that harmful releases from sources to the Niagara River is unlikely due to detoxification by evaporation in the environment over time and its discontinued use for nearly 30 years.

# **Status of Remediation Progress**

#### Overview

As of the release of this 2011 NRTMP report, final RAs have been completed at 21 of the 26 sites which includes all "Category 1" sites (those with estimated contaminant loads of >50 lbs/day of priority toxic chemicals to the river). It is expected that the post-remedial Operation, Maintenance and Monitoring (OM&M) technology installed at certain sites could be operated, maintained, and monitored for continued effectiveness for up to 30 years or longer at other sites.

The remaining five sites (Mobil Oil, Frontier Chemical - Royal Ave., Vanadium Corporation OU#3, Bethlehem Steel Corporation, and Buffalo Color Corporation) have RAs pending or underway. Three of the five sites (Mobil Oil, Vanadium Corporation, and Bethlehem Steel Corporation) are operating interim remedial systems while progressing with completion of their final RAs. Start of construction of pending final RA for Vanadium Corporation OU#3 is anticipated during 2012. Remedial actions at Buffalo Color Corporation Areas A, B, C, and E were substantially completed in 2011, with the exception of a Vertical Hydraulic Barrier Wall (VHB) in Area A to compliment the effectiveness of the groundwater control system. The VHB is approximately 1000 feet in length and is scheduled for completion by the end of 2012. DEC is awaiting results of a Corrective Measures Study (CMS) required by a Consent Order with Tecumseh Redevelopment (current owner of the Bethlehem Steel Corporation site) to complete the remaining projects needed at the site with construction schedules. Frontier Chemical – Royal Ave. is in the process of evaluating the necessary work for their final RAs based on results of previous site studies. DEC will either enter into a Consent Order with Frontier Chemical – Royal Avenue. Responsible Party Group is to implement remedies in the 2006 ROD, or, refer to the State Superfund program for remedial design. Mobil Oil has completed remedial action at one operable unit with the remaining operable units in the Feasibility Study or Remedial Design stage.

#### **Project Highlights**

For each individual waste site, status summary tables are provided in Appendix A. Also, detailed site information for all 26 sites can be found in DEC's Environmental Site Remediation Database website<sup>1</sup>. Updated highlights of completed hazardous waste sites with continuing work and progress made at the five remaining sites with RAs underway, particularly since the November 2009 NRTMP progress report, are summarized below.

#### Occidental Chemical – Durez

- Initial remediation of the site was completed in 1995. Based on post remedial monitoring additional contaminated sediment from the bottom of the Pettit Creek cove area was removed in May 2000. The most recent report from caged mussel bio-monitoring (~2006), indicates elevated concentrations of dioxins and furans remain in sediment.
- In 2007, the DEC requested that Occidental undertake an investigation to identify the

<sup>1</sup> http://www.dec.ny.gov/cfmx/extapps/derexternal/index.cfm?pageid=3

source(s) that are contributing to the contaminant loading in the Pettit Creek cove and the Niagara River. In 2009 and 2010, reports were submitted detailing investigations of the Pettit Creek Flume and the cove. A draft work plan was also submitted for a Fish and Wildlife Impact Analysis of the cove. The DEC provided comments in Sept. 2010. Response and follow-up to those comments are pending. Site Management is ongoing at the Plant Site and Inlet Cove. This consists of groundwater collection, treatment and groundwater quality monitoring at the Plant Site and groundwater quality monitoring and non-aqueous phase liquid (NAPL) removal at the Inlet. Soil cover grasses have been allowed to grow at the Plant site until after August 15 for habitat objectives. Mowed buffer strips are in place where necessary for security and residential considerations. In addition, in 2011, Occidental has instituted ChemOx injections in several monitoring wells along the containment wall which had elevated volatile organics levels. This was done as a follow-up measure in an effort to reduce concentration of these chemicals in groundwater in the area of those wells.

#### Vanadium Corporation

- A Record of Decision compiling the results of operable units OU#1, OU#2, and OU#3 was issued in March 2006.
- Remedial actions were completed at OU#1 and OU#2 in 2007.
- The Remedial Design for the last remaining operable unit, OU #3, to address remaining surficial waste and slag waste consolidation and capping, site management plan, environmental easement, and periodic certification with long term monitoring was approved with comments in July 2010. Final RA design report submitted November 2010. RA Order has been signed. The remedial action to implement the remedy for OU#3 is anticipated to begin during the Spring of 2012.
- It should be noted that DEC's database has been revised as to provide for separate site numbers for each of these OUs. As such, OU#3 has been designated site number 932001 and OU #s 1 and 2 have been designated numbers 932001B and 932001C, respectively.

#### Buffalo Color Corporation Areas A, B, C, and E

- In March 2005 Honeywell (a PRP) entered into an Order on Consent to address groundwater contamination at the site by designing and installing a groundwater collection system. Design was completed in 2005. The construction was completed in 2007.
- Honeywell performed a bulk chemical removal at the Site starting in December 2005 and it is presently complete. The site though is not considered Resource Conservation and Recovery Act (RCRA) clean. The site has been transferred from DEC's RCRA unit to the Division of Environmental Remediation.
- Honeywell has completed their RI/FS for Areas A, B, C, and E as part of the June 30, 2006 Consent Order. The fieldwork began in January 2007 with a draft report Remedial Investigation Report submitted in September 2007. The RI/FS was completed in 2008. As a result of the RI/FS, a Brownfield Cleanup Plan application was submitted and was approved by the DEC in April 2009. The Remedial Work Plan was approved in May 2009. In Areas A and B, site preparation and demolition/removal of decommissioned

plat facilities and process equipment was completed in 2011. Building slabs and foundations from several demolished buildings were left in place for possible future reuse and as interim cover over any residual impacted soils. The final remedial plan for the soil and groundwater in Area A will involve the installation of a VHB to compliment the effectiveness of the groundwater control system. The VHB is approximately 1000 feet in length and is scheduled for completion by the end of 2012. Site preparation will also include the abandonment and decommission of unused process and storm sewers, which discharge to the Buffalo River, and will be replaced by a new water tight storm sewer system. Remedial objectives will be achieved by restricting contact to surface soils, removing impacted soils, and installation of a passive groundwater remediation system. The final remediation plan will also include the placement of a site wide integrated cover system to be completed in 2012. The final remedial plan for soil and groundwater in Areas C and E involved the removal of source material impacting groundwater quality and placement of oxidizing materials to treat residual volatile organic carbon (VOC)/semivolatile organic carbon (SVOC) groundwater contamination. Future routine monitoring will be used to gauge the effectiveness of the remedy for VOCs/SVOCs and determine if additional in-situ VOC/SVOC remediation measure are required. Certificates of completion, indicating cleanup and groundwater control objectives have been met were issued in 2010 (Area C) and 2011 (Area E).

#### Bethlehem Steel Corporation (BSC) Site

• BSC has completed the field work for the site investigation, and has prepared RCRA Facility Investigation (RFI) and human health risk assessment reports. These had been delayed due to negotiations over the scope and the need to collect additional data, but were finally submitted in December 2004. BSC completed limited remedial technology studies for two areas that appear to be the primary sources of groundwater contamination at the facility (the Acid Tar Pits and Coke Oven Areas). The EPA and DEC found the studies to be technically flawed and of limited value. BSC continues to study various potential remedial technologies.

In 2004 DEC approved an interim corrective measures plan for the remediation of the Benzol Plant Area (i.e., the Coke Oven Area). In November 2004, DEC issued a consent order to administer this project. Recovery-well installation was completed in December 2004. The system, which began operating in April 2005, includes LNAPL recover and groundwater collection and treatment. In 2005, Tecumseh Redevelopment Inc., a subsidiary of ISG and Mittal Steel, submitted brownfield applications to DEC for parcels containing about 300 acres. The Remedial Investigations and Alternative Analysis Reports are expected to be complete on all of the parcels in 2012.

#### Frontier Chemical - Royal Avenue

• In January 2001 the site was referred for RI/FS action under the NY State Superfund program. The Focused Remedial Investigation was begun in 2001. The RI/FS for the soils and upper bedrock (OU#1) was completed in early 2004. The ROD for OU#1 was signed in March 2006. The remedy calls for: removal of above grade structures and debris, Excavation of soils containing VOCs >100ppm, soil or asphalt cover system,

- groundwater control/treatment, a Site Management Plan, an Environmental Easement, Long-term Operation, Monitoring, and Maintenance, and periodic certification of the controls.
- In August 2008, an Order on Consent was executed with the PRP group to complete additional contaminated soils delineation for OU#1 and an RI/FS for OU#2. A work plan for those activities was approved by the DEC and attached to the Consent Order. The field work began in September 2008 and was completed in the spring of 2009. A draft report for that work was submitted in October 2009. The Department rejected the draft report, with comments, in a letter dated 12-31-09. A revised report was submitted in October 2010 and approved by the Department. The terms of the initial Consent Order have been fulfilled and the Order has automatically terminated.
- DEC is currently negotiating a remedial design/remedial action (RD/RA) order with the PRP group on the implementation of OU #1 and #2 remedies. A ROD amendment was issued and approved in March 2012 which revises the original remedy to allow for on-site thermal soil treatment instead of off-site disposal. Remedial activities are expected to commence in the summer of 2012.

#### Mobil Oil

- The ExxonMobil site is located in an industrial area of the Buffalo River and has been utilized as a petroleum refinery and storage facility since the 1880's. Though the refinery operations were terminated in the 1980's, past plant and terminal operations have been linked to contamination within the site. Currently, the largest active facility onsite is a petroleum distribution terminal. Several environmental investigations and interim remedial measures have been completed at the site, and on April 3, 2006, the site was entered into the Brownfield Cleanup Program (BCP) to address the comprehensive remediation of the site. Discharges from the site are currently mitigated by the operation of a well pumping system that acts to impede groundwater discharge to the Buffalo River. Based on the investigations conducted to date, the primary chemicals of concern (COCs) for the site are petroleum product, petroleum related SVOCs, PAHs, petroleum related VOCs, and metals. Characteristically hazardous concentrations of lead exist within the central and eastern soils of OU-2. COCs within the groundwater consist primarily of VOCs, and considerable quantities of separate phase product have also been detected on top of groundwater.
- The ExxonMobil site has been segregated into five OUs, based on past use and nature of the identified contamination. OU-1 encompasses several former residential parcels within the City of Buffalo. In 2007, OU-1 was remediated to commercial standards, which was accomplished through the removal and off-site disposal of 5,615 tons of soils contaminated with SVOCs.
- OU-2 was formerly used for the storage of refining and petroleum materials.
  Remediation of OU-2 in 2007 has resulted in the removal of approximately 22 miles of subsurface process piping. Recent investigations have been conducted, within OU-2, to determine the nature and extent of contaminated soil/fill materials. Bench scale and field investigative studies have been completed to assess remedial options in order to address any grossly contaminated soils.
- OU-3 is located along the northern shore of the Buffalo River, and had formerly been

- used for the housing and storage of petroleum and refining materials. Currently, active petroleum storage occurs at OU-3. Remedial efforts include the use of groundwater and product pumping systems, designed to capture product and prevent the migration of materials from entering the Buffalo River.
- OU-4 is located along the north shore of the Buffalo River. In the early 1900s, this area was filled with municipal wastes in order to realign the Buffalo River. More recently, OU-4 was used for the disposal of tank bottom sludge and petroleum storage. Completed remedial efforts for OU-4 include the operation of a Chem-Ox system to oxidize and mobilize (for extraction) a plume of free product. Operation of the Chem-Ox system was terminated in 2009, while additional remediation for the area is still necessary. Engineering designs are nearing completion and construction of an in-situ barrier wall is expected to begin in 2012.
- OU-5 includes the river sediments located along the north shore of the Buffalo River.

#### **Estimated Remediation Costs**

Estimates of the cost of remediation are available for most of the 26 priority hazardous waste sites. Where available, individual project costs for each site are provided for quick reference in summary tables located in Appendix A of this report. As indicated below, the total costs incurred to date are estimated to be at least \$442,869,000. Total future additional remedial and O&M costs are estimated to reach at least \$262,150,000.

Based on available estimates for 21 sites, following is the total amount incurred to date (costs for the remaining 5 sites are unavailable):

Federal	\$ 39.832 million
State	\$ 7.425 million
PRPs	\$ 395.772 million
Total	\$ 443.029 million

Based on available estimates for 12 sites, the total additional remedial and operation and maintenance costs expected in the future are as follows (costs for the remaining 14 sites are unavailable):

Federal	\$ 1.875 million
State	\$ 0.710 million
PRPs	\$ 259.564 million
Total	\$ 262.149 million

The estimated costs to date cannot be compared to the estimated costs expected in the future, because different sites are included in the estimates. It is also difficult to compare the relative contributions of federal, state, and PRP expenditures, because cost information for some sites was incomplete (e.g., some sites may have been able to provide federal or state costs but not PRP costs, and so on). However, the cost information does provide a sense of the magnitude of U.S. expenditures for hazardous waste site remediation in the Niagara River basin.

# **Future Challenges and Opportunities for the NRTMP**

A number of related initiatives are underway that present opportunities for possible merging or coordination with other activities and resources. These current initiatives include coordination of the NRTMP with the Niagara and Buffalo River AOC Remedial Action Plan (RAP) process; future monitoring, data collection and analysis; and remediation of additional pollutant sources.

<u>Area of Concern (AOC) RAP and Delistings</u> – The AOC delisting initiative is a top priority for the Four Parties over the next several years. The BUIs listed by both the binational Niagara River AOC and Buffalo River AOC are believed to be based on impacts of toxics chemicals which have been closely linked to the hazardous waste site inputs to the rivers.

Niagara River Area of Concern Remedial Action Plan: The Niagara River AOC, located in Erie and Niagara counties, extends from Smokes Creek near the southern end of the Buffalo Harbor and north to the mouth of the Niagara River at Lake Ontario. In 1994, the NYSDEC, through an appointed Remedial Advisory Committee (RAC), completed and published a Remedial Action Plan (RAP). To date, the RAC has identified 7 BUIs to be addressed (see Table 4). Past municipal and industrial discharges and hazardous waste disposal sites have been a source of contaminants to the Niagara River which have been linked to several BUIs in the AOC. Of the 26 priority waste sites discussed in this report, 21 sites are located directly in the Niagara River watershed basin. Of these 21 sites, nineteen sites have completed remedial construction and two sites (Frontier Chemical Royal Ave. and Vanadium Corporation) have remedial actions currently underway. It is understood by the Four Parties that the NRTMP initiative contributes greatly towards the restoration of wildlife and aquatic habitats, redesignation of beneficial uses from impaired to un-impaired, and the ultimate de-listing of the Niagara River AOC. Therefore, it is noted by the joint agencies as an example of bi-national cooperation on the Niagara River and as an important contribution to the RAP process in the AOC. It is expected that RAP implementation will progress at an aggressive pace over the next several years while the NRTMP works towards removing all remaining toxic pollutant inputs to the river.

Buffalo River Area of Concern Remedial Action Plan: The Buffalo River AOC is located in the City of Buffalo in Western New York State. The river flows from the east and discharges into Lake Erie near the head waters of the Niagara River. In 1989, a RAP was prepared by the DEC for the Buffalo River AOC. The DEC acted as RAP coordinator from 1989 – 2005 until the U.S. EPA Great lakes National Program Office selected the Buffalo Niagara Riverkeeper (BNR) as RAP implementation lead coordinators. To date, the BNR has identified 9 BUIs to be addressed (see Table 4). Of the 26 priority waste sites discussed in this report, one site (Bethlehem Steel Corporation Site) has direct local impacts to Buffalo Harbor to the north and on the western boundary of Lake Erie and four sites (Buffalo Color Corporation Site – Area A and B, Buffalo Color – Area C, D, E, Mobil Oil, and Iroquois Gas-Westwood Pharmaceutical) have direct local impacts to the Buffalo River. These five sites are part of the NRTMP 26 priority sites since they in turn have impacts to the head waters of the Niagara River (see Figure 1). Buffalo Color–Area C, D, E and Iroquois Gas-Westwood Pharmaceuticals have completed remedial construction and Mobil Oil, Buffalo Color Corporation Site - Area A, Bethlehem Steel have remedial actions currently underway. Buffalo Color – Area A, Bethlehem

Steel and Mobil Oil operate interim remedial systems while final remedial actions are completed. These NRTMP waste sites are listed as part of the Buffalo River RAP to be addressed towards restoring beneficial uses. Restoration and re-designation of the BUIs in Lake Erie, Buffalo and Niagara Rivers will ultimately result in delisting of the Buffalo River AOC as well as the Niagara River AOC.

Table 4. Beneficial Use Impairments for Niagara River and Buffalo River AOCs.

Niagara River AOC Beneficial Use Impairments	<b>Buffalo River AOC Beneficial Use Impairments</b>
Restrictions on fish and wildlife consumption	Restrictions on fish and wildlife consumption
Fish tumors or other deformities	Fish tumors or other deformities
Degradation of benthos	Degradation of aesthetics
Restriction on dredging activities	Degradation of benthos
Loss of fish and wildlife habitat	Restriction on dredging activities
Degradation of fish and wildlife populations	Loss of fish and wildlife habitat
Bird or animal deformities or reproductive problems	Tainting of fish and wildlife flavor
	Degradation of fish and wildlife populations
	Bird or animal deformities or reproductive problems

<u>Future Monitoring, Data Collection and Analysis</u> – In addition to the effectiveness of pollutant removal at the waste sites themselves, it is important to note that there are three components to the NRTMP monitoring plan: EC U/D Program; Bio-monitoring (mussels, young-of-year fish, wildlife); and source track down & analysis screening. In 2010, the Niagara River Secretariat prepared a trend analysis report covering the past 20 years of data collected in-water and compare concentration inputs at Fort Erie and Niagara-on-the-Lake. The EC U/D Program is expected to continue to be a valuable tool for assessing overall progress and future priorities as explained below in more detail.

In addition, DEC will be conducting a project titled "Reassessment of Niagara River AOC Sources of Contamination" in 2012 and 2013. This project, funded by the EPA Great Lakes Restoration Initiative, supports the NRTMP and the Great Lakes Water Quality Agreement, pursuant to Public Law 112-10 and builds upon previous studies and monitoring efforts (completed in the late 1980's to mid 1990's) conducted through the NRTMP. Sample collection and analysis will focus on hazardous waste sites, wastewater discharges and primary tributaries.

NRTMP Monitoring Program Plan: The NRTMP's primary mechanism for measuring improvements in water quality is the EC U/D Program. The U/D Program measures approximately 50 organic chemicals and includes the 18 NRTMP Priority Toxics in the dissolved and particulate phases at the head (Fort Erie) and the mouth (Niagara-on-the-Lake) of the Niagara River where it enters Lake Ontario (Figure 2). Water quality data is collected year-round and EC publishes a formal U/D Program report on every ~2 years of data. The most recent U/D Program report was published in 2007 and includes data from 2004/2005. Since 1987, high quality US and Canadian government monitoring program information provide clear evidence of reductions for most of the 18 Niagara River Priority Toxics in water, sediment and biological indicators in the range of 50% or greater by the 1996 target year. The EC U/D 20-year data trend report covering the period 1986/87 – 2004/05 was completed in 2010 and is currently being evaluated for setting priorities such as future track down and analysis studies to identify potential new sources of contaminants, new emerging chemicals, and NRTMP

management strategies for reducing these chemicals.

# Remediation of Additional

**Pollutant Sources** – The 1989 EPA/DEC Hazardous Waste Site Report identified the NRTMP's original 26 waste sites as highest priorities due to their potential to contribute over 90% of the total toxic chemical loadings to the Niagara River. These 26 sites and the estimated loadings were based on earlier studies and often on preliminary data. Although these 26 sites were of top priority for the NRTMP, numerous investigations and remedial actions at other site areas, some consisting of multiple individual sites, were being addressed under New York State's remedial programs. The additional efforts by DEC and EPA have

included seven additional sites described below now known to be

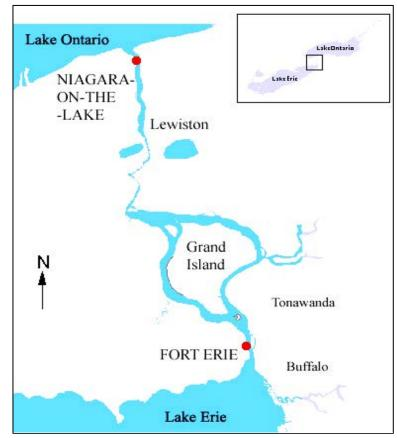


Figure 2. Environment Canada's Niagara River Upstream/Downstream Surface Water Sampling Locations

significant contributors of toxic contamination to the river but for which insufficient data existed in 1989 to include them in the NRTMP. For quick reference, see the summary tables for these projects located in Appendix B of this report. Also, detailed site information for all sites can be found on DEC's Environmental Site Remediation Database website<sup>2</sup>.

#### Citizens Gas Works Fourth Street - DEC Site #915167

The site is located on Fourth and Village Court streets in the City of Buffalo and is located in a mixed residential, commercial, and recreational setting approximately 1500 feet from the Lake Erie shoreline. The Citizens Gas Works operated on this property staring from the early 1900's. From 1934 to 1958, a portion of the property was also used by Greyhound Bus Company to service its vehicles. During a site evaluation in 1992 black tar material was found in one area of the property.

Soil/tar and groundwater samples were tested during the investigation and results showed contained up to 3300 ppm of benzene, 3000 ppm of toluene, 2700 ppm of xylenes, 3000 ppm of phenolic compounds, and 53,000 ppm of PAHs. Site groundwater also exceeded groundwater standards for benzene, toluene, xylenes, PAHs, and phenolic compounds. In August 1996, DEC and the New York State Department of Health (NYSDOH) did additional testing which detected surface soil samples containing up to 420 ppm of PAHs. The tar material was found to be a

<sup>&</sup>lt;sup>2</sup>http://www.dec.ny.gov/cfmx/extapps/derexternal/index.cfm?pageid=3

hazardous waste as it failed toxicity characteristic leaching procedure (TCLP) for benzene. The City of Buffalo conducted an investigation and submitted the RI/FS report in January 2001. An ROD was issued in 2001 requiring the removal of all contaminated tar materials from the site. The Remedial Action consisted of source removal by excavation and off-site disposal and /or treatment began in 2005 and was completed in early 2006. The excavated areas were backfilled with clean fill and restored as a surface parking lot and driveways for the Waterfront School. Contaminated soils along the main sewer were left behind and will be subject to an Environmental Easement. The site is being maintained and monitored according to the Site Management Plan, dated September 2006. NYSDEC performed two rounds of groundwater monitoring in 2007 and 2008. The results do not show significant groundwater contamination in the overburden strata.

# Former Buffalo Service Center - NYSDEC Site #C915194

This site is the location of a former Manufactured Gas Plant (MGP) which was operated by various companies from 1848 to 1948. The site was initially investigated by the owner - National Fuel Gas during the period 1989 to 2004. The investigation confirmed the presence of MGP wastes (containing benzene, toluene, ethylbenzene, xylenes, polycyclic aromatic hydrocarbons, total cyanides) in soil and groundwater at the site. In June 2005 a volunteer applied to the Brownfield Cleanup Program to remediate the site in preparation for building an office building. The site remediation consisted of excavation and off-site disposal of contaminated soils above the predetermined cleanup levels and backfilling with clean soil/material. Work began in summer 2005 and was completed in early 2006. An environmental easement requiring a Site Management Plan was filed on September 7, 2006 in the Erie County Clerk's office. Remaining groundwater contamination will be monitored by an Operation & Monitoring Plan. A Certificate of Completion was issued on November 30, 2006 and no longer poses a significant threat to the environment. The cleanup has resulted in the construction of an approximately 350,000 square foot Health Now building by Duke Realty at the remediated site. Groundwater at the site is being monitored in accordance with the Site Management Plan, dated October 2, 2006.

#### Alltift Landfill – DEC Site #915054

This site is a former landfill that was previously used for the disposal of domestic and industrial wastes. Environmental studies documented surface and groundwater contamination. According to Phase II Investigation documentation, Allied Corp. (National Aniline Division) disposed miscellaneous organic chemicals, chrome sludge, copper sulfate, nitrobenzene, monochlorobenzene, and naphthalene on a monthly basis in the landfill. A smaller landfill containing automobile shredder wastes, demolition debris, fly-ash and sand wastes was situated on top of the older chemical waste landfill. This smaller landfill was operated between 1975 and 1984. A Consent Order for the completion of a RI/FS of the site was signed by Allied Signal in 1991.

A RI/FS report was submitted in 1992 indicated that groundwater and the ponds adjacent to the site were impacted by the landfill. Contaminants of concern include metals, pesticides, PCBs, chlorinated solvents and PAHs and would be tributary to the Buffalo River drainage basin.

An ROD was signed on March 27, 1995 requiring: capping, waste consolidation, wetlands restoration, and groundwater collection. Remedial action began in 2004 and was completed in 2005. An operation, maintenance and monitoring plan was put in place in 2006 and

implementation is ongoing. An annual 2009 Periodic Review Report was received in May 2010 and is under review.

# Steelfields - DEC Site #V00619

The Steelfields Site is located in the City of Buffalo adjacent to the Buffalo River. The site is comprised of four distinct areas based on the historical operations that occurred there. These areas are known as: Area I-Republic Steel Area, Area II-Donner-Hanna Coke Plant, Area III-Republic Steel Warehouse, and the Area IV-Coke Storage Yard. The former above-ground facilities were demolished previously by the LTV Steel Company. Today the site is largely vacant except for the former August Feine building located just north of Area II where a newly constructed containment cell exists. In 2006, Area IV was separated from the site and entered into the Brownfield Cleanup Program as Steelfields Area IV Site#C915204. Area IV is also listed on the NYS Registry as a Class 3 hazardous waste site under Site #915017. The Steelfields site was the location of a former steel and coke-making facility. The site had significant amount of fill material (2 to 20 feet in depth) from past activities. The fill consisted of waste slag and coke, in addition to significant quantities of chemically contaminated soils from past disposal practices on the site. LTV Steel, the previous Volunteer for this site (V00133) went bankrupt in 2000. In October 2002 Steelfields Ltd. purchased the site out of bankruptcy. Steelfields Ltd. entered into the Voluntary Cleanup Program and agreed to undertake the necessary investigation and cleanup of the 218 acres. A work plan outlining the work to be performed was approved in 2002. Remedial work was completed on approximately 90 acres known as Area 1 in 2004. Remedial work was completed in all areas of the site by October 2007. Declaration of Covenants and Restrictions were filed for Area I in 2007 and for Areas II & III in 2008. A Release of Liability and Covenant Not-To-Sue was issued on 9/3/2008 by the Office of General Counsel. Long term site management is ongoing.

#### Niacet Corporation – DEC Site #V00373

The Niacet facility, formally a Union Carbide Corporation facility, is located on 19.42 acres at the intersection of 47th St and Pine Ave in the City of Niagara Falls. The facility is an active manufacturing facility first constructed in 1925 and operated as the Niacet Chemical Company. The plant originally produced acetaldehyde, paraldehyde, aldol and crotonaldehyde. The production of acetic acid was begun in 1928 and the manufacture of sodium acetate and other acetates began in 1935. Vinyl acetate production was added in 1937. In 1957 the facility name was changed to Union Carbide Corporation. The plant produced a variety of wastes including mercury/aluminum sludge, 2-ethylexoate, zincacetate, acetic acid, acetate salts and overflows from the vinyl division. In 1978 Niacet purchased the property from Union Carbide Corporation and currently manufactures specialty chemical products for food, pharmaceutical and industrial applications. A site investigation was completed in 2002 indicating the presence of mercury contaminated soil. A supplemental site investigation was completed in March 2006. A draft Remedial Action Selection Report (RAS) was submitted in November 2006. The draft RAS was not acceptable and NYSDEC requested revisions to the RAS. Resubmission of the RAS is pending resolution of the contaminated soil disposal characterization and classification issues. Disposal characterization and classification issues have been resolved with RCRA. Based on the characterization of the mercury waste, a revised RA Selection report and remedial action work plan (RAWP) are being developed and are anticipated to be completed and approved by mid-2012.

#### Spaulding Fiber – DEC Site #915050/E915050

The 46 acre Spaulding Composites Site is located at 310 Wheeler Street in the City of Tonawanda. Spaulding manufactured composite laminates and vulcanized fiber between 1911 and 1992 at this now abandoned facility. The paper used to produce vulcanized fiber, and many of the phenolic resins used in the production of the composite laminates, were also manufactured on site. Site drainage and contaminant transport was tributary to the Niagara River through the municipal storm sewer system. All RI/FS/Corrective Measure Studies have been completed for RCRA/Superfund portions of the site. The ROD for this site was issued in March 2003. Seventeen Solid Waste Management Units (SWMUs) within approximately 2.5 acres of property around the plant buildings were identified (included in four separate operable units) as requiring remediation as a part of the SSF project; the rest of the property is being addressed as part of an Environmental Remediation Project (ERP). Remediation of OU#2 was performed as an IRM to address PCB contamination of surface and subsurface soils. Operable Units 1, 3, and 4 were remediated under the State Superfund Program (~3 acres) from October 2009 thru May 2010. In February thru March 2010, remediation of OU5 and OU6 was performed as an IRM by excavating contaminated soils. In March 2011 an ROD was issued by DEC for OUs 5 and 6 requiring No Further Action with site management as the selected remedy because surface and subsurface soils after the IRM generally met the Part 375 restricted residential soil cleanup objectives. A Remedial Alternatives Report for OU7 was completed in January 2009. In March 2009 a No Action ROD was issued by DEC for OU7 because surface and subsurface soils met the Part 375 residential soil cleanup objectives. The City of Tonawanda submitted an environmental easement package in September 2011. Certificate of Completions for both the ERP and SSF project are expected to be issued in 2012, once the Environmental Easement has been filed.

#### Tonawanda Coke Corporation – DEC Site #915055

The site is located about 1/2 mile south of I-190 on both sides of River Road. The surrounding area is almost entirely industrial although a small residential cluster exists about a 1/4 mile south of the plant. This site consists of three landfills (operable units) used for general disposal of flyash cinders and coal tar sludge (site 108), bricks, rubble, sand, demolition material (site 109), and wood shavings impregnated with iron oxide and coal tar sludge (site 110), a coal storage area, and manufacturing area. The site is adjacent to the Niagara River. In 1981, DEC collected sediment and surface water samples from the Tonawanda Coke drainage basin. PAHs were detected in soil, sediment and water samples. Groundwater exceeded standards for iron, phenols, cyanide, benzene and other organics. Organic priority pollutants were detected at all three landfill areas, most of which were below 100 ppb. Impacts on an adjacent wetland were indicated by contamination with benzene, phenol, naphthalene, and benzo(a)pyrene. In 1982 and 1983, the U.S. Geological Survey (USGS) collected soil, groundwater, and surface water samples from this site. A Phase II Investigation has been completed by the responsible party. In 1992, the PRP submitted a report describing investigation completed during 1991 and 1992. Analytical results are consistent with previous investigations. The responsible party has completed a Summary Remedial Investigation utilizing existing analytical data in 1997. Analytical results from the previous investigation indicate the presence of widespread contamination on the site and the necessity of an expanded RI/FS. Additional investigative work was completed in 2005 to clear up discrepancies in the data. A report describing the additional investigation work, the results and the conclusion was submitted in April 2006 and a revised report was submitted in January 2008. Based on the findings of the investigation the site does

not pose a significant threat to public health and the environment because site security and fencing make the site inaccessible to the public. The groundwater contamination at the site is insignificant and the surface water discharge from the site to the river is managed under a New York State Pollutant Discharge Elimination System (SPDES) permit. Therefore, Institutional/Engineering Controls are the remedy for the OUs 1 and 2 of the site. OU3 along with the river sediments will be deferred for further investigation and evaluation for an appropriate remedial action. A public meeting was held on March 18, 2008. The ROD for Operable Units 1 and 2 was signed on March 31, 2008. The consent order to conduct the RI at OU3 was signed on September 17, 2009. Based on the results from the RI completed at OU3, discussions are in progress to implement interim remedial measures at OU3. The work plan submitted by the PRP to dredge the sediments at OU3 has been reviewed and approved by NYSDEC. This work is scheduled to begin in late 2012. Negotiation with the PRP to complete the easement for OU1 and OU2 is in progress. Other notable activities of late include a joint EPA/DEC Air Quality Study completed in 2008 and follow-up multi-media investigations of the facility conducted in 2009 in response to concerns raised by the community. The study results and investigations resulted in formal enforcement actions taken by DEC and EPA for SPDES water quality, air quality, and RCRA violations during 2010.

# Glossary

A

#### **Ambient**

A surrounding medium, such as water or air. Used in contrast to a specific source.

#### Aquatic

Growing in, living in, or dependent upon water.

#### **Atmospheric deposition**

Pollution from the atmosphere associated with dry deposition in the form of dust, wet deposition in the form of rain and snow, or as a result of vapor exchanges.

В

#### **Barrier** wall

A wall constructed underground in a hazardous waste site or landfill to stop the flow of contaminated groundwater.

#### Basin

The land that drains into a waterbody.

#### **Bedrock groundwater**

Water flowing through a rock layer underground, under a top layer of mixed soil and loose rock called the overburden.

#### Benzo(a)pyrene [B(a)P]

A PAH that is formed by the incomplete combustion of fossil fuels, wood, and tobacco; the incineration of garbage; and in steel production.

#### **Bioaccumulation**

The process by which chemical substances accumulate in the tissues of an organism that drinks contaminated water or eats contaminated food.

 $\mathbf{C}$ 

#### Cap

A cover over hazardous waste sites, usually made of clean soils or clay, that prevents rainwater from seeping through soil and causing the contaminants in the soil to flow into the groundwater.

#### **Capture Zone**

Area in which groundwater is flowing towards a pumping well; used as remediation technique for hazardous waste sites, to 'capture' contaminated groundwater and treat it.

#### Chlordane

A persistent toxic chemical that was used to control ants, grasshoppers, and other insects on certain crops.

#### **Collection drain**

System of pipes around a hazardous waste site or landfill that collects surface or groundwater and directs it toward a treatment plant.

#### **Combined sewer overflow (CSO)**

Water discharged into a waterbody from a sewer system that carries both sanitary sewage and stormwater runoff. During dry weather the combined sewer system=s flow is normally treated at a wastewater treatment plant, but during rain events, the plant=s capacity may be exceeded and the flow may be bypassed to discharge, untreated, directly into a waterbody.

#### **Consent decree**

A legal document, approved by a judge, which puts into effect a remedy (i.e., actions to correct an environmental problem).

#### Contaminant

A substance that is not naturally present in the environment or is present in amounts that can adversely affect the environment.

D

#### **Dredging**

Removal of sediment from the bottom of a waterbody.

#### **DDT**

Dichloro-diphynyl-trichloroethane. A persistent toxic chemical that was used as a pesticide, particularly for mosquito control. DDT is banned in U.S. and Canada. DDE and DDD are metabolites of DDT.

#### Dieldrin

A persistent toxic chemical that was used mainly as a soil insecticide.

#### Dioxins/furans

Dioxin: A family of persistent toxic chemicals known as dibenzo-p-dioxins. Dioxins can enter the environment as the by-products of industrial processes or as a result of combustion processes in incinerators and motor vehicles using leaded fuel. The compound called '2,3,7,8-TCDD' is the most toxic member of the dioxin family. Furans are a class of chemicals similar to dioxins, which are created at high temperatures, such as incineration of PCBs and other organic wastes containing chlorine.

#### **DNAPL** (Dense Non-Aqueous Phase Liquid)

An oily, sludge-like mixture of chemicals that is denser than water. DNAPL flows with gravity or along geological formations, not always in the same direction as groundwater.

#### **Downstream**

In the direction with the flow of a stream or river; down river. For Niagara River,

downstream is towards Niagara-on-the-Lake and Lake Ontario.

 $\mathbf{E}$ 

#### **Embayment**

A bay. A part of a waterbody (such as a river or lake) that makes an indentation into the adjacent land.

F

#### Force main

A pipe that carries contaminated groundwater drawn out of hazardous waste sites by pumping wells to a treatment plant.

#### **Four Parties**

The four agencies who implement the Niagara River Toxics Management Plan: U.S. Environmental Protection Agency, Environment Canada, New York State Department of Environmental Protection, and Ontario Ministry of Environment and Energy.

G

#### Groundwater

The fresh or saline waters found beneath the Earth's surface that often supply wells and springs. Contrast to "Surface water".

H

#### Habitat

Place where a particular type of plant or animal lives. An organism's habitat must provide all of the basic requirements for its life.

#### **Hazardous Waste Site**

Land disposal site for hazardous wastes.

#### **Hazardous Waste Substance**

Any substance that is a by-product of society classified under U.S. or Canadian law as potentially harmful to human health or the

environment and are subject to special handling, shipping, storage, and disposal requirements under the law.

#### **Heavy metals**

Metallic elements with high atomic weights that tend to be toxic and bioaccumulate. Examples are mercury, arsenic, lead, etc.

#### Hexachlorobenzene (HCB)

A persistent toxic chemical that was originally manufactured as a fungicide for cereal crops. It is also generated as a by-product in the manufacture of pesticides and can be formed during the combustion of substances containing chlorine.

I

#### **Infiltration**

Passing through or filtering through, as in rain water that filters through soil to join groundwater.

#### **Inorganic substance**

A chemical compound that does not contain carbon. Inorganic substances are often derived from minerals.

#### Insecticide

A chemical used to kill or control the growth of insects.

L

#### Landfill

Land disposal site for hazardous (or non-hazardous) wastes.

#### Leachate

Liquid derived from rain or snow melt that percolates through a hazardous waste site.

#### **Load or Loading**

The mass amount of a material entering a system over a given time interval.

#### M

# Medium (plural: Media)

A surrounding substance in the environment: water, air, or sediment.

#### Metabolite

A substance that is the product of biological changes to a chemical.

#### Mirex

A persistent toxic substance that was used as an insecticide and a fire retardant.

#### Multi-media

Involving multiple media, such as water and air, or air and sediment, or all three.

#### N

#### **National Priorities List (NPL)**

An EPA list of the most serious uncontrolled or abandoned U.S. hazardous waste sites identified for long-term remedial action under Superfund.

#### **Non-Point Source**

Diffuse pollution sources (i.e., without a single point of origin or not introduced into a waterbody from a specific outlet). Generally carried off the land by stormwater. Common sources can be associated with a variety of land-uses (e.g., agriculture, forestry, and urban) and activities (e.g., construction,

#### О

# Octachlorostyrene (OCS)

A persistent toxic chemical that was released as a by-product when chlorine was manufactured using certain processes that are no longer used.

#### **Organic substance**

A chemical compound that contains carbon.

#### Overburden groundwater

Water flowing through a layer of mixed soil and loose rock that lies over the rock layer called bedrock.

P

#### **PAHs**

Polycyclic or polynuclear aromatic hydrocarbons. A class of persistent toxic compounds that are formed from the combustion of organic material, such as forest fires or gasoline in cars.

#### **PCBs**

Polychlorinated biphenyls. A group of persistent toxic chemicals used in electrical and hydraulic equipment for insulating or lubricating purposes.

#### Persistent toxic chemical

Any toxic chemical that is difficult to destroy or that breaks down slowly in the environment (i.e., with a half-life in water greater than eight weeks).

#### **Pesticide**

A chemical used for preventing, destroying, or repelling any pest.

#### Point source

Any discernible confined and discrete conveyance, including, but not limited to, any pipe, ditch, channel, tunnel, conduit, well, container, landfill, leachate collection system, vessel or other floating craft from which pollutants are or may be discharged from.

# **Pollution prevention**

Any action that reduces or eliminates pollutants before they enter the environment.

#### **Potentially Responsible Party (PRP)**

Any individual or company potentially responsible for, or contributing to, the

contamination problems at U.S. hazardous waste sites.

#### **Pretreatment**

Processes used to reduce, eliminate, or alter pollutants from industrial sources before they are discharged into publicly-owned sewage treatment systems.

#### **Priority toxic chemicals**

Under the NRTMP, 18 toxic chemicals that exceeded water quality or fish tissue standards in the Niagara River or Lake Ontario.

R

#### **RCRA**

Resource Conservation and Recovery Act. A U.S. program to remediate active hazardous waste sites. Sites are remediated by potentially responsible parties whenever this can be arranged.

#### **Record of Decision (ROD)**

A public document that explains what actions will be taken to remediate a U.S. hazardous waste site.

# Remedial Investigation/Feasibility Study (RI/FS)

The RI defines the areal and vertical extent of the hazardous waste problem at a Superfund site through numerous sampling wells, an extended environmental sampling program and a full geophysical survey. Based on the RI, the FS develops and evaluates alternative solutions to the problem.

#### **Requisite Remedial Technology (RRT)**

An RRT is the equivalent of an FS (see **RI/FS** above) for a pre- Comprehensive Environmental Response, Compensation, and Liability Act of 1980 agreement.

#### Runoff

Water that flows over the land surface into a waterbody.

 $\mathbf{S}$ 

#### **Slurry wall**

Barrier made of a thin, watery mixture of fine, insoluble material (e.g., clay, cement, soil).

#### **Solid Waste Management Units (SWMUs)**

Areas within a hazardous waste site where hazardous materials are stored or managed. SWMUs are generally storage areas, treatment systems, disposal areas, spill areas, or containment cells.

# Superfund

A U.S. program to remediate inactive or abandoned hazardous waste sites in an emergency or for the long-term. Sites are remediated by potentially responsible parties whenever this can be arranged.

#### **Surface water**

All water open to the atmosphere (e.g., rivers, lakes, reservoirs, seas, etc.). Contrast to "Groundwater".

 $\mathbf{T}$ 

#### **Toxaphene**

A persistent toxic chemical that was used as an insecticide.

#### **Toxic substance**

Any substance that adversely affects the health or well-being of a living organism, e.g., causing death, disease, birth defects, behavioral abnormalities, cancer, genetic mutations, physiological/reproductive malfunctions, or physical deformities.

U

#### **Upstream**

In the direction against the flow of a stream or river; upriver. For Niagara River, upstream is towards Fort Erie and Lake Erie.

 $\mathbf{V}$ 

#### Volatile substance

A substance that evaporates readily.

 $\mathbf{W}$ 

#### Wetland

An area that is saturated with water or has a water level at or near the surface. A wetland has organic soils and plant/animal species that are adapted to a wet environment.

#### References

Conestoga-Rovers & Associates (CRA). 1998. Estimates of Pre-Remedial and Post-Remedial Action Chemical Loading via Groundwater to the Niagara River, Ref. No. 9855(1), January 1998.

Environment Canada (R.B Hill and P. Klawunn). 2010. Concentrations, Loads, and Trends of Toxic Contaminants Covering a 20-year Period (1986/87 – 2004/05).

Gradient Corp./GeoTrans Inc. 1988. Potential Contaminant Loadings to the Niagara River from U.S. Hazardous Waste Sites, February 1988.

Niagara River Declaration of Intent (DOI). 1987. Environment Canada, the United States Environmental Protection Agency - Region II, Ontario Ministry of the Environment, and the New York State Department of Environmental Conservation, February 1987.

Niagara River Secretariat. 2007. Niagara River Toxics Management Plan (NRTMP) Progress Report and Work Plan, October 2007.

Niagara River Toxics Management Plan Letter of Support. 1996. Environment Canada, the United States Environmental Protection Agency - Region II, Ontario Ministry of the Environment, and the New York State Department of Environmental Conservation,

December 1996

U.S. Environmental Protection Agency/New York State Department of Environmental Conservation (EPA/DEC). 1989. Reduction of Toxics Loadings to the Niagara River from Hazardous Waste Sites in the United States, November 1989.

U.S. EPA Great Lakes – NRTMP website, 2012. http://www.epa.gov/greatlakes/lakeont/nrtmp

NYSDEC Environmental Site Remediation Database website, 2012. http://www.dec.ny.gov/cfmx/extapps/derexternal/index.cfm?pageid=3

[This Page Intentionally Left Blank]

APPENDIX A	
PRIORITY NIAGARA RIVER HAZARDOUS WASTE SITES:	
SITE REMEDIATION STATUS SUMMARIES	



Site Name: USGS Site #: DEC Site #: Program:	Contents / Pollutants of Concern	Remedial Actions Completed	Formal Remedial Compliance and/or Enforcement Actions	Post-Remedial Action O&M Status	Total Remediation Costs to Date	Additional Comments
Occidental Chemical Corp. #41b-49 #932019 RCRA (State & Federal)	Chlororganics, cell brine sludges, phosphorus sludges	December 1998	NYS Part 373 and EPA RCRA permits issued	Bedrock & Overburden Groundwater Monitoring, Collection & Treatment	Not available at this time	Implementation of the Bedrock & Overburden Stabilization Programs will effectively eliminate future off-site loadings from the Main Plant Site.
Niagara Co. Refuse Disposal #81 #932026 Federal Superfund	Phenolic resins, plating tank sludges, brine sludge	December 1999; National Priority List (NPL) deletion in July 2004	EPA Consent Order and ROD issued	Groundwater Monitoring Program on-going	Fed: \$1,495,400 PRP: \$14,015,000	The site is still monitored by EPA/State and data supports that the remedy is effective and operating as designed.
Dupont Necco Park #14 #932047 Federal Superfund	Brine sludge, barium salts, chlorinated organic chemicals	September 2007	EPA Consent Orders and ROD issued	Groundwater Monitoring, Collection & Treatment on- going	Fed: \$2,155,000 State: \$141,000 PRP: 42,500,000	Site is in OM&M phase. Ground water pump and treat performing satisfactorily. Upgrades completed in 2009 to improve pumping efficiency at PW-10. Quarterly and annual reports submitted to USEPA and DEC.
CECOS International / #78 N/A RCRA (State & Federal)	Acetone, 2-butanone, benzene, chloroform, toluene, chlorobenzene, methylene chloride, tetrachlorethane	February 1995	EPA RCRA Hazardous and Solid Waste Amendments (HSWA) and NYS Part 373 permits issued	Groundwater Extraction & Treatment; landfill cap maintenance; site access restrictions	Not available at this time.	Corrective Measure Implementation including Aquifer pumping test program to control contaminant migration continues to operate satisfactorily.

Site Name: USGS Site #: DEC Site #: Program:	Contents / Pollutants of Concern	Remedial Actions Completed	Formal Remedial Compliance and/or Enforcement Actions	Post-Remedial Action O&M Status	Total Remediation Costs to Date	Additional Comments
OCC – Hyde Park #39 #932021 Federal/State Superfund Co-lead	Brine sludge, organic phosphates, dechlorane, chlorotoluenes, trichlorophenol (TCP), benzoyl chloride, chlorobenzenes, acid chlorides	June 2003	EPA/DEC/OCC Stipulation and Judgment Approving Settlement Agreement	Overburden Groundwater Monitoring, Collection & Treatment	Fed: \$12,100,000 PRP: \$78,000,000	It is estimated that \$2,000,000/year will be spent on the O&M of the site for approximately the next 30 years. The Site was reclassified by DEC from a Class 2 (significant threat) to a Class 4 (Site remediated and in long term OM&M) site in June 2008.
102nd Street #40, 56, 85, and 94 #932922 & #932031 Federal Superfund	Benzenes, chlorobenzenes, chlorophenols, hexa- chlorocyclohexanes, mercury	December 1998	EPA ROD completed 1990 & Administrative Order issued September 1991	Long-term leachate pump and treat system installed and optimized in March 1999.	Fed/State: \$9,900,000 PRP: \$26,000,000	Long-term leachate pump and treat system operating optimally. It is estimated that future O&M costs to be paid by the PRP will be approximately \$100,000/year.
Bell Aerospace Textron #5 #932052 RCRA (State and Federal)	Chlorinated solvents, rocket fuel, misc. chemicals	1987	NYS Part 373 and EPA RCRA permits issued	Hydraulic groundwater containment pump and treat system in place		Recent maintenance and upgrades in 2007 to the treatment system has increased operational efficiency.
OCC – Durez Corp. Packard Rd. #66 #932040 RCRA (State and Federal)	Phenolic wastes	1995	NYS Part 373 and EPA RCRA permits issued	Groundwater pump and treat program; maintenance of landfill cap; site access restrictions	Not available at this time.	EPA and DEC have determined that the existing groundwater pump and treat program is capable of serving as the final groundwater remedy for the site.

Site Name: USGS Site #: DEC Site #: Program:	Contents / Pollutants of Concern	Remedial Actions Completed	Formal Remedial Compliance and/or Enforcement Actions	Post-Remedial Action O&M Status	Total Remediation Costs to Date	Additional Comments
OCC S-Area #41A #932019A Federal/State Superfund Co-lead	CaF2 sludge, organic phosphates, chlororganics, sulfides	August 2002	EPA/NYSDEC lead responsibility under 1985 judicial settlement agreement	Operation and maintenance of S-Area landfill cap; groundwater collection and treatment.	Fed/State \$10,500,000 PRP: \$45,000,000 Future O&M estimated Fed: \$1,000,000; PRP: \$5,000,000 capital and up to \$3,000,000 /year for 30 years.	Continued optimization of the performance of groundwater pump and treat system effective.
Stauffer Chemical #255 #932053 NYSDEC Superfund	Carbon tetrachloride, various metallic chlorides, methylene chloride, tetrachloroethylene	December 1995	NYSDEC Consent Order	Bedrock groundwater pump and treat system; soil vapor extraction and dewatering system.	State: \$180,000 PRP: \$5,100,000 State O&M: \$10,000 PRP: \$1,300,000/year for 30 years.	Groundwater treatment system has been modified to include granular activated carbon prior to discharge to the NYPA Forebay.
Solvent Chemical #251 #932096 NYSDEC Superfund	Chlorobenzenes, zinc	May 2001	ROD issued December 1994; U.S. District Court Judgment issued October 1997.	Bedrock groundwater pump and treat system.	State: \$1,170,000 PRP: \$7,374,000 PRP O&M: \$4,600,000	Continued operation and maintenance of bedrock groundwater pump and treat system.

Site Name: USGS Site #: DEC Site #: Program:	Contents / Pollutants of Concern	Remedial Actions Completed	Formal Remedial Compliance and/or Enforcement Actions	Post-Remedial Action O&M Status	Total Remediation Costs to Date	Additional Comments
Vanadium Corp. #1 #932001, 932001B, 932001C DEC Superfund	Chromium, VOCs, phenol, caustic waste	Projected completion October 2012	ROD issued March 2006: OU#1 - No Further Action OU#2 - No Further Action OU#3 - Consolidation and capping	collection and treat system, approved OM&M \$12,000,000		Final Remedial Design for OU#3 was submitted in 2008. The Remedial Action is expected to star 2011 pending execution of a Consent Decree. Sites 932001B, & 932001C are expected to be reclassif Class 4 in 2012.
Olin Corporation #58, 59 #932051 State and Federal RCRA	Mercury brine sludges, chlororganics, fly ash	October 1997	DEC Consent Order	Groundwater pump and treat.	Not available at this time.	Remedial system close to meeting optimum effectiveness; recent performance reports indicate system improvements.
Dupont – Buffalo Ave. #15-19 #932013 NYSDEC Superfund	Carbon tetrachloride, chloroform, dichloroethylene, methylene chloride, trichloroethylene, tetrachloroethylene, vinyl chloride, PCBs, barium, and other organic and inorganic compounds	January 1992	DEC Consent Order ROD issued January 1990	Groundwater remediation system (pump and treat)	State: \$75,000 PRP: \$ 74,000,000 (includes Gill Creek cleanup) Projected future O&M by PRP: \$1,100,000 / year.	Periodic post monitoring reports indicate effective groundwater pump and treat system. Blast fractured bedrock trenches installed in SW plant area have greatly increased hydraulic containment and pump rates. GWRS system upgrades replaced steam stripper and added therm-ox unit to treat off-gasses to handle additional flow from trenches. Through September 2009, the recovery system and the Olin deep well have removed approximately 153,200 pounds of organic compounds from the groundwater.

Site Name: USGS Site #: DEC Site #: Program:	Contents / Pollutants of Concern	Remedial Actions Completed	Formal Remedial Compliance and/or Enforcement Actions	Post-Remedial Action O&M Status	Total Remediation Costs to Date	Additional Comments
Buffalo Color Corp. Plant Site Areas A, B, C, and E #120, 122 #C915230, C915231, C915232 State and Federal RCRA State Brownfield Program	cyanide, methanol, nickel, chromium, arsenic, lead, mercury, VOCs, SVOCs	IRM pump and treat system installed 12/2007. Site preparation and demolition/re moval of decommission ed plant facilities and process equipment was completed in 2011.	NYS Part 373 and EPA RCRA permits issued; DEC Consent Orders issued 3/12/2005 and 6/30/2006.	Groundwater pump and treat system operational 12/2007.	Not available at this time.	Draft Remedial Investigation/Feasibility Study completed in March 2008. As a result of the RI/FS, a Brownfield Cleanup Plan application was submitted and was approved by the DEC in April 2009. The Remedial Work Plan was approved in May 2009. Design investigation activities and development of a detailed remediation plan for Areas A and B continued into 2011. Remediation construction activities are to be completed in 2012. The final remedial plan involves the installation of a vertical hydraulic barrier (VHB) wall to compliment the groundwater control system. The final remedial plan for Areas C and E involved removal of source material and placement of oxidizing materials to treat residual VOC/SVOC groundwater contamination. The contaminant source area soil removal was completed in 2010 (Area C) and 2011 (Area E). The remediation will also include the placement of a site- wide integrated cover system.

Site Name: USGS Site #: DEC Site #: Program:	Contents / Pollutants of Concern	Remedial Actions Completed	Formal Remedial Compliance and/or Enforcement Actions	Post-Remedial Action O&M Status	Total Remediation Costs to Date	Additional Comments
	Iron oxide sludges containing organics	September 1998		sediment		Groundwater pump and treat system is operating satisfactorily.

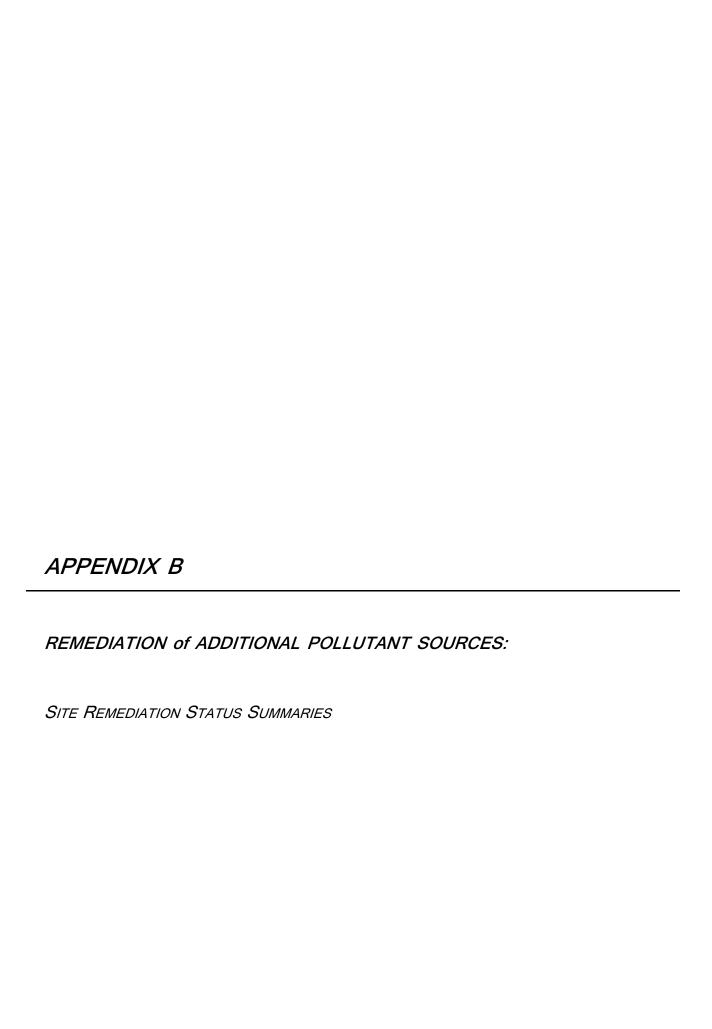
Site Name: USGS Site #: DEC Site #: Program:	Contents / Pollutants of Concern	Remedial Actions Completed	Formal Remedial Compliance and/or Enforcement Actions	Post-Remedial Action O&M Status	Total Remediation Costs to Date	Additional Comments
Bethlehem Steel Corp. #118 #915009, C915197, C915198, C915199, C915205, C915216, C915217, & C915218 State and Federal RCRA State Brownfield Program	Tar decanter sludge, ammonia still lime, sludge, pickling liquor, metals, VOCs, SVOCs/PAHs	C915197 Projected October 2008 C915205 - completed 2006	NYSDEC Consent Order C915197 -Brownfield Clean-up Agreement (BCA) C915198 -BCA C915199 -BCA C915205 - BCA C915216 - Denied entry into BCP C915217 - BCA C915218 - Eligibility Pending	Proposed Groundwater collection and treatment for brownfields redevelopment.  C915205 - Protective cover, passive groundwater treatment, Easement	Not available at this time.	915009 - RCRA regulated portion of property. Order implementing the remedy was issued 5/10/2010. Slurry wall (Phase I) remedial design approved 2010, trenching began in 2011. Capping design (Phase II) under final review, implementation expected to start in 2012. C915197 - Tecumseh Phase I Business Park -IRM completed 2009, RI/AAR (NFA) expected in 2010. PDD out to public comment12/11. DD being prepared 10/11. Applicant has written a letter regarding COC issuance without completing the cover. DEC has not yet responded.1/11. DD being prepared.9/10.RI/AAR due 6/10.Vol to seek COC in 2010. C915198 - Tecumseh Phase II Business Park - RI/AAR WP submitted 2009, RD field in 2010, RA implementation in 2011. C915199 - Tecumseh Phase III Business Park. Supplemental RI required5/11. RI/AAR rejectedrevisions being made12/10. RI/AAR due 10/10.9/10. RI/AAR report due summer 2010.5/10.Fieldwork continues.12/09. Site change - C915217 removed from the site, RI/AAR WP submitted, RI to be completed in 2010. C915205 - Tecumseh Redevelopment, IncSteel winds - Completed C915216 - Steel Winds IA - Denied entry into BCP. C915217 - Steel Winds II - Submitted RI/AAR WP but never implemented Site included in C915199. C915218 - Tecumseh Phase IA Business Park - RI on-going10/11. SI/AAR due 5/11. WP approved 6/10.

Site Name: USGS Site #: DEC Site #: Program:	Contents / Pollutants of Concern	Remedial Actions Completed	Formal Remedial Compliance and/or Enforcement Actions	Post-Remedial Action O&M Status	Total Remediation Costs to Date	Additional Comments
River Road (INS Equipment) # 136 #915031 DEC Superfund	Foundry sand, cutting oils, industrial sludges, PCBs, PAHs, metals	January 2000	DEC Consent Order. ROD issued March 1994	OM&M activities underway.	State: \$546,000 PRP: \$15,000,000	Remedial action completed in January 2000 for the Cherry Farm and River Rd sites. OM&M activities underway. Periodic reports submitted to the DEC.
Niagara Mohawk – Cherry Farm # NA #915063 DEC Superfund	Foundry sand, cutting oils, industrial sludges, PCBs, PAHs, metals	See Site 915031 above.	ROD issued Feb 1991 Amended ROD Oct 1993	OM&M activities underway.	See Site 915031 above.	See Site 915031 above.
Frontier Chemical - Pendleton # 67 #932043 DEC Superfund	Solvents, oils, acids, dyes, paint wastes, heavy metal sludges, metal salt sludges, pickling liquors	March 1997	DEC ROD issued March 1992; NYSDEC Consent Order	Landfill cap and leachate collection and treatment	State: \$1,430,000 PRP: \$14,120,000 Future O&M costs State: PRP: \$50,000 annually	Long-term O&M includes landfill cap maintenance and pump and treat of leachate from the site.
Frontier Chemical, Royal Avenue # #932110 EPA and DEC Superfund	Monochlorotoluene, methylene chloride, chloroform, dichlorobenzene, tetrachloroethylene and other organic contaminants	Projected completion date to be determined.	DEC ROD - OU#1 issued March 2006; OU#2 issued March 2011	Remediation on- going	Fed: \$3,690,000 State: \$400,000 PRP: \$3,600,000	A DEC RI/FS Order for OU#2 with PRP group was signed in 2008. Investigative work was completed in 2009 and a final report was submitted in 2010. DEC is currently negotiating a RD/RA order with the PRP group on the implementation of OU #1 and #2 remedies in 2012.

Site Name: USGS Site #: DEC Site #: Program:	Contents / Pollutants of Concern	Remedial Actions Completed	Formal Remedial Compliance and/or Enforcement Actions	Post-Remedial Action O&M Status	Total Remediation Costs to Date	Additional Comments
Occidental Chemical – Durez Division, North Tonawanda # 24-37 #932018 DEC Superfund	Phenol tars containing chlorobenzenes and chlorophenols	Plant site:1990 City sewer cleaning:1992 Inlet/Cove: 1992 &2000	DEC ROD OU#1/2 -Feb 1989; ROD OU#3 - March 1992.	Plant site includes cover system and groundwater control/treatment. Inlet and cove & north lobe removal and containment work is being monitored.	State: \$510,00 PRP: \$39,000,000	In May 2000, additional contaminated sediment from the bottom of the cove were removed. The most recent report (~2006), indicates elevated concentrations of dioxins and furans. A work plan for source investigation and additional sediment removal as needed has been approved. In 2009 and 2010, reports were submitted detailing investigations of the Pettit Creek Flume and the cove. A draft work plan was also submitted for a Fish and Wildlife Impact Analysis of the cove. The DEC provided comments in Sept. 2010. Site Management is ongoing at the Plant Site and Inlet Cove. This consists of GW collection, treatment and GWQ monitoring at the Plant Site and GWQ monitoring and NAPL removal at the Inlet. ChemOx injections were completed at the Inlet in April and October 2011 in an attempt to abate elevated organics in monitoring wells 20I and 22I.

Site Name: USGS Site #: DEC Site #: Program:	Contents / Pollutants of Concern	Remedial Actions Completed	Formal Remedial Compliance and/or Enforcement Actions	Post-Remedial Action O&M Status	Total Remediation Costs to Date	Additional Comments
Gratwick Riverside Park # 68 #932060 DEC Superfund	Phenolic resins, PCBs	December 2005	DEC ROD- Feb. 1991; Amended ROD - Jan. 1999	Landfill cap and leachate collection and treatment	PRP:	The Site was reclassified by DEC from a Class 2 (significant threat) to a Class 4 (Site remediated and in long term OM&M) site in June 2008.
Mobil Oil # 141 #915040 & C915201 DEC Brownfield	gravity oil/water	OU-2 partially completed in 2007, additional work is	DEC Consent Order issued in 1985. NYS Brownfield Cleanup Agreement executed April 3, 2006	Remediation on- going	Not available at this time.	Site segregated into (5) operable units. Remediation of OU- 1 completed in 2007 to commercial standards via excavation of contaminated fill with no required monitoring. Removal of Pipelines in OU-2 completed in 2007 with further Investigation of OU-2 on going. OU-3, OU-4, andOU-5: Work scheduled for future years

Site Name: USGS Site #: DEC Site #: Program:	Contents / Pollutants of Concern	Remedial Actions Completed	Formal Remedial Compliance and/or Enforcement Actions	Post-Remedial Action O&M Status	Total Remediation Costs to Date	Additional Comments
Iroquois Gas – Westwood Pharmaceutical # NA # 915141A & B DEC Superfund	PAHs (Polynuclear Aromatic Hydrocarbons) BTEX (Benzene, Toluene, Ethyl benzene, Xylene), lead, and cyanide	Main plant site in 1997 and Scajaquada Creek sediments in March 1999. 915141A: 1997 915141B: 2001	DEC ROD issued March 1994 for both sites.	915141A: hydraulic control; groundwater pump and treat 915141B: DNAPL extraction	State: \$ 250,000 PRP: \$ 7,000,000	915141A: hydraulic control, and groundwater pump and treat are effective.  915141B: DNAPL from under the creek continues to be collected
Booth Oil # NA #932100 DEC Superfund	Waste oils, PCBs, VOCs, semi-VOCs, and PAHs	November 2004	DEC ROD issued March 1992 and March 1993, ROD amendments in August 2002	Haz waste removed, residual PAH contamination. OM&M plan for site cover maintenance. Deed restrictions in place	State: \$1,318,900 PRP: \$6,000,000	Remedial action completed Nov 1994. Additional remedial work to address gasoline vapor impacts to adjacent home continued through 2005. Previously unknown USTs removed with soil disposal and vapor extraction. Monitoring wells installed to monitor groundwater for gasoline impacts. Deed restrictions filed for site. The site was reclassified from a Class 2 to a Class 4 on November 27, 2007.





Site Name: USGS Site #: NYSDEC Site #: Program:	Contents /Pollutants of Concern	Remedial Actions Completed	Formal Remedial Compliance and/or Enforcement Actions	Post-Remedial Action O&M Status	Total Remediation Costs to Date	Additional Comments
Citizen's Gasworks Fourth Street Site NA 915167 NYS Superfund	benzene, toluene, xylenes, phenolic compounds, PAHs	Completed in 2006	State Superfund Program	Environmental Easement	State: \$10,000,000	Remedial Action included excavation and off-site disposal of all contaminated media above clean-up goals.
Former Buffalo Service Center NA C915194 NYS Brownfield Clean-up Progra	benzene, toluene, ethylbenzene, xylenes, polycyclic aromatic hydrocarbons, total cyanides	Completed in 2006	Brownfield Clean- up Agreement	Groundwater monitoring and Environmental Easement	PRP: \$16,500,000	Remedial Action included excavation and off-site disposal of all contaminated media above clean-up goals.
Alltift Landfill NA 915054 NYS Superfund	miscellaneous organic chemicals, chrome sludge, copper sulfate, nitrobenzene, monochlorobenzene, naphthalene, automobile shredder wastes, demolition debris, fly-ash and sand wastes, metals, pesticides, PCBs, VOCs, PAHs	Completed in 2005	SSF Consent Order	Groundwater monitoring and Environmental Easement	PRP: \$14,000,000	Remedial Action included consolidation and capping of waste and restoration of adjacent wetlands areas.

Site Name: USGS Site #: NYSDEC Site #: Program:	Contents /Pollutants of Concern	•	Formal Remedial Compliance and/or Enforcement Actions	Post-Remedial Action O&M Status	Total Remediation Costs to Date	Additional Comments
Steelfields Site NA V00619/C915204 NYS Voluntary Clean-up Program	waste slag and coke, significant quantities of chemically contaminated fill soils, VOCs, SVOCs, metals	Completed in 2007	Voluntary Clean- up Agreement	Groundwater monitoring and Declaration of Covenants and Restrictions	PRP: \$16,500,000	On-site Landfill and groundwater containment system of non-hazardous waste, Groundwater monitoring, Remedial Action included excavation and off-site disposal of all contaminated media above clean-up goals.
Niacet Corporation NA V00373 NYS Voluntary Clean-up Program	mercury/ acetaldehyde, sodium acetate, paraldehyde, aldol, crotonaldehyde, aluminum sludge, 2-ethylexoate, zincacetate, acetic acid, acetate salts	Not completed.	Voluntary Clean- up Agreement	Remedial Design Underway	Not available at this time.	Project design activities and final RDWP submittals are on-going and are expected to be complete by mid- 2012.

Site Name: USGS Site #: NYSDEC Site #: Program:	Contents /Pollutants of Concern	Remedial Actions Completed	Formal Remedial Compliance and/or Enforcement Actions	Post-Remedial Action O&M Status	Total Remediation Costs to Date	Additional Comments
Spaulding Fiber NA 915050/E915050 NYS Superfund/Environmental Restoration program	PCBs, Metals, phenolic compounds	OUs 1, 3 and 4: excavated approximately 30,000 tons of non-hazardous materials and5,300 tons of hazardous materials; OU 2: excavated 1,600 tons of non- hazardous materials and approximately 440 tons of hazardous materials	State Superfund Program State Assistance Contract	Remedial Actions completed in 2010 – 2011.	State: \$6,000,000	Demolition of plant structures ongoing through efforts by City of Tonawanda and Erie County. A No further Action - Record of Decision for the ERP project (OU7) was issued in March 2009. Remediation of the Superfund areas (OU1, OU2, OU3, & OU4) were completed in 2010. In March 2011 a Record of Decision was issued by NYSDEC for OUs 5 and 6. No Further Action was the selected remedy because surface and subsurface soils after the IRM met the Part 375 residential soil cleanup objectives. The City of Tonawanda submitted the environmental easement package in September 2011.

Site Name: USGS Site #: NYSDEC Site #: Program:	Contents /Pollutants of Concern	Remedial Actions Completed	Formal Remedial Compliance and/or Enforcement Actions		Total Remediation Costs to Date	Additional Comments
Tonawanda Coke Corp. N/A/ #915055 NYSDEC/EPA CWA, Superfund, RCRA, CAA	PAHs, iron, phenols, cyanide, benzene, naphthalene, benzo(a)pyrene	OU#1 and #2 completed 2008.	ROD for OU#1 and #2 signed 3/31/08. Consent order to conduct the RI at OU#3 signed 9/17/09. Formal enforcement actions taken by NYSDEC and EPA for SPDES water quality, air quality, and RCRA violations during 2010.	The groundwater contamination at the site is insignificant and the surface water discharge from the site to the river is managed under an SPDES permit. Institutional/Enginee ring Controls are ongoing at OU#1 and #2 of the site.	N/A	Notable activities of late include a joint EPA/NYSDEC Air Quality Study completed in 2008 and follow-up multi-media investigations of the facility conducted in 2009 in response to concerns raised by the community. The study results and investigations resulted in formal enforcement actions taken by NYSDEC and EPA for SPDES water quality, air quality, and RCRA violations during 2010. The work plan submitted by the PRP to dredge the sediments at OU3 has been reviewed and approved by NYSDEC. The proposed schedule for the implementation of this work is in 2012.