

Report on the Estuary

Investing for Results

ur 2010 Report on the Estuary is a five-year assessment of our progress to improve the overall health of the lower Columbia River. It gives us the opportunity to take a broad look at the state of the river so we can focus future investments where they can be most effective.

We track five measures: pollutant levels, land cover trends, citizen engagement, habitat restoration and endangered species. The Estuary Partnership is involved with all these efforts, sometimes supporting existing entities and sometimes leading implementation.

We have made progress since 2005.

Regional partners have restored 16,235 acres of habitat, achieving the Estuary Partnership 1999 Management Plan goal of restoring 16,000 acres by 2010. We completed three years of toxics monitoring. Estuary Partnership applied learning programs reached 84,545 students and adults. The States have invested in toxics reduction within their waters; and with NOAA they have completed recovery plans

for threatened and endangered salmonids. EPA, USGS and NOAA completed several one-time studies that improve our understanding of contaminants. EPA designated the Columbia Basin a Great Water Body. In February, Congressman Blumenauer and Senator Merkley introduced the Columbia River Restoration Act of 2010 to formally raise the stature of the Columbia to that of the Chesapeake Bay and other great water bodies.

There have been challenges.

Investment in the Columbia lags far behind other major water bodies and the river remains degraded. The 16,000 acres of restored habitat returns less than half the acres lost since 1880 and on-going habitat loss is not being measured. Only one site along the lower 146 miles is monitored regularly for contaminants. Land use changes and their impact are not tracked. As existing problems are addressed, we aren't sure what new ones we may be creating.

The road ahead is clearer.


We must institute and sustain a monitoring program that measures

what is in the system, contaminant sources, and impacts on wildlife and human health to direct actions to reduce contamination. Investment in habitat restoration needs to include all aspects of projects and link to toxics reduction.

We need to acknowledge that results come slowly; earth systems measure time in thousands of years, not a human lifetime and certainly not two or four year cycles. Results may come from one or two large actions; more likely it will be the accumulation of many actions. The degradation did not occur in one or two places from one or two actions. We need to talk about the impacts of not taking action. We need to remember that the decisions we make today are better than those we made five years ago and we hope not as good as the ones we will make in 2015.

The region has made progress and has shown unprecedented ability to work together, learn more and adapt to changing conditions and needs. The problems we are addressing, we created. They are solvable.

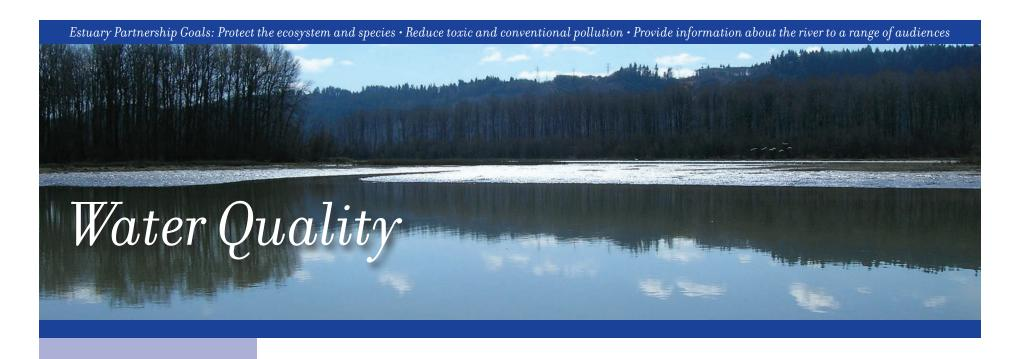
What's Inside:



		dust is		
		1	37	
Wate	er Quality	/		
Pollu	tant Level	Trends		2

Water Quality
Pollutant Level Trends 2
Land Use
Land Cover Trends 6
Stewardship
Education Program Trends 8
Citizen Volunteering Trends 9
Reference Lower Columbia River Map 10
Habitat Restoration Trends 12
Endangered Species
Recovery Trends 16
Status Report
From the Executive Director 20
Lower
Columbia Columbia





grac C

Are pollutant levels in the lower Columbia River increasing or decreasing?

The Challenges for 2015

Investments in toxics monitoring have decreased even while we have learned more about the impacts of toxics on salmon survival and human health. It's time to change. We need to:

- Invest as a region for the long-term;
- Carry out long-term, multiple-site monitoring of contaminants, their sources, pathways of exposure for organisms, and the effects of combined toxics;
- Keep toxics from entering the water: host drug and pesticide take-back programs and invest in clean marina programs;
- Clean up 'hot spots' that are impairing ecosystem and species health and economic viability; and
- Integrate toxics information into habitat restoration prioritization to prevent exposure to contaminants.

Legacy contaminants, including DDT and PCBs, persist in the environment. New contaminants including PBDEs are emerging. Additional monitoring is needed to identify contaminant sources and changes over time. Lack of investment is delaying contaminant reduction and cleanup.

2005 - 2010 Activities

The Estuary Partnership's Water Quality Monitoring and Salmon Sampling 2004—2007

he project investigated the presence, distribution and concentrations of contaminants in water, sediment, and juvenile salmon at six sites. Fish were analyzed for lipid (fat) content and contaminant concentrations, genetic origin, otoliths (ear bones) for age and growth rate, length and weight. The level of vitellogenin, a protein associated with egg production in reproductive female fish, was measured to test for the effect of hormone-mimicking compounds on juvenile fish. Stomach contents of fish were analyzed to determine the type of prey being eaten and the associated contaminant levels.

The project was funded by the Northwest Power and Conservation Council (NWPCC) and Bonneville Power Administration (BPA); principal partners were U.S. Geological Survey (USGS) and NOAA Fisheries. PAHs, PCBs, and PBDEs were found throughout the lower Columbia River in water, sediment, and juvenile Chinook salmon. These contaminants move from river water and sediment into salmon prey and are absorbed into salmon tissue. PCBs in salmon tissue and PAHs in salmon prey exceeded estimated thresholds for delayed mortality, increased disease susceptibility, and reduced growth.

Exposure to flame retardants (PBDEs) is on the rise in the Pacific Northwest. Chinook salmon near Portland have PBDE levels in the top 10% of reported values for fish in the region. The two most commercially used PBDE congeners were found in the water column, sediment, and salmon and are frequently detected in people, fish, and other organisms. Juvenile salmon from upriver stocks (such as Snake River and upper Columbia stocks) are absorbing toxic contaminants during their time rearing and migrating in the lower Columbia River. PBDEs are doubling in fish every 1.6 years.

DDT and PCBs are still detected

in juvenile Chinook salmon. These banned contaminants continue to accumulate through the food chain. Their detection today demonstrates that they breakdown slowly and remain in the environment a very long time.

Impacts Polychlorinated biphenyls (PCBs)

are persistent, nonflammable chemicals widely used to insulate and cool electrical equipment, and in other products for water proofing and as a preservative. Their manufacture was banned in the United States in 1979 but use in closed electrical equipment is still permitted. PCBs are known to cause cancer.

Polyaromatic hydrocarbons (PAHs)

are persistent contaminants found in petroleum products and are created during incomplete combustion of carbon-based materials. Some PAHs have acute toxic effects, others accumulate in lipids, such as the fats of invertebrates. Many PAHs are known or suspected carcinogens.



Polybrominated diphenyl ethers

(PDBEs) are a group of chemicals used as flame retardants in plastics and foam products. PBDEs are used in insulation and foam for furniture, mattresses, automobile seats, plastics for computer housings and appliance casings. Although the manufacture and import of PBDEs were phased out in 2004, they continue to be found in humans and the environment. PBDEs bioaccumulate in fish, marine mammals and birds, and affect reproductive and neurological development. Studies in animals show PBDEs can affect the developing brain, altering behavior and learning after birth and into adulthood. Levels of PBDEs are rising in the environment and people worldwide, but are highest in North America. Children are at the most risk from these chemicals.

Organochlorine pesticides,

like PCBs, are called "legacy contaminants" because they persist in the environment. These also include DDT, designed to kill insect pests and widely used for decades. They accumulate in the food chain, reducing reproductive success for birds and increased risks of cancer for humans. DDT was banned in the United States in 1972. Other banned pesticides include aldrin, dieldrin, and chlordane, which also persist in the environment and organisms.

Dietary exposure to PAHs, PCBs, and PBDEs render salmon more susceptible to mortality caused by diseases. Multiple stressors (contaminants and pathogens) can interact to limit the productivity of wild salmon populations. Populationscale models indicate that chemical exposure may be a major source of delayed, disease-induced mortality among outmigrant salmon in the Columbia River Basin, with rates ranging from 1.5-9% depending on residence time in the estuary. The health and success of Chinook salmon in the lower Columbia River and upriver stocks are threatened by a range of contaminants, including PAHs, PCBs, PBDEs, DDT, current use pesticides, copper, mercury, and hormone disruptors. Some of these

contaminants cause direct lethal effects, others have indirect sublethal effects—they alter salmonid growth, reproduction, and development and increase their mortality by predators, starvation, and disease.

The full report, Lower Columbia River and Estuary Ecosystem Monitoring: Water Quality and Salmon Sampling Report, 2007 is available at www.lcrep.org.

Estuary Partnership Ecosystem Monitoring Project

With funding from BPA, the Estuary
Partnership is partnering with NOAA
Fisheries, Pacific Northwest National
Laboratory (PNNL) and USGS to
collect juvenile salmon; salmon prey
and food web; and salmon habitat data
at four to six sites annually. The focus
of this project is to assess the lower
Columbia River estuary ecosystem
condition and trends, focusing on
those habitats important for juvenile
salmon. When funds are identified

NOAA Fisheries will analyze fish tissue, blood, and stomach content collected from this project, as well as sampling at Mirror Lake for the contaminants PAHs, PCBs, DDTs, PBDEs, and estrogenic compounds.

Columbia River Toxics Reduction Working Group

The EPA is leading a Columbia Basin effort with federal, tribal, state, and local governments, business interests, farmers, non-profit partners and others to develop a toxics monitoring and reduction plan for the Basin. Their work integrates work of the Estuary Partnership in the lower river. In 2009, EPA published the Columbia River Basin: State of the River Report for Toxics, that summarized the current knowledge about four major contaminants in the Columbia River Basin. These contaminants (mercury, DDT, PCBs, PBDEs) are found throughout the basin at levels that negatively affect fish, wildlife,

and people. Mercury comes from atmospheric deposition and activities inside the basin. Unacceptably high levels of mercury in fish have resulted in fish consumption advisories throughout the basin. Similarly, the concentrations of banned DDT and PCBs exceed levels of concern resulting in fish consumption advisories being issued by every state in the basin.

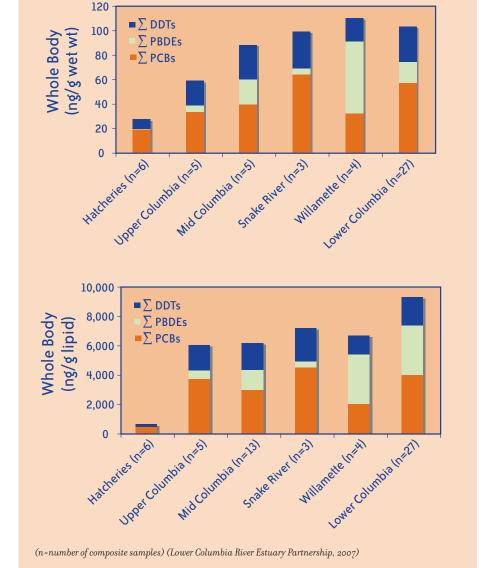
Fish Consumption Standard

The Confederated Tribes of the Umatilla Indian Reservation, the Oregon Department of Environmental Quality (ODEQ), and EPA are developing a fish consumption standard more protective of human health. Native Americans consume 9–12 times more fish than other populations. Based on studies of fish consuming populations in Oregon and Washington, EPA is proposing a consumption rate of 175 grams per day, equivalent to approximately twenty-three eight-ounce fish meals per month. The standard, up from the current 17.5 grams per day, will be the highest in the nation. The new standard may help limit the amount of contaminants that can enter Oregon's waters and the levels of toxics accumulating in the aquatic organisms.

Columbia River Contaminants and Habitat Characterization

The USGS is researching emergent contaminants in the environment and food web of the lower Columbia River through a study called ConHab (Columbia River Contaminants and Habitat Characterization). This work investigates the concentrations of PBDEs, PCBs, organochlorine pesticides (e.g., DDTs), pharmaceuticals, estrogenic compounds, wastewater compounds, and others in water, sediment, invertebrates, resident fish, and piscivorous (fish eating) birds. The transport of fine sediments and contaminants will be investigated with the goal of predicting contaminant concentrations across the system.





US Army Corps of Engineers

In 2005, the US Army Corps of Engineers (Army Corps) initiated its study of Corbicula fluminea, the freshwater Asian clam introduced into the lower Columbia River. Clams were collected from 37 sampling sites along the Columbia River between Skamokawa, Washington and Bonneville Dam. Clam tissue was analyzed for PAHs, PCBs, PBDEs, chlorinated pesticides, bioaccumulative trace metals, organotin, and lipids (body fat). Corbicula were fairly widespread and found at nearly all sampling sites and all had detectable levels of bioaccumulative contaminant(s).

Corbicula are a possible food source for sturgeon and other bottom feeding fish, aquatic and terrestrial mammals (otter, mink and raccoons), piscivorous birds, and humans. Toxins are bioaccumulating in clams and may further accumulate in the food chain, affecting fish, mammals, and birds, and pose human consumption concerns.

State of Oregon Actions

In 2007, ODEQ established a water quality toxics monitoring program, beginning in the Willamette River Basin. Results show that mercury

concentrations in fish tissue significantly increased from 2002 to 2008 and is found at concentrations that exceed levels established by EPA for subsistence fishers and often exceed threshold values used for fish consumption advisories. ODEQ's toxics reduction efforts are directed at both point and non-point pollution sources. Many reduction efforts are collaborative partnerships with other agencies and organizations. Toxic reduction activities include:

- · Developing or implementing water quality improvement plans (known as Total Maximum Daily Loads, or "TMDLs") for toxics in a number of Columbia River tributaries. These include plans for the Willamette River, Columbia Slough, Johnson Creek, Pudding River, and Yamhill River. The plans address mercury, legacy pesticides (such as DDT and other organochlorine pesticides), current-use pesticide, PCBs, and arsenic. The goal of the TMDL plans is to identify and control contaminant sources to meet water quality standards.
- Implementing new legislation on persistent pollutants (PBTs), developing a priority list of

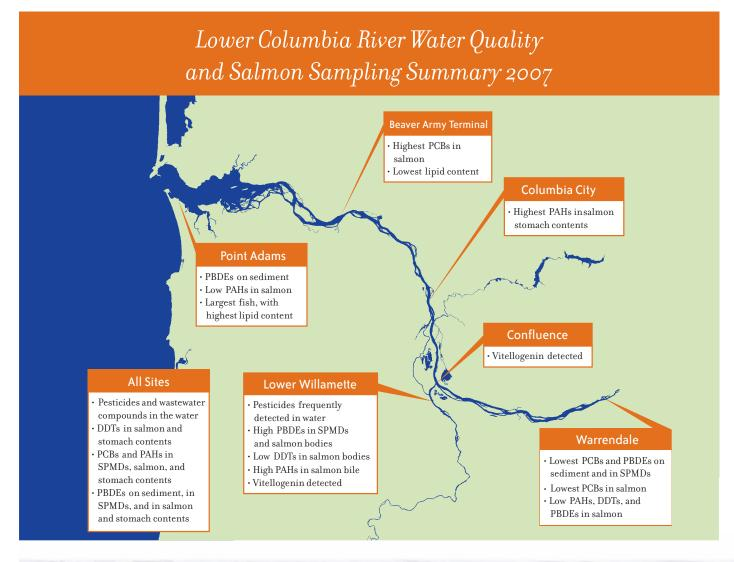
- persistent bioaccumulative toxic pollutants (PBTs) and source reduction and control methods.
- · Implementing Pesticide Stewardship Partnerships in agricultural watersheds.
- Hosting hazardous waste collection events and facilities for households, small businesses and agricultural operations. The events remove a source of toxic pollution that, if improperly managed, could contaminate water. Since 2006, ODEQ has hosted five collection events that have collected over 92,000 pounds of pesticides.
- Working with EPA to clean up contaminated sediments the Lower Willamette River in Portland.
- · Cleaning up abandoned mercury mines in the Willamette Basin.
- · Developing and enforcing wastewater and stormwater discharge permits.
- Reducing the discharge of air toxics that could eventually end up in the Columbia River or its tributaries.
- Working with EPA to lead a toxics monitoring effort in the Middle Columbia in 2008 and 2009.

$State\ of\ Washington\ Actions$

Washington became the first state in the nation to begin phasing out use and sale of PBDEs in common household items and in April 2010 the first state in the nation to phase out the use of copper in auto brake pads, banning brake pads containing more than 5% copper by 2021. When drivers use their brakes, friction releases copper shaving that fall on the road. When it rains, stormwater runoff carries the copper shaving to rivers where they pose a hazard to salmon and other marine life.

In addition, the Department of Ecology (WA Ecology) is also working on a number of toxics reduction efforts in the Columbia Basin including:

- Developing water quality improvement plans (TMDLs) for toxics in a number of Columbia River tributaries. These include plans for the Yakima, Spokane, Okanogan, Walla Walla and Palouse Rivers, and Lake Chelan. The plans address legacy pesticides (such as DDT and other organochlorine pesticides), PCBs, and arsenic.
- Cleaning up contaminated sediments in the Columbia River and contaminated land in the Columbia River basin.
- Developing and enforcing wastewater and stormwater discharge permits.
- Reducing the toxics emitted to the air that eventually find their way to the Columbia River.
- Reducing the amount of hazardous waste produced in the Columbia River basin and improving the storage and disposal of hazardous waste.
- Hosting pesticide programs to collect unused product.
- Cleaning up the Hanford nuclear reservation, the largest superfund site in the world.
- Cleaning up Lake Roosevelt.





The 1989—1995 Bi-State Water Quality Program remains the only ecosystem focused work that established baseline water quality data.

Only one of the 500 sites monitored by the Bi-State program has been regularly monitored since the program ended in 1995.

Are water temperatures in the lower Columbia River increasing or decreasing and do they support native aquatic species?

Water temperatures continue to increase in the lower Columbia River threatening native species.

Temperature is important to aquatic organisms, including endangered salmonids which are adapted to migrate, spawn, and rear in cold-water streams. High water temperatures are correlated with decreased availability of dissolved oxygen and increased susceptibility to disease. Increased temperatures can also affect the metabolic processes of both salmon and their predators and constrain salmonid access to shallow water habitats.

The average daily maximum temperature over a seven-day period must be 68° F to maintain salmon and steelhead migration. Lower Columbia River water temperatures regularly exceed this standard during low flow periods in the summer.

Temperatures in the Columbia River and tributaries are rising for many reasons.
Reservoirs behind the dams absorb heat during the summer raising temperatures, and the loss of riparian vegetation decreases shade. Stormwater inputs and the effects of climate change also affect water temperature.

Do current dissolved oxygen levels in the lower Columbia River support native aquatic species?

Generally yes, but summer temperatures and shallow backwater habitats cause dissolved oxygen levels to periodically drop below state standards.

Between 1995 and 2002, dissolved oxygen levels in some reaches of the lower Columbia River fell below the States' minimum standard of eight milligrams per liter. Today, the lower Columbia River is no longer officially listed as impaired for dissolved oxygen levels, but it is likely during the summer and in reaches, including shallow back-water habitats, levels are lower than optimal for salmon.

Aquatic plants, invertebrates, and fish all require oxygen; dissolved oxygen is a measure of the amount of oxygen contained in water. When levels fall below five milligrams per liter aquatic life feels stress, especially cold-water species such as



 ${\sf USGS} \ {\sf and} \ {\sf NOAA} \ {\sf water} \ {\sf quality} \ {\sf monitoring}$

salmon. Dissolved oxygen levels that drop below 1-2 milligrams often result in fish kills. Levels can vary greatly with water temperature and biological activity. Continuous monitoring shows daily peaks in dissolved oxygen during the day when plants are photosynthesizing and lows as oxygen is consumed by animals.

Other Estuary Partnership Efforts since 2005

Science to Policy Forums

In May 2007, the Estuary Partnership initiated a forum series to bring together community leaders, scientists and practitioners to assess the status of current ecosystem issues, discuss effective approaches, and guide Estuary Partnership activities to address identified gaps.

May 2007: What Do Community Leaders and Scientists Need to Know

Over 150 participants offered three key messages: 1) explain the problems, the risks to human health, potential remedies, and full costs; 2) implement reduction actions now; and 3) invest in long-term, comprehensive monitoring. Participants called for the Estuary Partnership to step up efforts to secure funds for toxics monitoring and reduction.

January 2008: Toxic Contaminants

Participants examined the lack of sustained monitoring and our challenge to assess changes in toxics levels and locations, and the implication of known toxics levels on ecosystem health and the economy.

Participants called for the Estuary Partnership to: collect and analyze data at regular sites for a full suite of contaminants; host toxic reduction projects; and provide consumer information.

May 2009: Habitat Restoration

Participants reviewed the progress of habitat restoration efforts and current challenges: projects have become more complicated, emphasis on fish survival numbers has increased, and the supply of ready-to-go-projects has been exhausted. Participants directed the Estuary Partnership to enhance coordination and collaboration; expand funding; increase the ecosystem context for salmon recovery; and complete our work on strategic prioritization.

June 2010: Being Accountable for Investments

This forum will focus on ways to ensure investments get the results we want when information changes, projections aren't realized or community needs shift. Participants will address regional accountability and identify appropriate metrics.

We have worked with Congress since 2008 to increase resources for contaminate reduction. We will continue to work to secure passage of the Columbia River Restoration Act of 2010.



Froto: City of Portland Environment View of Multnomah County Buildir

grade C+

Do our land use decisions protect lower Columbia River water quality?

The Challenges for 2015

We are not currently measuring the amount of impervious surface. This is critical in order to accurately assess the impact of development on water quality. The data can motivate communities and individuals to use techniques to reduce or eliminate stormwater runoff. The alternative of collecting and treating runoff places a huge financial burden on citizens. Preventing stormwater runoff is not only less costly, but less harmful.

With more people came more roads, roofs, parking lots and other impervious surfaces. The more impervious surface, the more potential runoff of contaminates into water bodies. Innovative stormwater management features that lessen the impacts of development on water quality have increased.

How does impervious surface affect water quality?

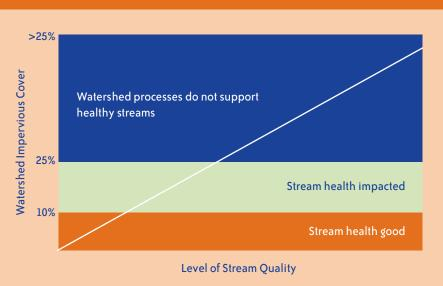
e are unable to report how many acres of impervious surface were added since 2005 or the percentage of the lower Columbia River watershed covered in impervious surface. Tracking impervious surface levels over time across the 4,300 square mile lower Columbia River study area currently is not done but if tracked could provide an excellent barometer of stream health. When impervious surfaces levels in a watershed reach more than 25% it's typically a sign of an unhealthy stream. As impervious surface levels rise, stream quality typically declines.

Impervious surfaces prevent rain from naturally soaking into the ground. As water flows over a hard surface, it picks up and carries a range of pollutants to local streams or directly to the Columbia River. In parking lots and driveways, contaminants include mercury and other heavy metals, oils, greases and

gasoline. Along residential streets, pet waste, fertilizers, herbicides, detergents, and vehicle-associated pollutants are common. Roofs often collect contaminants from the air—which in the lower Columbia River study area includes mercury generated from inside and outside the basin, as well as particulate

matter, nitrogen, and sulfur.
Finally, emerging contaminants
such as pharmaceuticals, hormones,
caffeine, and flame retardants are
also associated with stormwater.
These pollutants decrease water
quality, decrease habitat quality, and
negatively impact fish and wildlife.

Relationship Between Impervious Cover and Stream Quality



As impervious surface levels in a watershed increase, they typically correlate with a corresponding downward trend in stream quality.



New Stormwater Management Techniques Increasing

New approaches that allow rainwater to infiltrate the ground are being used more regularly to help lessen the harmful impacts of stormwater runoff. Rather than collecting and treating stormwater, more and more communities, developers, and homeowners are adopting changes that manage stormwater on-site.

Parking lots are being designed and built to capture and infiltrate stormwater on-site. Ecoroofs are sprouting up across Portland to capture rainfall, in some cases treating more than 85% of the runoff. Some sidewalks, streets, and parking lots are testing permeable pavers as a surface. Retaining water on-site helps restore the natural hydrologic conditions of a watershed. Native forests, wetlands, meadows, pastures and other pre-development landscape features capture rainfall, allowing it to infiltrate into soil and groundwater. Parking lot or development designs that incorporate rain gardens, bioretention systems and natural vegetation allow water to naturally soak into the ground filtering out contaminants.

Innovative stormwater management projects in Portland have made the city a national leader for sustainable design, including recognition by EPA in its 2010 Environmental Protection Agency report "Residential Construction Trends in America's Metropolitan Regions." Citizens can take a self-guided cycling tour of Portland stormwater projects focused exclusively on green streets, or stormwater projects as pieces of art. The City of Portland is two years into a five-year program to add 43 acres of ecoroofs, 920 green street facilities, and plant 83,000 trees across the city. Through the City's Clean River Rewards program, homeowners who capture stormwater on-site are offered a discount of up to 100% of the stormwater charges on their water and sewer bill.

Reusing land and redeveloping underused sites is one of the best ways to limit new impervious surfaces.

Promoting redevelopment and transit-oriented development greatly focuses growth where services exist to support it and minimizes the impact on open lands.

2005 – 2010 Estuary Partnership Activities


Field Guide to Water Quality Friendly Development

In 2006 the Estuary Partnership launched the web based "Field Guide to Water Quality Friendly Development" to showcase innovative stormwater management projects in the lower Columbia River communities. The web site provides details on twenty-three different stormwater management techniques including grassy swales, ecoroofs, infiltration planters and permeable pavers. Each technique is supported with technical information and landscape examples that include the project location, a short description, photos, and ownership information.

The Field Guide allows local governments unfamiliar with stormwater friendly techniques, their cost, effectiveness, attractiveness, and maintenance requirements to see real applications 'in their backyard.' It shows how innovative stormwater management techniques can and have been effectively used in the region.


Measuring Impervious Surface

The Estuary Partnership is using remote sensing and ground sampling from a 2007 land cover classification to complete an extensive land cover analysis. When completed in 2011, we can provide a 10-year analysis of the change in impervious surface in the watershed, as well as changes in forest cover, wetland acreage, and other land cover types. These and other trends will be reported in 2011 and be included in the 2015 Report on the Estuary.




The Columbia River

The Columbia is the fourth largest river in North America and drains 258,000 square miles. Over eight million people live in the Columbia Basin and all depend on it to some degree for their livelihood and quality of life. Over 2,000 species of wildlife live in the lower river during some part of their life. The fourteen hydropower dams on the mainstem Columbia provide over 75% of the power for the Northwest, more than any other river in the US. Water from the Columbia irrigates half of the 7.3 million acres of income producing farm and ranch land in Idaho, Oregon and Washington. The river's five deep water ports are the nation's primary terminals for several importers of manufactured goods. The river carries 39% of the all the wheat bound for export in the US, and is the major depot for the nation's bounty of grain. The Columbia Gorge is the wind surfing capital of the world and is designated a National Scenic Area. Hundreds of thousands of residents and visitors hike, fish, bike, and boat on its waters and along its shores all year long.



 ${\bf Estuary\ Partnership\ Schoolyard\ Stormwater\ Site\ at\ Alice\ Ott\ Middle\ School}$





grade **A**

Has the Estuary Partnership provided citizens with opportunities to learn about the lower Columbia River?

The Challenges for 2015

The approximately 16,800 students we work with each year represent a small fraction of the student population in our study area (about 6%). Every year our programs fill up earlier in the school year. Demand for science based, outdoor focused educational programming outpaces our ability to provide it. If we had the resources, we could provide on-river educational trips on our 34-foot canoes every day between April 1 and November 1.

The success of our Stewardship Programs clearly demonstrates the considerable unmet need for outdoor applied learning programs for students in the K-12 schools. Yet schools are cutting field programs and some even minimize science curriculum to meet reading and math scores. Some private funders have expressed concern having to make up for what public entities fail to fund.

Between 2005 and 2010 the Estuary Partnership Stewardship program increased emphasis on outdoor applied learning. Since 2005, we have provided 84,500 youth and adult learning experiences, an increase of 46% from 2005.

n 2005, we refined our classroom programs to bring the outdoors inside, bring students outdoors more often and increased emphasis on service learning, field work and on-river trips.

This change significantly increased demand for our programs. We are fully booked by January of each year with a waiting list at year end. Six full-time and two seasonal Environmental Educators now provide our programs. We have diversified from 100% public funding to over 50 corporate sponsors, several private foundations, and six different public entities, demonstrating the ability to develop and sustain programs.

Has the Estuary Partnership provided science-based programs to students?

Since 2005, the Estuary
Partnership has provided 76,500
student learning experiences
throughout the Estuary
Partnership study area.

All Estuary Partnership Stewardship Programs are science based. Our Environmental Educators are fulltime professionals with over 30 years combined experience teaching complex science concepts to students in the classroom, in the field and on water. They deliver programs that incorporate proven "best education practices" and encourage critical thinking, problem solving, decision making, action and reflection. Working closely with teachers, we continually refine 25 classroom lessons and extensive field curriculum that meet state standards and grade level requirements in Oregon and Washington. The Estuary Partnership works with teachers to tailor programming to their classroom need. We use the Columbia River as the subject and the laboratory.

Classroom Lessons may be one time visits or serve as a precursor or postscript to an educational field trip, a service learning project, or an on-river trip. In the past five years, we offered 1,800 hours of classroom instruction. Lessons are typically 50 minutes long, include hands-on activities, discussions about local watershed issues, environmental

changes, and link to a service learning project or to field experiences.

Educational Field Trips typically follow a series of classroom lessons and provide students with an outdoor learning experience that directly applies to their classroom work. Since 2005, we have provided 5,917 field programs. Field trips take place in a nearby natural area, a local park, a state forest or national wildlife refuge along the Columbia River. Students spend time exploring, observing, and learning firsthand about the ecosystem through direct experience. This may involve monitoring water quality, creating journal entries, completing exercises about birds, native plants, soils, and other science subjects.

Service Learning Projects involve a series of classroom lessons and an on-the-ground application of science concepts that result in measurable environmental improvement to the service learning site. Most projects focus on removing invasive species or planting native trees and shrubs. Students learn through direct



experience the negative impact of invasive plants on riparian habitats or the positive impacts of native trees and shrubs on water quality, riparian areas, and fish and wildlife. Programs grew from serving 3,100 students in 2000–2005 to 12,430. Between 2005 and 2010 we provided 7,235 adult and student service learning experiences.

On-River Trips use the 34-foot canoes. Each canoe holds sixteen people and two Estuary Partnership staff which allows us to accommodate an entire class of students. Our on-river programming has quickly become our most requested outdoor applied learning experience as teachers recognize the unique nature and educational opportunities associated with a paddle on a local waterway. Since purchasing the canoes in 2007, we have taken 6,517 students on the river.

With an Environmental Educator at each end, students are a captive audience for education, river otter sightings, osprey fishing, the feel of the river's current or ocean's tides and other unique experiences only available on water.

The big canoes are conducive for teaching groups of people while on the water, are easily transported, and extremely safe. Before the canoes, we relied on jet boats and individual kayaks to provide on-water programs. Jet boats were limited to the Willamette River, were expensive, routes were fixed by the operator and noise levels limited teaching. Individual kayak rentals were difficult due to varying levels of skill among students.

Schoolyard Stormwater Projects

have provided 5,195 students with hands-on environmental learning in schoolyard construction projects. Between 2005 and 2010, we completed Schoolyard Stormwater Projects at the Centennial Learning Center, Alice Ott Middle School, and Harvey Scott School, and a project at Humboldt School is nearly complete. During these projects students receive a series of classroom lessons on watershed and stormwater issues, work with a professional landscape architect to help them design an

on-site stormwater infiltration facility and often a corresponding outdoor classroom, and then help construct the facility as a service learning project. The program has radically changed a section of each school's grounds and the projects continue to infiltrate hundreds of gallons of stormwater each year.

Has the Estuary Partnership provided opportunities for citizens to directly experience, protect, or restore the lower Columbia River?

Since 2005, the Estuary
Partnership's Stewardship
Programs have made almost
30,000 youth and adult
connections to the Columbia
through a wide range of activities.

Weekend Volunteer Plantings

have resulted in 21,000 native trees and shrubs planted and 190 truck loads of invasive plants being removed since 2005. Estuary Partnership plantings take place every weekend from November through April. Projects focus on restoring riparian habitat under the guidance of Estuary Partnership Environmental Educators at three sites: Lacamas Creek, Ridgefield National Wildlife Refuge, and Steigerwald Lake National Wildlife Refuge. Volunteers plant an average of 300–500 trees or shrubs in one four hour project.

Community Paddles on the big canoes have taken youth and adults along Lake River in Ridgefield, WA, Willamette River near Portland, Multnomah Channel near Sauvie Island, and at sites along the lower Columbia River. Paddles also provide opportunities to youth through park districts, and SUN (Schools Uniting Neighborhoods) Schools. In April 2010, we provided a month of paddles in Scappoose: taking every 4th, 5th, and 6th grader on the river as part of their classroom programs, and offering a community wide paddle as well.

Lower Columbia River Water Trail

The Estuary Partnership coordinates management of the trail with the Lower Columbia River Water Trail committee. We conduct Water Trail Stewardship projects and host the Water Trail web site which was completely overhauled in 2008. The Google maps based web site provides paddlers with the information they need to plan day or overnight trips on the trail.

The Volunteer Water Quality
Monitoring Event was a two-week
event in September 2005 – 2007.
During the events, 3,174 students
and adults monitored sites along
the Columbia River mainstem and
select tributaries. Beginning in
2008 we integrated volunteer water
quality monitoring into our on-river
education programs and field trips.

The Estuary Partnership Summer On-River Family Event was revived in 2009. We now host the event in Vancouver at Frenchmans Bar Park and feature our 34-foot canoes for on-river paddling contests.

Is the Estuary Partnership providing teachers with access to environmental education resources, trainings and workshops?

Since 2005, the Estuary Partnership has worked with over 500 teachers in 35 school districts throughout the Estuary Partnership study area. Teachers participating in our education programs gain skills, knowledge and the connection to environmental resources they need to incorporate environmental education into their curriculum and lead meaningful watershed education on their own.

The Estuary Partnership has also conducted eight teacher workshops since 2005. These expand teachers' knowledge of environmental concepts, teach hands-on classroom and field activities, and give teachers the confidence to work with students in their schoolyard or local natural area.

Estuary Partnership Stewardship Project Sites Levis and Clark National Historic Park Legend On-going Volunteer and/or Service Learning Project Site On-river Program Site Water Trail Stewardship Project Site Scappoose Bay Mullinomal Channel Scappoose Bay Marine Park Scappoose Bay Mullinomal Channel Scappoose Bay Mullinomal Channel Scappoose Bay Mullinomal Channel Scappoose Bay Mullinomal Channel Ridgefield NWR/Lake River School Service Learning Project Site On-river Project Site On-river Project Site Froject Site Alter Ott Middle School Mullinomal Channel Ridgefield NWR/Lake River School School Scappoose Bay Mullinomal Channel Ridgefield NWR/Lake River School Mullinomal Channel Ridgefield NWR/Lake River Mullinomal Channel Ridgefield NWR/Lake River School Mullinomal Channel Ridgefield NWR/Lake River Mullinomal Channel Rid

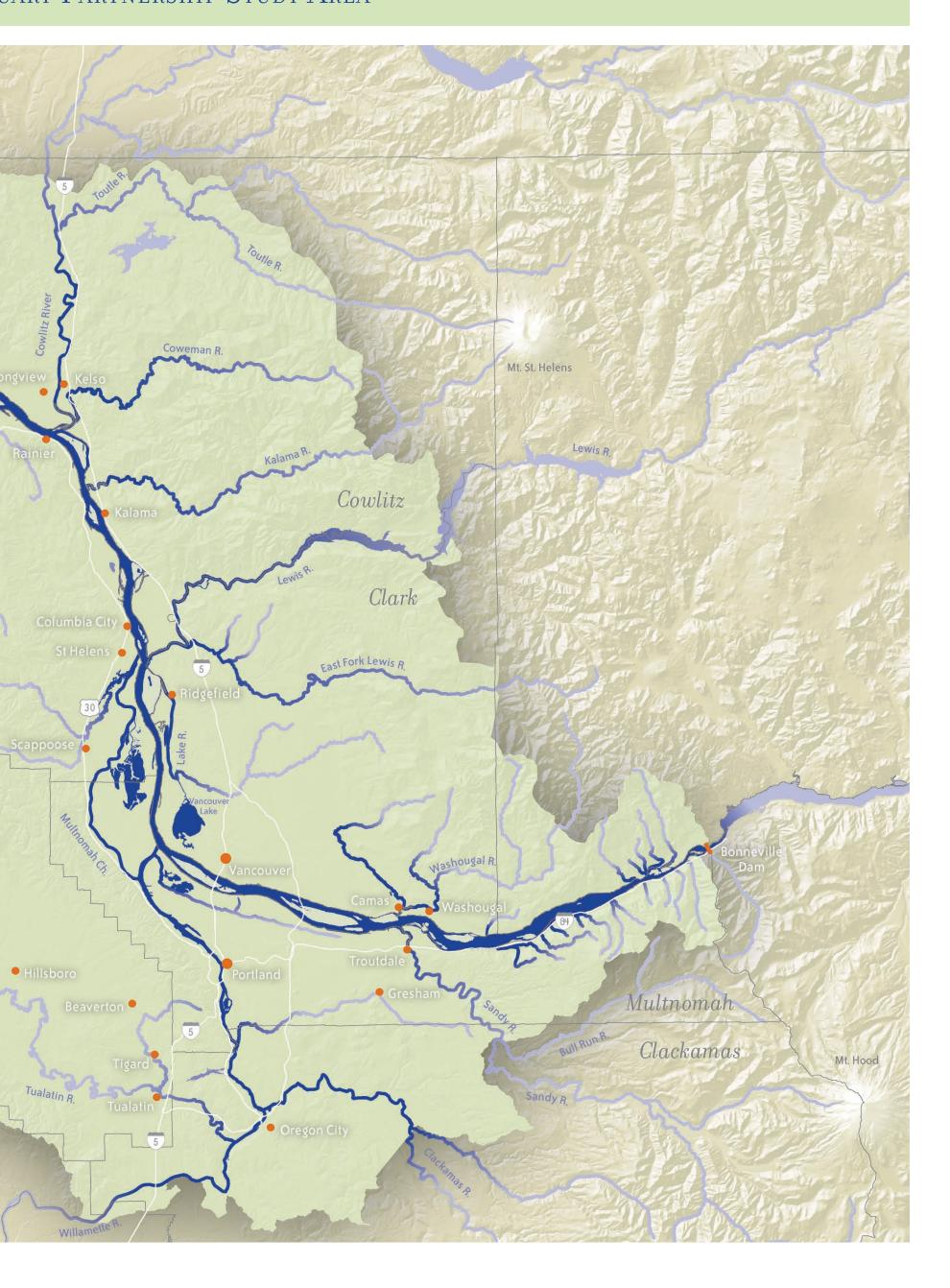
Lower Columbia R

LOWER COLUMBIA RIVER ESTUA



River and Estuary

UARY PARTNERSHIP STUDY AREA





grade B

Are we gaining or losing habitat in the lower Columbia River?

The Challenges for 2015

Habitat restoration is one of the keys to recovering the health of the lower Columbia River and the species that depend on it.

As the number of restored acres moves beyond 16,000 in 2010, the challenges increase and the variables are more complex. We need to track habitat loss to know if there is a net gain.

To achieve the next level, we need to recognize that the system within which we are working is a dynamic one. We need to sit together, value the expertise and experience of all partners, commit to the goal and be flexible about how we get there. We need to practice what we preach about adaptive management. When things are not going right, it should be okay to change direction with new information. There is no fast way to recover endangered fish. It will be the accumulation of small projects, better connected and more strategically identified, along with large complex projects that will give the results we need.

Restoration partners restored 16,235 acres of habitat, meeting the Estuary Partnership Management Plan restoration goal for 2010; a major accomplishment yet less than half of what has been lost since settlement. The next level of restoration is more challenging. We are not tracking habitat loss.

he Estuary Partnership and over one hundred partners have restored 16,235 acres of habitat since 1999. The projects breached dikes, replaced culverts, removed or improved tide gates, planted riparian areas, purchased lands for conservation, constructed bridges, placed large wood to improve salmon habitat, and realigned streams to reconnect with their historic floodplains.

Regional coordination has increased. Conferences, workshops, increased federal agency coordination, Estuary Partnership Science Work Group meetings, and Estuary Partnership Science to Policy Forums have brought community leaders, practitioners and scientists together to advance our knowledge and ensure that we were working together, more strategically and efficiently.

We are not so sure about the net gain. Habitat loss is not being tracked. We do not know exactly what acres and types of habitat are still being lost. The Estuary Partnership is completing a land cover analysis that will allow us to track changes in habitat types over a 10-year period and this will help.

Future habitat restoration projects will likely be more difficult for many reasons. An emerging challenge is identifying and developing projects. Between 2005 and 2010, it became clear to the Estuary Partnership and other restoration practitioners that ready-to-go projects were becoming scarce and they are often small, so the fish habitat gain may not be significant. Large complex projects would lead to greater results, but they are complicated and can take several years to develop. The scoping and planning process is more time consuming and costly. New projects often require baseline data, extensive technical expertise during the planning stage, and funding to develop and analyze restoration alternatives. Data collection and analysis is paramount to establish baseline data needed to measure success later. For example, practitioners considering a dike breach project will need elevation data of the dike, any nearby public

infrastructure, and surrounding private property, as well as water level elevations to even know whether the project is feasible. Gathering this data takes time and money. Expanded research on salmon behavior and the types of habitats they need and use most will help prioritize restoration actions, habitat types, and locations to target for restoration and protection.

Some restoration work may be controversial or in conflict with community goals. Community values and landowner needs must be incorporated into habitat restoration and relationships built. We need to understand that the actual restoration of the ecosystem takes longer than the dike removal or placement of large woody debris. There is growing pressure – and maybe competition - to 'find' projects as mitigation needs increase along with non-mitigation goals. The Estuary Partnership and BPA are already addressing some of these issues by providing partners with project development assistance and access to a variety of technical resources.



Funding is limited and how it can be used is restricted. Funding from the NWPCC/BPA and NOAA provided the majority of restoration funding between 2005 and 2010. Their support has been critical to the progress achieved to date, but new funding sources with broader missions would provide the region additional resources and greater flexibility.

Capacity of local entities is stretched and access is limited for the hydraulic or structural engineers, modelers, experienced fish biologists, soil scientists, and other technical personnel needed to design and implement restoration projects.

Are important fish and wildlife habitats being protected and restored in the lower Columbia River?

Yes. The number of habitat restoration projects implemented by restoration partners in the lower Columbia River has grown from 74 in 2005 to more than 134 projects in 2010.

Of the 134 projects, the Estuary Partnership directly funded 50 on-the-ground restoration projects with more than 100 partners, restoring or protecting 2,958 acres, including the reconnection of 570 acres of historic floodplain to tidal influence, and the opening of 58.2 miles of stream habitat. Estuary Partnership support came from NWPCC/BPA and NOAA.

In the last five years, the Estuary Partnership funded 41 projects restoring 1,875 acres, 40.4 stream miles and reconnecting 123 acres to tidal influence.

The Estuary Partnership examined two factors when assessing habitat in 2005 and 2010: habitat restoration and habitat accessibility. The majority of the work supported by the Estuary Partnership targets the thirteen ESA listed salmon species found in the Columbia River. For example, in Washington's Grays River watershed the Columbia Land Trust permanently protected 326 acres at the confluence of Crazy Johnson Creek and the Grays River. This site supports several



Before Stephens Creek Restoration Project

Pre Project: Stephens Creek enters the Willamette River via a five-foot diameter, 350-foot long decommissioned combined sewer overflow pipe. The pipe was removed as part of the City of Portland, Bureau of Environmental Services project to improve conditions at the mouth of Stephens Creek.



After Stephens Creek Restoration Project

Post Project: Stephen's Creek flows freely into the Willamette River. The streambank was regraded to a 3:1 slope to allow native vegetation to re-establish, stabilize the banks, cool the stream and provide fish habitat. Large wood structures, as well as snags and brush piles, clearly visible in the post project photo, were added along the creek and the Willamette River to increase structural habitat and conditions favorable for salmon. Revegetation activities included planting 3,500 bare root native trees and shrubs and 1,000 live pole cuttings.

salmon populations, including a key population of chum salmon.

While much of the work focuses on salmon recovery, restoration projects provide benefits to the larger ecosystem. Restoration improves water quality, provides habitat for many species, and supports the natural food web. For example, extensive and ongoing revegetation work at the Sandy River Delta by Ash Creek Forest Management has restored native plant diversity, provided richer forage for fish and wildlife, improved hydrologic function, and improved habitat for migratory neo-tropical birds.

Are restoration efforts increasing opportunities for fish and wildlife to use previously inaccessible habitat?

Yes. The Estuary Partnership prioritizes tidal reconnection projects such as dike breaches and tide gate retrofits or removals.

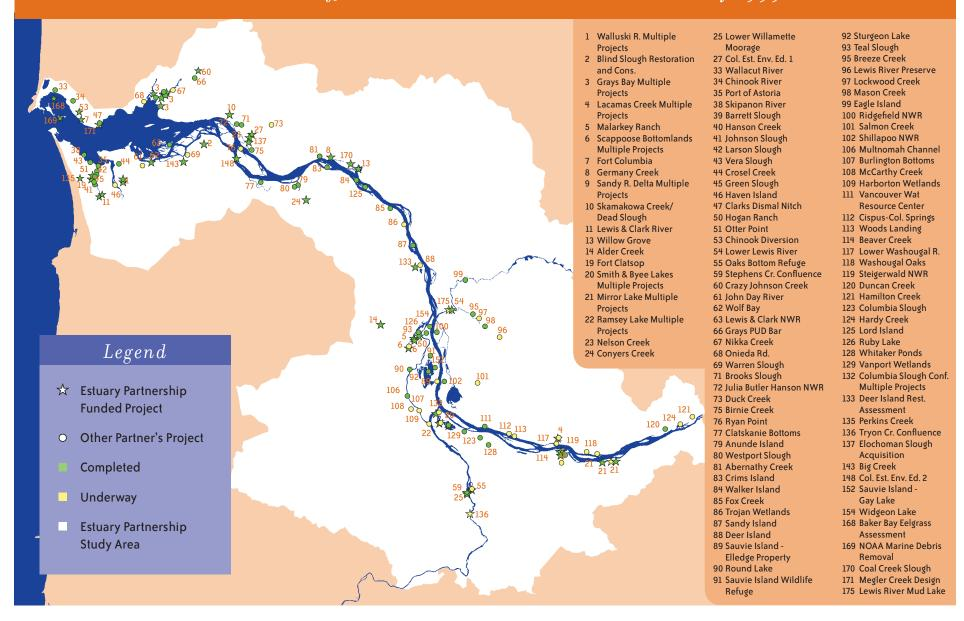
Tidal reconnection projects provide unique benefits to the lower Columbia River. More than 50% of estuarine wetlands have been cut off from the lower Columbia River's daily tidal cycle since the 1880s. Diking, tide gates, and small dams radically changed the landscape and made a broad range of habitat types inaccessible to fish and wildlife, particularly to juvenile salmon. Tidal reconnections restore the twice daily tidal cycle to these critical areas. Over time, a diked former pasture can be transformed into a tidal wetland that provides essential rearing, feeding, and resting areas for juvenile salmon.

At Fort Clatsop, near Astoria, Oregon for example, a failing tide gate was replaced with a bridge to restore tidal connection to 45 acres of historic floodplain. This project, led by the Columbia River Estuary Study Taskforce, along with the National Park Service and others, allowed fish to access what will eventually become high quality rearing habitat along the Lewis and Clark River.

The Walluski River Tidal Restoration project removed a portion of a remnant levee to enhance the tidal connection and added large woody debris in the floodplain and in river channels to increase habitat complexity. Tidal reconnection projects quickly change the landscape, but other habitat features can take longer to develop. Historically, large downed trees and tree stumps were an integral part of the lower Columbia River ecosystem. Rather than wait decades for newly planted trees to mature and fall, some projects are adding large wood to assist and accelerate the natural restoration processes underway.



Habitat Restoration Efforts in the Lower Columbia River Estuary 1999—2010



2005 – 2010 Estuary Partnership Advances in Habitat Restoration

The Estuary Partnership's Habitat Restoration program includes a variety of technical, scientific and regional coordination efforts that advance habitat restoration work in the lower Columbia River.

Advances between 2005 and 2010 include:

- We reconvened scientists in 2009 to refine the habitat restoration criteria originally developed in 2001 by over 100 regional scientists. We incorporated a salmon recovery focus and strengthened the criteria to focus on critical functions and habitat types to ensure the restoration of ecologically significant areas.
- We completed a restoration prioritization in 2006 that identifies habitat restoration

sites based on disturbances at the landscape and site scale. We are now adding data on historic habitat change and juvenile salmon suitability to the prioritization and we will incorporate the Columbia River Estuary Ecosystem Classification, a hierarchical map of habitats. With data such as juvenile salmonid usage, the Classification can help identify potential project sites.

- In 2008, we completed the first digital shoreline inventory of 630 miles of the mainstem and islands. We analyzed and classified data and conditions in a GIS database that will allow us to conduct an analysis of changing shoreline conditions in the future.
- We initiated a pilot program in 2008 to assess the impacts of removing or modifying pile dikes

and pile structures on habitat conditions for juvenile salmon and other species.

- Between 2005 and 2010, our Science Work Group met on a nearly monthly basis, providing a forum for public, private, tribal and non-profit scientists to share information about the river and provide guidance to the Estuary Partnership's Technical Programs.
- We initiated Action Effectiveness
 Monitoring in 2007 to monitor
 habitat restoration success at
 four projects—each had used a
 different restoration technique.
 This evaluation will allow us to
 begin to adaptively manage the
 effectiveness of both the project
 types and the cumulative impact
 of projects.
- We hosted or co-hosted several events to enhance regional communication and collaboration

and strategically focus investments. These included:

- Two-day Columbia River
 Estuary Conferences in Astoria
 in 2006, 2008 and 2010 with
 more than 125 participants
 discussing emerging issues and
 sharing innovative strategies.
- Four "Science to Policy" forums focused on habitat restoration, toxics reduction, community needs and accountability. (See page 5)
- We developed outreach tools to share progress and lessons learned including – Habitat Restoration Case Studies and Habitat Restoration Program 2000 – 2009.
- We transitioned our website to a Google based mapping application that makes restoration, monitoring, and toxics data accessible to the public.





The Importance of Habitat Restoration in the Estuary

Historically, lower Columbia River fish and wildlife used a wide variety of estuarine habitats for shelter, food, rearing, and other functions important in their life cycle.

However, the estuary does not look or function like it did 100 years ago: approximately 84,000 acres of floodplain have been converted to agricultural, urban or other uses — a habitat loss in excess of 50%.

Every single ESA listed salmonid in the Columbia Basin uses the estuary twice during its life cycle. Islands, mud flats, salt water marshes, scrub shrub wetlands, forested wetlands, sandy beaches, and a variety of other habitat types provide salmon with food sources and cool water with appropriate levels of oxygen, clarity, and salinity; shallow off channel habitats for resting, feeding and refuge; and the right channel contours and current velocities.

The wide range of habitats in the lower Columbia River and the benefits those habitats provide to salmon, humans, and hundreds


of other species has been greatly diminished.

Habitat restoration aims to restore the habitat conditions and ecological processes and conditions that species and a healthy ecosystem depend on.

Native salmon, other native fish and wildlife depend on a wide range of ecological conditions and processes to thrive. Salmon in particular depend on a wide variety of habitat types. Development, diking, flow changes, and other modifications to the ecosystem directly affect species—whether by changing predator prey relationships, cutting off access to habitat, or decreasing access to the food web.

Most habitat restoration projects have specific immediate restoration goals: to re-open salmonid access to previously cut off habitat, to restore tidal influence, to reestablish riparian vegetation. One of the most important benefits is longer term: the creation of self sustaining and stable ecological processes that will enhance and maintain the desired habitat over time.

The Estuary Partnership Management Plan (1999), the NWPPC Lower Columbia Province Plan (2004, amended 2008), the Fish and Wildlife Program, the draft NOAA Columbia River Estuary Recovery Module for Salmon and Steelhead (2010), the States of Oregon and Washington Recovery Plans, the Biological Opinion for the Federal Columbia River Power System (2000, 2004, 2008), and the EPA Columbia Basin State of the River Report for Toxics (2009) consistently identify habitat loss and toxic contamination as threats to fish and wildlife.



The Mighty Columbia

The history of the Columbia starts thirteen million years ago with an outpouring of molten lava from north south fissures along the present day border of Washington and Oregon. Basalt floods came wave after wave for four million years, leaving a blanket of rock five thousand feet thick. This Columbia Plateau diverted the ancient River in a massive detour, Big Bend. The river was forced west, then south, then east to meet the Snake river before it finally turned west for its final run to the Pacific.

Between five million and two million years ago, as the Columbia continued to bend and eat away at the basalt, the Cascades Mountain began to arch up.

During the last ice age, two million to 12,000 years ago, erosion and stiff winds spread sand and silt across the Columbia Plateau, stacking up 150 feet.

About 14,000 to 12,000 years ago, catastrophic floods began. Ice formed a giant dam 2,500 feet high, forming behind it a five hundred cubic mile lake.

Suddenly in geologic time, the ice dam let go and the lake exploded into a flood that rampaged with ten times the combined flow of all the rivers of the world, travelling 50 miles an hour and releasing energy, 33 times greater than the largest earthquake.

Floods occurred at least 40 times, ripping away silt, blasting through rock, creating a tormented landscape of coulees, dry falls, and barren channels. They found their way to the Pacific, reaming out the Cascade canyon. Landslides dropped as many as fifty square miles of earth shaping the north side.





grade C+

Are threatened and endangered species in the lower Columbia River recovering?

The Challenges for 2015

Although the number of Columbian White-tailed deer in the lower Columbia River is healthy, it lacks a third viable subpopulation in a secure and suitable habitat. Access to more suitable protected habitat along the lower Columbia River is key.

To further advance the bald eagle's recovery, removal of contaminants is critical. Identifying and cleaning up toxic hot spots and pesticide take back events are two opportunities. Research is needed into the impact of emerging contaminants on eagle reproductive rates. Bald eagles need appropriate roosting areas away from development, along healthy rivers and streams with abundant fish and wildlife food sources. Site specific management plans would provide for long-term availability of habitat.

For threatened and endangered salmonids, the actions are the same: remove contaminants and restore habitat.

Today, thirty-two species of plants, fish and wildlife that live in or use the lower Columbia River are listed as threatened or endangered under the ESA; in 2004 there were twenty-four. Lower Columbia River salmon remain threatened. The bald eagle is no longer listed as endangered—a national success story. The Columbian White-tailed deer remains endangered, but populations are showing improvements.

Lower Columbia River Chinook Salmon

n 2005, we chose the Lower Columbia River Chinook salmon to represent the thirteen species of salmon and steelhead listed as threatened or endangered under the ESA. In 2010, all thirteen species remain listed.

Annual salmon returns are highly variable from year to year, even over five year periods. Salmon have an exceedingly complex life history. Juvenile salmon emerge in Columbia River tributary streams in late winter or spring. They may spend a year migrating downstream to the ocean or as little as a month or two. Stream type salmon are typically the fall run species that spawn in spring and migrate downstream in as little as a month. Ocean type are typically spring run species that spawn in August or September and then migrate downstream the following spring. Both types continue rearing in the North Pacific, reaching maturity in two to eight years before returning to their native stream to

spawn. Conditions anywhere along that continuum can play a large role in salmon survival rates.

Many past practices contributed to these ESA listings. Floodplain diking, urbanization, logging, hydropower facilities and agriculture lead to significant reductions in spawning and rearing habitat. Loss of estuary and tidal freshwater habitat including tributary confluences, has been significant for fall Chinook. Spring-run populations have largely been lost as the result of dams that blocked access to their high-elevation habitat. Hydropower operations, flow diversions for irrigation and municipal uses, and dredging activities impacted the natural hydrology in the lower river, lowering surface water elevations, altering habitat forming processes and changing water velocities, temperature, and dissolved gas content. Traditional hatchery produced fish differ from wild fish in their behavior, appearance, and or physiology and can decrease genetic diversity which lowers disease resistance and ability to recover from disturbances. Hatchery fish can

also increase competition for food and territory; decrease the carrying capacity of habitat; increase predation by larger hatchery fish; and increase risk of overharvest. Fishing harvests also played a role.

Salmon spend an average of four years in the ocean making ocean conditions an important driver of salmon survival. Warmer ocean temperatures hinder salmon survival, colder conditions increase the upwelling that brings more nutrients to the surface for salmon to feed on. Around 1977, temperatures of the north Pacific Ocean became warmer. In the 1990s they began to decrease. These shifts are often in response to global climate shifts such as El Nino and La Nina, and the longer term (20-30)years) Pacific decadal oscillation. Chinook salmon numbers are now generally higher than in previous years; but, these recent increases are likely short term fluctuations, not a sign of recovery.

Fortunately these past practices are changing and that will help with species recovery.



We are unlikely to see lower Columbia salmon returns of the 1800s when 4.6 million native Chinook returned or even returns of 450,000 to 550,000 seen in the early 1900s. The current annual returns average less than 100,000 fish, over half originate from hatcheries.

A variety of actions can give salmon a better chance during non-ocean portions of their lifecycle. Adding large wood to streams; protecting and reestablishing riparian vegetation; protecting and restoring tidal wetlands and off channel habitats; breaching dikes to allow tidal influence and improve access to off channel habitats; and replacing or removing culverts and tidegates all benefit salmon and other species.

Bald Eagles

Bald eagles became one of the great success stories of the Endangered Species Act when they were officially delisted in 2007. Between 2005 and 2007 the number of occupied bald eagle nests along the lower Columbia River increased by approximately twelve nests; even more use the area as wintering habitat during migration. The greatest concentration of nest sites occurs in the lower estuary downstream from Cathlamet, Washington where their large nests are found atop the tallest shoreline trees and on small islands.

Thirty years ago, occupied bald eagle nests in the lower Columbia River and across the lower 48 states were almost non-existent. There were only about 400 nesting pairs in the entire lower 48 states in the early 1960's. The first counts in the lower Columbia River in the late 1970's showed approximately ten occupied eagle nests. The near decimation was primarily the result of pesticides such as DDT (Dichloro-Diphenyl-Trichloroethane). DDT was widely used in agriculture and to control insects that carry diseases like malaria. Once considered one of the safest insecticides, by the 1970s the story on DDT was much different.

DDT and many chlorinated hydrocarbons such as dioxins concentrate in the fat of humans, livestock, aquatic organisms, and wildlife. This accumulation has severe effects in bald eagles, ospreys, brown pelicans, and peregrine falcons. DDT and its breakdown products, DDD and DDE, are toxic to embryos and weaken the eggshells that protect them during incubation. These toxic chemicals can also affect the fertility and nesting behavior of parents, resulting in the death of unhatched embryos and young chicks. These same chemicals are highly toxic to the prey of predatory birds, including crayfish, sea shrimp and many species of fish.

Occupied Bald Eagle Nest Sites
Along the Columbia River

120
80
60
10
10
10
10
10
10
10
10
10
10
10
10
10
10
10
10
10
10
10
10
10
10
10
10
10
10
10
10
10
10
10
10
10
10
10
10
10
10
10
10
10
10
10
10
10
10
10
10
10
10
10
10
10
10
10
10
10
10
10
10
10
10
10
10
10
10
10
10
10
10
10
10
10
10
10
10
10
10
10
10
10
10
10
10
10
10
10
10
10
10
10
10
10
10
10
10
10
10
10
10
10
10
10
10
10
10
10
10
10
10
10
10
10
10
10
10
10
10
10
10
10
10
10
10
10
10
10
10
10
10
10
10
10
10
10
10
10
10
10
10
10
10
10
10
10
10
10
10
10
10
10
10
10
10
10
10
10
10
10
10
10
10
10
10
10
10
10
10
10
10
10
10
10
10
10
10
10
10
10
10
10
10
10
10
10
10
10
10
10
10
10
10
10
10
10
10
10
10
10
10
10
10
10
10
10
10
10
10
10
10
10
10
10
10
10
10
10
10
10
10
10
10
10
10
10
10
10
10
10
10
10
10
10
10
10
10
10
10
10
10
10
10
10
10
10
10
10
10
10
10
10
10
10
10
10
10
10
10
10
10
10
10
10
10
10
10
10
10
10
10
10
10
10
10
10
10
10
10
10
10
10
10
10
10
10
10
10
10
10
10
10
10
10
10
10
10
10
10
10
10
10
10
10
10
10
10
10
10
10
10
10
10
10
10
10
10
10
10
10
10
10
10
10
10
10
10
10
10
10

The number of occupied bald eagle nests in the lower Columbia River has increased annually but in certain areas the reproductive success of eagles remains well below state averages. Around Grays Bay and Cathlamet Bay eagle nests produce about half as many young per nest as eagles nesting elsewhere in Oregon and Washington. The latest study conducted in the 1990s show decreased contaminant levels, but bald eagles were still exposed to levels of organochlorines high enough to impair their breeding success. For these reasons, we need to closely monitor the health of bald eagles.

Columbian White-tailed Deer

Columbia River population of the Columbian White-tailed deer has been listed as endangered since 1967. The 1983 Columbian White-tailed Deer Recovery Plan requires "a minimum of 400 Columbian White-tailed deer be maintained in at least three viable subpopulations distributed in suitable secure habitat."

The USFW established the Julia Butler Hansen Refuge in 1972, a major step for recovery of the species. The refuge contains more than 6,000 acres of pastures, forested tidal swamps, brushy woodlots, pastures, marshes and sloughs on Columbia River islands and the mainland. Protected islands include Hunting and Price Islands in Washington and Tenasillahe, Crims, and Wallace Islands in Oregon. The refuge's complex habitats also benefit a large number of wintering birds, river otter, several pair of nesting bald eagles and osprey, and a small herd of Roosevelt elk.

In 2010, there were two viable and secure subpopulations—at Tenasillahe Island and along the mainland shoreline in Washington. In a fall 2009 survey, biologists found over 600 Columbian White-tailed deer scattered across lower river habitats. However, a third secure subpopulation has not yet been achieved.

The plan is to continue to move deer to upriver islands and habitats to help get them out of the floodplain. Flooding, habitat changes brought on by development, invasive species, and predation by coyotes are the primary threats to the deer population.

Columbia River Threatened and Endangered Species

Chinook Salmon

Lower Columbia River Chinook Salmon
Upper Columbia River Spring-Run
Chinook Salmon
Snake River Spring/Summer
Chinook Salmon
Snake River Fall Chinook Salmon
Upper Willamette River
Chinook Salmon

Chum Salmon

Columbia River Chum Salmon

Coho Salmon

Lower Columbia River Coho Salmon

Sockeye Salmon

Snake River Sockeye Salmon

Steelhead

Lower Columbia River Steelhead Middle Columbia River Steelhead Upper Columbia River Steelhead Snake River Steelhead Upper Willamette River Steelhead

Other marine species that occur in the lower river and/or plume

Eulachon/Columbia River Smelt
North American Green Sturgeon
Leatherback Sea Turtle
Loggerhead Sea Turtle
Green Sea Turtle
Olive Ridley Sea Turtle
Southern Resident Killer Whale
Humpback Whale
Blue Whale
Sperm Whale

Terrestrial and freshwater animal species that occur in the lower river and floodplain

Oregon Silverspot Butterfly

Oregon Chub
California Condor
Columbian White-Tailed Deer,
Columbia River DPS
Marbled Murrelet, CA, OR, WA
Southern Sea Otter (historic range)
Northern Spotted Owl
Western Snowy Pacific Plover,
Coastal Population
Bull Trout
Cutthroat Trout

Plants

Bradshaw's Desert-Parsley Golden Paintbrush Kincaid's Lupine Nelson's Checker-mallow Water Howellia Willamette Daisy





he Estuary Partnership was established in 1995 by the governors of Washington and Oregon and the US EPA to provide a coordinated, regional voice to improve ecological conditions of the lower river. Using a watershed ecosystem based approach, the Estuary Partnership works across political boundaries with 28 cities, nine counties, 38 school districts and the states of Oregon and Washington over an area that stretches 146 miles from Bonneville Dam to the Pacific Ocean. It is the lead two-state entity working in partnership with the private sector and government agencies focused on the ecosystem.

The Estuary Partnership is one of the 28 estuaries in the nation designated an "Estuary of National Significance." The National Estuary Program was authorized in the 1987 Clean Water Act and is administered by the US EPA.

Mission

The mission of the Estuary Partnership is to preserve and enhance the water quality of the estuary to support its biological and human communities.

Guiding Principle

The health of the river will not significantly improve if new problems continually emerge even as old ones are solved.

Goals

- Protect the ecosystem and species restore 19,000 acres of wetlands and habitat by 2014 and promote improvements in stormwater management.
- Reduce toxic and conventional pollution conduct long-term monitoring and work with partners to eliminate persistent bioaccumulative toxics, bring water bodies up to water quality standards, reduce hydrocarbon and heavy metal discharges and reduce bacterial contamination.
- Provide information about the river to a range of audiences provide applied learning programs to children and adults and build federal, tribal, state, local, public and private coordination.

Comprehensive Conservation and Management Plan

As a National Estuary Program, the first task of the Estuary Partnership was to convene local partners, stakeholders and citizens to assess the problems in the estuary and define a set of science based actions to address those problems. That action plan, the Comprehensive Conservation and Management Plan, was completed in 1999, and implementation began immediately. The Management Plan sets a course for the next 25 years and defines 43 actions with specific environmental goals and objectives that address the priority issues facing the lower Columbia River.

Board of Directors 2010

RICK APPLEGATE, CITIZEN

JANE BACCHIERI, (CHAIR) CITIZEN

Tom Byler, Oregon Watershed Enhancement Board

Mike Carrier, Office of Oregon Governor Kulongoski

STEVE HARVEY, (VICE CHAIR) COWLITZ
WAHKIAKUM COUNCIL OF GOVERNMENTS

BILL HUTCHISON, Esq., ROBERTS KAPLAN LLP

DAVID JUDD, CITIZEN

Paul Lumley, Columbia River Inter Tribal Fish Commission

MARGARET MAGRUDER,
AGRICULTURAL COMMUNITY

Dean Marriott, City of Portland Bureau of Environmental Services

Bob Nichols, Office of Washington Governor Gregoire

ILOBA ODUM, WASHINGTON DEPARTMENT OF ECOLOGY

DICK PEDERSEN, OREGON DEPARTMENT OF ENVIRONMENTAL QUALITY

DIANNE PERRY, OREGON & WASHINGTON SPONSOR PORTS

Donna Quinn, Cannery Pier Hotel

Jeff Smith, Smith Root, Inc. $\,$

KATHRYN VAN NATTA, NORTHWEST PULP AND PAPER

REED WAITE, CITIZEN

Ex Officio:

Yvonne Vallette & Mary Lou Soscia, US Environmental Protection Agency

CATHY TORTORICI & PATTY DORNBUSCH, NATIONAL MARINE FISHERIES SERVICE

KEVIN BRICE, US ARMY CORPS OF ENGINEERS

Greg Fuhrer, US Geological Survey

Debrah Marriott, Estuary Partnership

Honorary Board Members

THE HONORABLE DEB WALLACE, WASHINGTON HOUSE OF REPRESENTATIVES

THE HONORABLE BRAD WITT,
OREGON HOUSE OF REPRESENTATIVES

THE HONORABLE JACKIE DINGFELDER, OREGON SENATE

Staff

DEBRAH MARRIOTT, EXECUTIVE DIRECTOR

CHRIS HATHAWAY, DIRECTOR OF
STEWARDSHIP AND TECHNICAL PROGRAMS
(DEPUTY DIRECTOR)

Pam Andrews, Assistant to the Director

Tom Argent, Finance Manager

SANGEETA SHARMA, ACCOUNTING SPECIALIST

Maggie Jones, Communication and Development Specialist

Laura O'Keefe,

Communication and

Development Specialist

WINDY HOVEY, COMMUNICATION AND DEVELOPMENT ASSISTANT

Jennie Klein, Stewardship Programs Manager

Josh Holcomb, Education Coordinator

McKenzie Miller, Environmental Educator

Annie Kleffner, Environmental Educator

KATIE JACOBSON, ENVIRONMENTAL EDUCATOR

SEAN SWEENEY, SEASONAL ENVIRONMENTAL EDUCATOR

Samantha Johnson, Seasonal Environmental Educator

CATHERINE CORBETT, TECHNICAL PROGRAMS MANAGER

Evan Haas, Habitat Restoration Coordinator

KEITH MARCOE, GIS & DATA COORDINATOR

CHRIS COLLINS, HABITAT SPECIALIST

BILL BENNETT, HABITAT RESTORATION COORDINATOR

Watershed Coordinator, vacant
Monitoring Coordinator, vacant



Warrior Rock Lighthouse, Sauvie Island

noto: Neil Schulr

The Power of Partnership

The Estuary Partnership includes 24 Board of Director members, 22 staff, 40+ Science Work Group members, 125 regional scientists, 110 community leaders, 1200 teachers, 120,000 students, a dozen technical experts, multiple universities, and thousands of citizens.

While many things have changed since 2005, the Estuary Partnership's essential purpose and mission have not. Our leadership and advocacy for the river are critical to secure funds for the region and ensure that these resources are strategically invested in our partners to advance on-the-ground projects and scientific goals. We are facilitating innovative approaches, enhancing collaboration, and advancing the latest scientific information for the region.

To get results, it takes a lot of great partners. The progress we are making to improve the estuary is because of the investments of many organizations, agencies, foundations, corporations and individuals. The Estuary Partnership is supported by the US EPA National Estuary Program and the states of Oregon and Washington. We have received significant funds from the Northwest Power and Conservation Council, Bonneville Power Administration and NOAA Community-based Restoration program and many grants from other local, state and federal agencies.

Over half of the funding for stewardship and environmental education programs comes from the generous support of individuals, corporations and private foundations. REI has been a lead supporter of our stewardship progress since 2002.

Along with these investments, the Army Corps of Engineers has invested several million dollars in habitat restoration projects that target the goals of our Management Plan. Further progress is being made by the states of Oregon and Washington who are investing in species recovery and toxics reduction.

The Columbia Land Trust, Columbia River Estuary Study Task Force, the Oregon Watershed Enhancement Board, the Washington Department of Ecology and the Washington Lower Columbia Fish Recovery Board are major partners in lower river restoration efforts. Dozens of watershed councils, local governments and conservation organizations are improving conditions in the lower river. The Estuary Partnership relies on regional experts through collaborations and contracts to assist with scientific work. Key partners include PNNL, USGS, NOAA and the University of Washington. The Estuary Partnership Science Work Group guides Estuary Partnership technical programs, bringing a wide range of expertise to our efforts.

All of this makes our work possible and defines us as a National Estuary Program.

We thank the members of the US Congress representing Oregon and Washington, and the Oregon and Washington State Legislatures for their leadership for the Columbia River and their support of the Lower Columbia River Estuary Partnership.

CAROL FENSTEMACHER

Program Funders

U.S. ENVIRONMENTAL PROTECTION AGENCY STATE OF OREGON
STATE OF WASHINGTON

Project Supporters

CAMAS-WASHOUGAL COMMUNITY CHEST CITY OF PORTLAND, BUREAU OF ENVIRONMENTAL SERVICES

EAST MULTNOMAH SOIL AND WATER
CONSERVATION DISTRICT
METRO REGIONAL GOVERNMENT
NATIONAL FISH AND WILDLIFE FOUNDATION
NATIONAL OCEANIC & ATMOSPHERIC

Administration
New Belgium Brewing Company
Northwest Power and Conservation
Council / Bonneville Power

Administration
Oregon Community Foundation
Oregon Department of Environmental

QUALITY
OREGON STATE MARINE BOARD
OREGON WATERSHED ENHANCEMENT BOARD

THE SIERRA CLUB FOUNDATION
U.S. ENVIRONMENTAL PROTECTION AGENCY
U.S. FISH AND WILDLIFE SERVICE

Corporate Contributors

AMEC, INC. ANCHOR ENVIRONMENTAL BANK OF THE CASCADES Brown and Caldwell CASCADE DESIGN CITY OF PORTLAND, BUREAU OF Environmental Services CAROLLO ENGINEERS CH₂M HILL **CMTS** COLUMBIA STATE BANK Crane and Merseth DAVID EVANS AND ASSOCIATES, INC. DEACON CHARITABLE FOUNDATION EnviroIssues EPSON PORTLAND, INC. ETEC, LLC. GEORGIA-PACIFIC CAMAS MILL HDR Engineering JACOBS ASSOCIATES

KIEWIT – BILFINGER BERGER
MWH GLOBAL, INC.
MURRAY, SMITH & ASSOCIATES, INC.
NW GROCERY ASSOCIATION
NW NATURAL
OTAK, INC.
PACIFIC SOURCE HEALTH PLANS
PARAMETRIX
PARSONS BRINCKERHOFF
PLAID PANTRIES
PORT OF PORTLAND
PORTLAND GENERAL ELECTRIC
ROBERTS KAPLAN, LLC
SMITH-ROOT, INC.

Individual Contributors

WINKLER DEVELOPMENT

WHOLE FOODS

CHARITY ADOLE RICK APPLEGATE & BESS WONG EMILY AUERBACH JANE BACCHIERI ANTHONY BARBER Nikki Bennett IACOUL BISHOP Brandon Blake KAREY AND GARY BOCK PATTY BOYDEN Angela Brown Bob Brown Jonathan Brown & Jan Betz MARC BROWN SHIELA BROWN Cynthia Bye TIM CARRIER KATHERINE CHENEY Leandra Cleveland MICHAEL COE

SHIELA BROWN
CYNTHIA BYE
TIM CARRIER
KATHERINE CHENEY
LEANDRA CLEVELAND
MICHAEL COE
DARYL COLE
LARRY AND BETHANY COTTON
KIM COX
SEAN DARCY
JON DASLER
JILL DAVIS
SEBASTIAN DEGENS
KATHY DIETRICH
JOHN AND JULIE DIXON
BRUCE DOBBS AND AMY LEE
PATTY DORNBUSCH
CARL DUGGER AND JANET MATHEWS
JONATHAN DUSLER BLAINE EBBERTS
CHRISTINE ESTEP

JENNIFER FORAN GREG AND MARY FUHRER Sarah Goodnough ANI GRAVES TANYA GRAY Steve and Lynn Greenwood RUSTY GRIFFIN EVERETT GUPTON CAROLYN HAAS JOHN HAIDE STEVE HARVEY TIM HAVENS MIKE AND CARRIE HENDRICKS GRETCHEN HONAN RON AND KATHY HORRES RANDY AND CINDY HUDSON WILLIAM AND BARR HUTCHISON Dr. Baddia Jabbour RUTH JENKINS KIT AND AMY JOHNSON DAVID AND MAGGIE JONES DAVID JUDD AND KATHRYN FITCH SAL KADRI IOHN KELLY IONATHAN KREITLER KEN AND TERESA KUBO IIM AND CAMILLA LENHART BONNIE AND GALE LONG TED AND TRACY LUNDIN STEVE MADER MARGARET MAGRUDER DIANE MARCOE DEBRAH AND DEAN MARRIOTT ROBERT MARRIOTT Susan Marxer RICHARD MAUGHAN LEE AND MARILEE MICHELS IODY MCLEOD LINDA MENG Davis and Judy Moriuchi ANDY MORROW

ANN MARIE NAVA

DAWN NILSON

Joanna Ogintz

GARY PARKER

KATY PARRISH

JOHN PAULSON

MARCIA OHLEMILLER

IIM AND LAURA O'KEEFE

REV. ERVIN OVERLUND

JUDY NYS

LISA NIKUNEN AND STEVE ADAMS

PATRICK PRENDERGAST Doug and Marie Putnam Donna Quinn LuLu Ouinn DAVID RANKIN MARVEITA REDDING JOE REIDY JEFF ROGERS Ron Ross ZARI SANTNER TOM AND NANCY SCHAUMBERG Donna Schramm MIKE SCHWARTZ Charles Schweigert Donna Silverberg JENNIFER SIMS MINDY SMITH ANGELLE SOANS MARY LOU SOSCIA AND DUANE MECHAM MARK SMITH JOAN SNYDER LOUISE SOLLIDAY AND TOM SHAFER MARK STAUFFER GERRY AND JANELLE ST. PIERRE KAREN STREETER GRAEME TAYLOR KATHLEEN TIBBETS Don and Robin Tjostolvson CATHY TORTORICI AND BOY ROCERS CHUCK AND MARDY TREMBLAY RICH & MARY ANNE ULRING YVONNE VALLETTE AND BILL KIRCHNER KATHRYN VAN NATTA AND ROGER BARNHURST IOHN VAN STAVEREN BEN VIEHOFF John Volkman TINA AND REED WAITE IAY WATSON PATRICK WHEARY $Sharon\ Whitehall$ CHARLES WIGGINS LISA AND BRANT WILLIAMS MARIE WISE CLAUDIA ZAHORCAK ROGER ZANDER

CHRISTI PAYNE

MIRA PETERSON

MIKE PITNER

DICK AND JENNY PEDERSEN

REUBEN AND JERI PLANTICO

KATHY WENTZ PHELPS

What is an estuary?

Estuaries are where rivers flow into the sea, and fresh water mixes with ocean tides. They feature shallow wetlands, mud flats, streams and protected bays critical to coastal environments. In this unique area, life-giving nutrients from the land and sea combine to support a rich abundance of plants and animals. The estuary is a critical transition zone that maintains water quality, minimizes damaging floods, nurtures fish and wildlife, and provides beautiful recreation areas for us all.



2006 Walter Siegmund

www.lcrep.org

JLA PUBLIC INVOLVEMENT



Inside: Assessing Trends in the Lower Columbia River

2010 Report on the Estuary

From the Executive Director

the lower Columbia River
NEP was created, we were
cautioned that Washington State
looked north to the Puget Sound and
Oregon State looked south to the
Willamette Valley. The states have
made significant investment in those
and other water bodies since then,
even through tough economic times.
Washingtonians and Oregonians
knew investing in healthy waters was
good for the ecosystem, good for our
economy and good for our kids.

The States, US EPA and Congress, the NWPCC/BPA, NOAA, foundations, corporations and individuals have invested millions in the lower river through the Estuary Partnership. We have created a network of partners and defined unified approaches. USGS, NOAA, and EPA have done several one-time studies. Municipalities, conservation organizations,

watershed councils throughout the study area are doing their share.

Today, as a region we can pause to celebrate the 16,235 acres restored since 1999 and the new science and strategic approaches to restoration. We can celebrate our work providing 123,000 student and adult learning experiences that meet state requirements. We can celebrate

that three years of toxics monitoring done at six sites, testing for new contaminants for the first time.

For all the successes
we have gone about as
far as we can without
expanded investment
on the mainstem
Columbia. There is no
sustained monitoring of
contaminants, no focused
toxic reduction activities.

Contaminants threaten species health, contaminate the habitat we are restoring, affect human consumption of fish and threaten our economy.

The cost of a healthy river is high.
The problems have occurred over a
long time and our responses need to
recognize ecologic time. If we are to

be good stewards, our investments must be sustained and substantial.

Our businesses need it—farmers, shippers, ports, fishers—our ecosystem and the fish need it. More than anything, our kids need it.

Nelisah Marriet

	GRADE 2005	GRADE 2010	COMMENTS
INDICATOR Water Quality: Are pollutant levels in the lower Columbia River increasing or decreasing?	Ş	С	Legacy contaminants, including DDT and PCBs, persist in the environment. New contaminants including PBDEs are emerging. Additional monitoring is needed to identify contaminant sources and changes over time. Lack of contaminant sources and changes over time lack of investment is delaying contaminant reduction and cleanup-
Land Use: Do our land use decisions protect lower Columbia River water quality?	С	C+	With more people came more roads, roofs, parking lots and other impervious surfaces. The more impervious surface, the more potential runoff of contaminates into water bodies. Innovative stormwater management features that contaminates for development on water quality have increased.
Stewardship: Has the Estuary Partnership provided citizens with opportunities to learn about the lower Columbia River?	А	А	Between 2005 and 2010 the Estuary Partmership Stewardship program increased emphasis on outdoor applied learning. Since 2005, we have provided 84,500 youth and adult learning experiences, an increase of 46% from 2005.
Habitat: Are we gaining or losing habitat in the! Columbia River?	ower C	В	Restoration partners restored 16,235 acres of habitat, meeting the Estuary Partnership Management Plan restoration goal for 2010; a major accomplishment yet less than half of what has been lost since settlement. The next level of restoratio is more challenging. We are not tracking habitat loss. Today, thirty-two species of plants, fish and wildlife that