Navajo Abandoned Uranium Mine

Site Screen Report

This form is for use at the site of abandoned uranium mines (AUM) located on Navajo Nation lands. Applicable sites include all mine and mine features that have or have not undergone reclamation by the Navajo Abandoned Mine Lands Reclamation Program, including features, adits, pits and waste piles. Applicable sites also include all AUM sites listed in the USEPA CERCLIS database, all sites listed in the 2008 AUM GIS Report issued by USACOE and USEPA, all AUM sites on allotment lands associated with the Navajo Nation, and any and all AUM sites not listed in any database located on Navajo lands. Reconnaissance of any sites located on lands adjacent to Navajo lands that may be impacting Navajo lands will need to be coordinated with the authorities appropriate to those lands.

The purpose of the form is to ascertain the status and location of the identified AUM site, and record all immediate site information associated with the mine site. Decisions and recommendations on what additional steps are needed will be provided on a separate document.

NA-0504 AUM Site

Navajo AUM Northern Region

Prepared by:

Weston Solutions, Inc.

Contract: W91238-06-F-0083

12767.063.496.1111

August 2010

Part I **Site Identification, Location and Status** Site Names and ID numbers as applicable Mine ID: 216 Map ID: N93 **CERCLIS:** NNN000908996 Navajo Abandoned Mine Land Reclamation Program: NA-0504 Local name / Aliases: None **Chapter and local area:** Sweetwater Chapter **County:** Apache State: Arizona **Lat/Long:** 36.858696105 N / -109.451061066 W Nearby road and highway: Highway 160 Local Post Office: Teec Nos Pos Surface Land Status: check one or more and provide ownership and contact information below **Tribal Trust Land Public lands Private Tribal Fee Land Bureau of Land Mgmt Allotment** State Fee land **Subsurface Mineral Rights:** No information on subsurface mineral rights ownership was found in the EPA/AUM Database. **Claim and operator information:** The mine site surface land status is classified as Tribal Trust Land. No other historical ownership / lease information was identified in the EPA/AUM database. Number of residential structures within 200 feet of mine: None

Estimated volume of mine waste onsite: 185 yd³

Part II Summary of radiological readings

Highest gamma radiation measurement:

13,615 counts per minute (cpm)

Describe any other radiological measurements:

A total of 1,075 gamma radiation measurements were collected from the mine site, ranging from 7,114 cpm to 13,615 cpm. Measurements collected in the vicinity of the waste debris were found at levels ranging from approximately 10,000 cpm to 15,000 cpm. The measurements are represented in Figures 1 and 2.

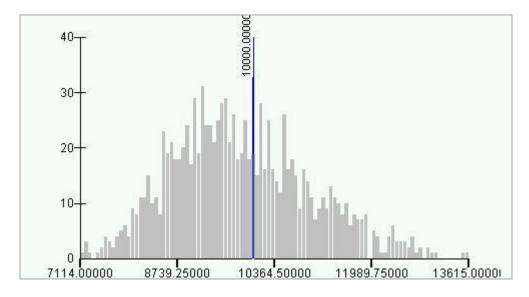
Background Locations

Average background = 7,491 cpm

#1 7,491 cpm

Distribution Chart and Statistics:

The following chart and statistics were generated by ESRI ArcGIS 9.3.1, and show the general distribution of the site gamma radiation measurements. The horizontal X axis represents the gamma radiation reading levels in cpm (lowest levels to the left). The vertical Y axis represents the frequency of each gamma radiation level.



 Count:
 1075

 Minimum:
 7114,00000

 Maximum:
 13615,00000

 Sum:
 10538806,00000

 Mean:
 9803,54047

 Median:
 9680,00000

 Standard Deviation:
 1156,03642

Part III Status of Reclamation and Mine Waste

The following information was obtained from the Navajo Abandoned Mine Land Reclamation Program (NAMLRP) Point Features Database:

NAMLRP Status of the mine site: Reclaimed: Yes Waste Pile onsite: Yes

NAMLRP Project Number: NA-0504

NAMLRP Mine features: 2 Portals

The following information was obtained from field observations collected during the 2010 site screening:

Provide description and status of all mine sites and features at site. Include all waste piles, adits, pits and other features, and indicate whether they are open, closed, covered, capped, buried or unreclaimed. Indicate approximate size, shape and extent, including description of any reclamation caps. Note condition of all caps.

Observed	reclamation	work and	ctatuc
COUNCI VCU	i tuainauvii	wui k anu	Status.

Adits

None

Waste Piles

Rock pile at base of cliff 20'x50'x5'

Pits

None

Shafts

None

Other Debris and Mine Features

None

Part IV

Site observations and Environs

Observed Structures: list number of and describe human habitation status of structures at the following distances from mine:

0 to 200 feet: None

200 feet to 0.25 mile: None

Observed Public or commercial structure: list and describe all schools, clinics, Chapter Houses, places of business and any other structure used by members of the community at the following distances:

0 to 200 feet: None

200 feet to 0.25 mile: None

Levels measured around the perimeter(s) of the identified structure(s):

None

Observed water sources: list the number and type of wells and surface water sources that are potentially used for human consumption at the following distances from the mine:

0 to 0.25 miles: None

0.25 miles to 4 miles: None

Sensitive environments: note and describe all sensitive environments located within visible range of the mine site, including: wetlands, endangered species, habitats and approximate locations of sites that may be under protection of the government of the Navajo Nation.

None

Known Site History: include information from interviews with Chapter officials and residents. Note information on mine ownership, type of mining operation, period of operation, known amount of production, and any other information as provided.

NA-0504 mine consists of an area of 10,562.73 m². The mine was not identified as ever being operational. No other historical information or any additional ownership / lease information was identified in the EPA/AUM database.

Part V Response Action Summary

Site Name(s): NA-0504 **Chapter:** Sweetwater

Decision Criteria

Is there an unreclaimed waste pile at the site? Yes

At what distance from the waste pile is the nearest residential structure located? None

At what distances from the waste pile are there potential drinking water sources? None

Is there a reclamation cap or sealed adit in place at the site? No

Is the cap/seal functionally intact? None

Is the cap/seal sufficiently degraded to create a concern about releases? None

At what distance from the cap/seal is the nearest domestic structure located? None

At what distance from the cap/seal is the nearest domestic drinking water source? None

Summary of emergency response factors

None

Summary hazard ranking system factors

None

Summary of reclamation factors

Unreclaimed waste rock

Part VI Photos



Photo 1. NA-0504 site


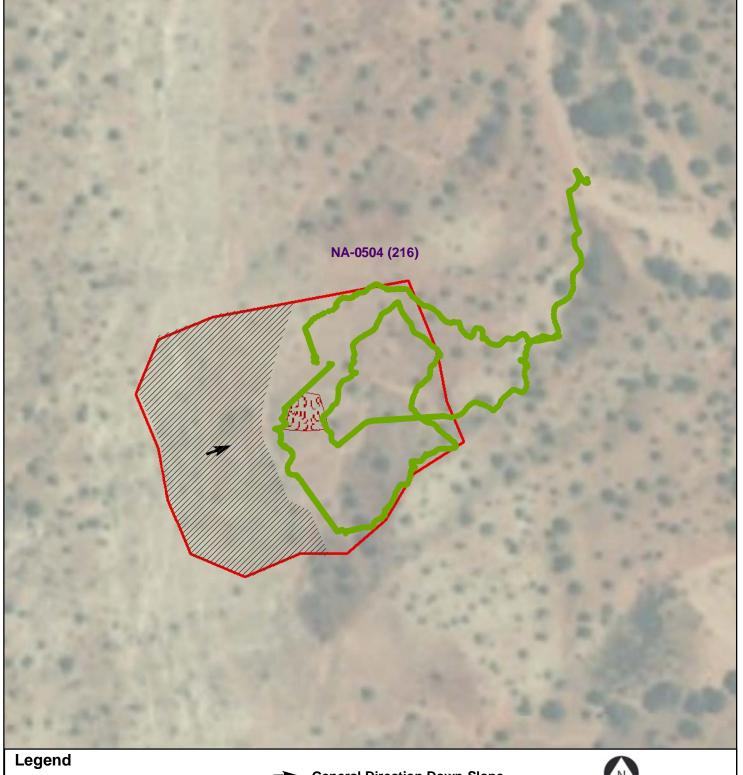


Photo 2. NA-0504 site, waste pile

Part VII Contacts Reports and Information

Name: <u>Stanley Edison (928) 871-6861</u>	
Eugene Esplain (928) 871-7331	
Title or official role (if any) Navajo EPA Superfund Program	
Address PO Box 2946, Window Rock, AZ 86515	
Information provided <u>Lead Regulatory Agency</u>	
Name	
Title or official role (if any)	
Telephone number	
-	
Information provided	
Name	
Name Title or official role (if any)	
Title or official role (if any)	
Title or official role (if any) Telephone number	
Title or official role (if any) Telephone number	
Title or official role (if any) Telephone number Information provided	
Title or official role (if any) Telephone number Information provided Name	

Figure 1 - Gamma Radiation Measurements, Above Two Times Background NA-0504 (216)
Sweetwater Chapter, Navajo Nation

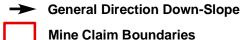


Gamma Radiation Measurements

- < 2X Backgound</p>
- > 2X Background

Gamma survey conducted 06/2010 Measured as counts per minute (cpm)

Average background = 7,491 cpm

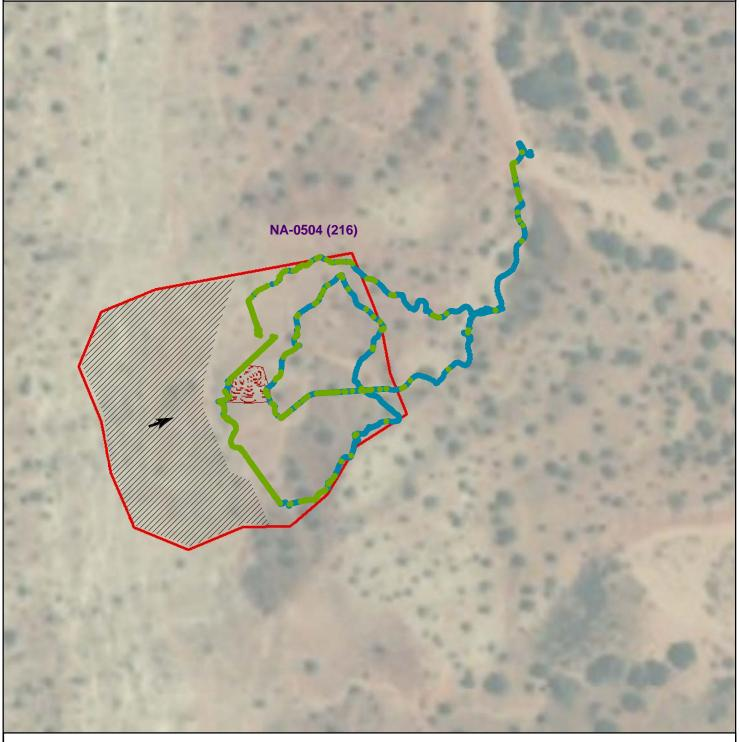


Observed Waste Pile

Inaccessible due to steep grades



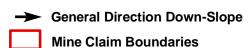
Figure 2 - Gamma Radiation Measurements NA-0504 (216) Sweetwater Chapter, Navajo Nation



Legend

Gamma Radiation Measurements

- 0 10,000
- 10,000 15,000
- 15,000 20,000
- 20,000 50,000
- 50,000 100,000
- > 100,000



Observed Waste Pile

Inaccessible due to steep grades

Gamma survey conducted 06/2010 Measured as counts per minute (cpm)

Average background 7,491 cpm

