# Navajo Abandoned Uranium Mine

# **Site Screen Report**

This form is for use at the site of abandoned uranium mines (AUM) located on Navajo Nation lands. Applicable sites include all mine and mine features that have or have not undergone reclamation by the Navajo Abandoned Mine Lands Reclamation Program, including features, adits, pits and waste piles. Applicable sites also include all AUM sites listed in the USEPA CERCLIS database, all sites listed in the 2008 AUM GIS Report issued by USACOE and USEPA, all AUM sites on allotment lands associated with the Navajo Nation, and any and all AUM sites not listed in any database located on Navajo lands. Reconnaissance of any sites located on lands adjacent to Navajo lands that may be impacting Navajo lands will need to be coordinated with the authorities appropriate to those lands.

The purpose of the form is to ascertain the status and location of the identified AUM site, and record all immediate site information associated with the mine site. Decisions and recommendations on what additional steps are needed will be provided on a separate document.

# Paul Huskie No. 20 AUM Site

Navajo AUM Western Region

Prepared by:

Weston Solutions, Inc.

Contract: W91238-06-F-0083

12767.063.599.1111

January 2011

Part I	Site Identification, Location and Status					
Site Names and ID numbers as applicable						
Mine ID:	383					
Map ID:	W68					
CERCLIS:	NNN000909104					
Navajo Abandoned Mine Land Reclamation Program: None						
Local name / Aliases: Paul Huskie #20; Paul Huskie #1; Paul Huskie No. 1						
Chapter and local area: Cameron Chapter						
County: Coconino State: Arizona						
<b>Lat/Long:</b> 35.7974697924 N / -111.411841263 W						
Nearby road	and highway:	Highway 89	<b>Local Post Off</b>	fice: Cameror	n, AZ	
Surface Land Status: check one or more and provide ownership and contact information below						
Tribal Trust I Private Bureau of La State			Public lands Tribal Fee Lan Allotment Fee land	nd		
Subsurface Mineral Rights:						
No information on subsurface mineral rights ownership was found in the EPA/AUM Database.						
Claim and op	erator inform	ation:				
The mine site surface land status is classified as Tribal Trust Land. Historical documents showed the operator of the mine as the Domino Mining Company in 1959. No additional ownership / lease information was identified in the EPA/AUM database.						

Number of residential structures within 200 feet of mine: None

Estimated volume of mine waste onsite: None

# Part II Summary of radiological readings

# **Highest gamma radiation measurement:**

247,089 counts per minute (cpm)

### Describe any other radiological measurements:

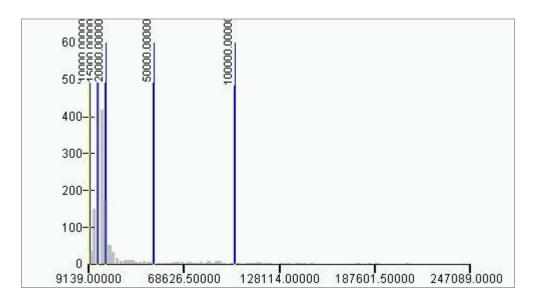
A total of 1,648 gamma radiation measurements were collected from the mine site, ranging from 9,139 cpm to 247,089 cpm. The measurements collected at an isolated pile of petrified wood were found at a maximum level of approximately 250,000 cpm. The measurements are represented in Figures 1 and 2.

**Background Readings:** 14,140 cpm

**Background Average:** 14,140 cpm

### **Distribution Chart and Statistics:**

The following chart and statistics were generated by ESRI ArcGIS 9.3.1, and show the general distribution of the site gamma radiation measurements. The horizontal X axis represents the gamma radiation reading levels in cpm (lowest levels to the left). The vertical Y axis represents the frequency of each gamma radiation level.



 Count:
 1648

 Minimum:
 9139,00000

 Maximum:
 247089,00000

 Sum:
 43749547,00000

 Mean:
 26547,05522

 Median:
 16742,00000

 Standard Deviation:
 31008,04334

#### Part III Status of Reclamation and Mine Waste

The following information was obtained from the Navajo Abandoned Mine Land Reclamation Program (NAMLRP) Point Features Database:

NAMLRP Status of the mine site: Reclaimed: No Waste Pile onsite: No

**NAMLRP Project Number:** None

**NAMLRP Mine features:** 1 Rim Strip / Pit

The following information was obtained from field observations collected during the 2010 site screening:

Provide description and status of all mine sites and features at site. Include all waste piles, adits, pits and other features, and indicate whether they are open, closed, covered, capped, buried or unreclaimed. Indicate approximate size, shape and extent, including description of any reclamation caps. Note condition of all caps.

Observed reclamation work and status
--------------------------------------

#### **Adits**

None

#### **Waste Piles**

None

#### **Pits**

None

#### Shafts

None

#### **Other Debris and Mine Features**

Pile of petrified wood

#### Part IV

#### **Site observations and Environs**

Observed Structures: list number of and describe human habitation status of structures at the following distances from mine:

**0 to 200 feet:** None

200 feet to 0.25 mile: None

Observed Public or commercial structure: list and describe all schools, clinics, Chapter Houses, places of business and any other structure used by members of the community at the following distances:

0 to 200 feet: None

200 feet to 0.25 mile: None

Levels measured around the perimeter(s) of the identified structure(s):

None

Observed water sources: list the number and type of wells and surface water sources that are potentially used for human consumption at the following distances from the mine:

**0 to 0.25 miles:** Berm created to trap water, presumably for livestock, currently dry

**0.25 miles to 4 miles:** Windmill Well approximately 2 mi SE of the site; Little Colorado River Basin approximately 4 mi E of the site

Sensitive environments: note and describe all sensitive environments located within visible range of the mine site, including: wetlands, endangered species, habitats and approximate locations of sites that may be under protection of the government of the Navajo Nation.

None observed

Known Site History: include information from interviews with Chapter officials and residents. Note information on mine ownership, type of mining operation, period of operation, known amount of production, and any other information as provided.

Paul Huskie No. 20 mine consists of an area of 11,657.57 m<sup>2</sup>. The mine was identified as being operational in 1959. Historical documents showed the operator of the mine as the Domino Mining Company in 1959. While operational, the mine had a total production volume of 23 tons. No other historical information or any additional ownership / lease information was identified in the EPA/AUM database.

# Part V Response Action Summary

# **Summary of Evaluation Factors:**

# Accessibility:

Was the mine easily accessible to potential human activity? Yes

# Radiological Measurements:

Were any gamma radiation measurements collected at the mine greater than two times the site-specific background levels?

Yes

#### Waste Piles:

Were any unreclaimed waste piles observed at the mine with gamma radiation measurements greater than two times the site-specific background levels? No

#### Structures:

Were any structures observed within 200 feet of the mine? No

# Potential Drinking Water Sources:

Were any potential drinking water sources observed within 4 miles of the mine? Yes

#### Reclamation:

Was the mine reported to be previously reclaimed, or did the mine appear to be reclaimed?

No

# Part VI Photos



Photo 1. Paul Huskie No. 20 mine site



Photo 2. Paul Huskie No. 20 mine site, petrified wood with elevated gamma readings



Photo 3. Paul Huskie No. 20 mine site, area of elevated gamma readings

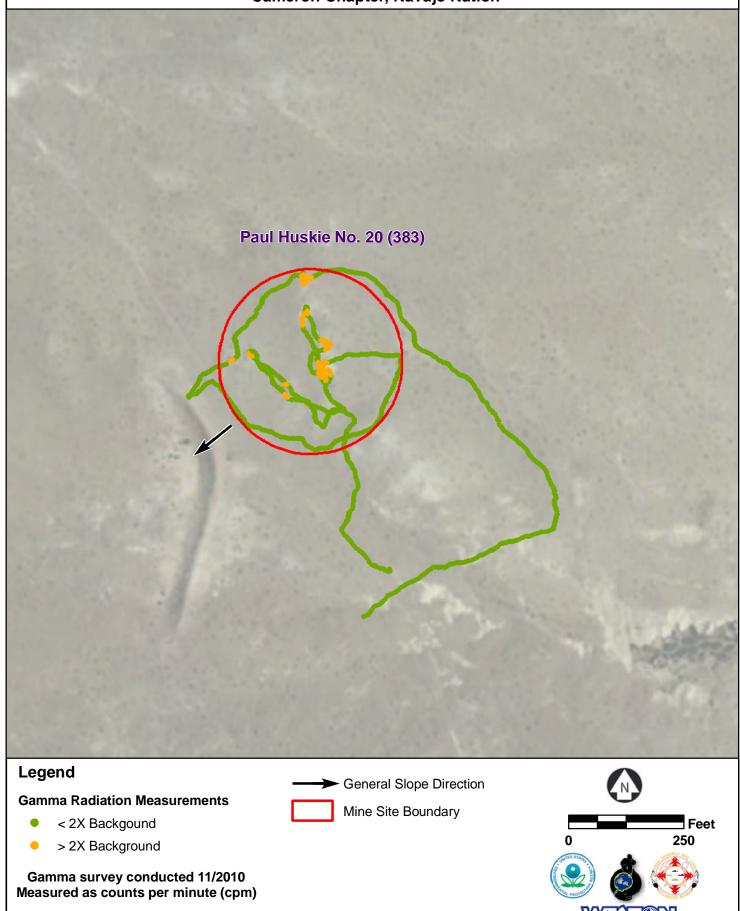
Name:

# Part VII Contacts Reports and Information

Stanley Edison (928) 871-6861

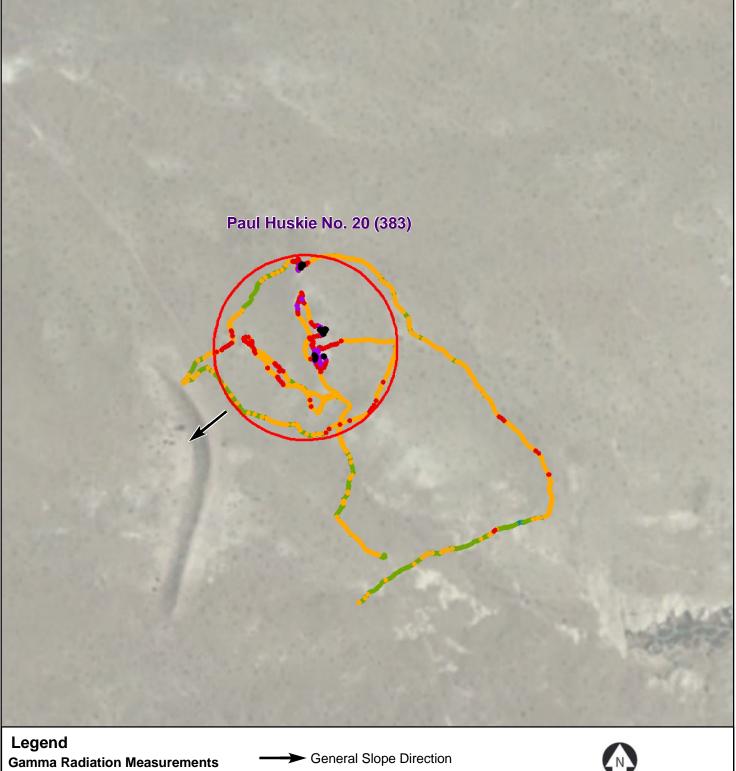
Eugene Esplain (928) 871-7331						
Title or official role (if any) Navajo EPA Superfund Program						
AddressPO Box 2946, Window Rock, AZ 86515						
Information provided <u>Lead Regulatory Agency</u>						
Name						
Title or official role (if any)						
Address						
Telephone number						
Information provided						
Name						
Title or official role (if any)	_					
Telephone number						
Information provided						
Name						
Title or official role (if any)	_					
Telephone number	_					
Information provided						

Figure 1 - Gamma Radiation Measurements, Above Two Times Background
Paul Huskie No. 20 (383)
Cameron Chapter, Navajo Nation

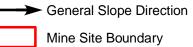


Average background 14,140 cpm

Figure 2 - Gamma Radiation Measurements Paul Huskie No. 20 (383) Cameron Chapter, Navajo Nation



- 0 10,000
- 10,000 15,000
- 15,000 20,000
- 20,000 50,000
- 50,000 100,000
- > 100,000



Gamma survey conducted 11/2010 Measured as counts per minute (cpm)

Average background 14,140 cpm

