# Navajo Abandoned Uranium Mine

# Site Screen Report

This form is for use at the site of abandoned uranium mines (AUM) located on Navajo Nation lands. Applicable sites include all mine and mine features that have or have not undergone reclamation by the Navajo Abandoned Mine Lands Reclamation Program, including features, adits, pits and waste piles. Applicable sites also include all AUM sites listed in the USEPA CERCLIS database, all sites listed in the 2008 AUM GIS Report issued by USACOE and USEPA, all AUM sites on allotment lands associated with the Navajo Nation, and any and all AUM sites not listed in any database located on Navajo lands. Reconnaissance of any sites located on lands adjacent to Navajo lands that may be impacting Navajo lands will need to be coordinated with the authorities appropriate to those lands.

The purpose of the form is to ascertain the status and location of the identified AUM site, and record all immediate site information associated with the mine site. Decisions and recommendations on what additional steps are needed will be provided on a separate document.

Mine Name: **Mitchell Mesa**Mine ID: **703** 

Navajo AUM North Central Region

Prepared by:

Weston Solutions, Inc.

Contract: W91238-06-F-0083

20074.063.039.0020

**April 2012** 

## Part I **Site Identification, Location and Status** Site Names and ID numbers as applicable 703 **Mine ID:** Map ID: NC55 **CERCLIS:** NNN000909307 Navajo Abandoned Mine Land Reclamation Program: None Local name / Aliases: Mitchell Butte Mine; Mitchell Butte Mesa Mine Chapter and local area: Oljato State: AZ County: Navajo Lat/Long: 36.9626756618 N / -110.112235644 W **Nearby road and highway:** Indian Route 42 **Local Post Office:** Oljato, AZ Surface Land Status: check one or more and provide ownership and contact information below **Tribal Trust Land Public lands Private Tribal Fee Land Bureau of Land Mgmt Allotment** State Fee land **Subsurface Mineral Rights:** No information on subsurface mineral rights ownership was found in the EPA/AUM Database.

## Claim and operator information:

Historical documents identified the operator of the mine in 1952, 1960, and 1964 as Harry A. Binale, from 1961 to 1962 as Curtis W. Jones, in 1960 as Harry A. Binale, from 1961 to 1962 as Curtis W. Jones, and from 1965 to 1966 as Robert Shriver. No additional historical ownership / lease information was identified in the EPA / AUM database.

Number of residential structures within 200 feet of mine: None

#### Part II Summary of Radiological Readings

**Mine ID: 703** 

**Highest gamma radiation measurement:** 14,347 counts per minute (cpm)

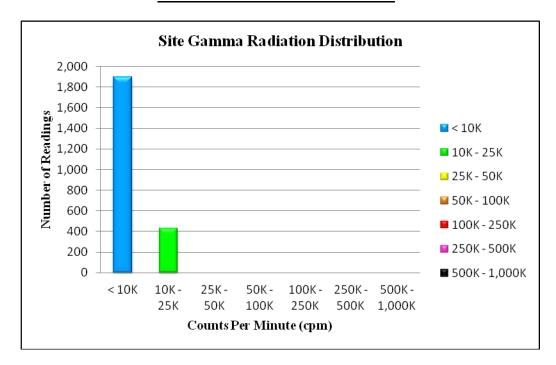
**Background Average:** 10,289 cpm **Two Times Background:** 20,578 cpm

### Describe any other radiological measurements:

A total of 2,329 gamma radiation measurements were collected from the mine site, ranging from 4,968 cpm to 14,347 cpm. The measurements are represented in Figures 1 and 2.

#### **Distribution Chart and Statistics:**

<b>Site Gamma Radiation Statistics</b>	
Number of Readings	2,329
Minimum (cpm)	4,968
Maximum (cpm)	14,347
Mean (cpm)	8,476
Median (cpm)	8,344
Standard Deviation	1,707



#### Part III Status of Reclamation and Mine Waste

**Mine ID: 703** 

The following information was obtained from the Navajo Abandoned Mine Land Reclamation Program (NAMLRP) Point Features Database:

NAMLRP Status of the mine site: Reclaimed: Unknown Waste Pile onsite: Yes

NAMLRP Project Number: None

**NAMLRP Mine features:** 1 Portal

The following information was obtained from field observations collected during the 2011 site screening:

Provide description and status of all mine sites and features at site. Include all waste piles, adits, pits and other features, and indicate whether they are open, closed, covered, capped, buried or unreclaimed. Indicate approximate size, shape and extent, including description of any reclamation caps. Note condition of all caps.

#### Observed reclamation work and status:

#### **Adits:**

None Observed

#### **Waste Piles:**

None Observed

#### Pits:

None Observed

#### **Shafts:**

None Observed

#### **Other Debris and Mine Features:**

None Observed

#### Part IV Site Observations and Environs

Observed Residential Structures (number and human habitation status of structures at the following distances from the mine site):

0 to 200 feet: None Observed

**200 feet to 0.25 mile:** 500 ft W - Wood shelter

Observed Public or Commercial Structures (schools, clinics, Chapter Houses, places of business and any other structures used by members of the community at the following distances from the mine site):

0 to 200 feet: None observed

**200 feet to 0.25 mile:** None observed

Levels measured around the perimeter(s) of the identified structure(s):

**Background Levels** 

Observed Water Sources (number and type of wells and surface water sources that are potentially used for human consumption at the following distances from the mine site):

**0 to 0.25 miles:** None Observed

**0.25 miles to 4 miles:** None Observed

Sensitive Environments (all sensitive environments located within visible range of the mine site, including: wetlands, endangered species, habitats and approximate locations of sites that may be under protection of the government of the Navajo Nation):

Site is located within Monument Valley Tribal Park

Known Site History (information from interviews with Chapter officials and residents and database review, includes: mine ownership, type of mining operation, period of operation, known amount of production, and any other information provided):

The Mitchell Mesa mine claim consists of an area of 9,100 m<sup>2</sup>. The mine was identified as being operational from 1962 to 1965. While operational, the mine had a total reported production volume of 1,764 tons. No additional historical ownership / lease information was identified in the EPA / AUM database.

#### Part V Response Action Summary

#### **Summary of Evaluation Factors:**

#### Accessibility:

Was the mine easily accessible to potential human activity? Yes

## Radiological Measurements:

Were any gamma radiation measurements collected at the mine greater than two times the site-specific background levels?

No

#### Waste Piles:

Were any unreclaimed waste piles observed at the mine with gamma radiation measurements greater than two times the site-specific background levels?  $\rm No$ 

#### Structures:

Were any structures observed within 200 feet of the mine? No

#### Potential Drinking Water Sources:


Were any potential drinking water sources observed within 4 miles of the mine? No


#### Reclamation:

Was the mine reported to be previously reclaimed, or did the mine appear to be reclaimed?


Unknown

### Part VI Photos









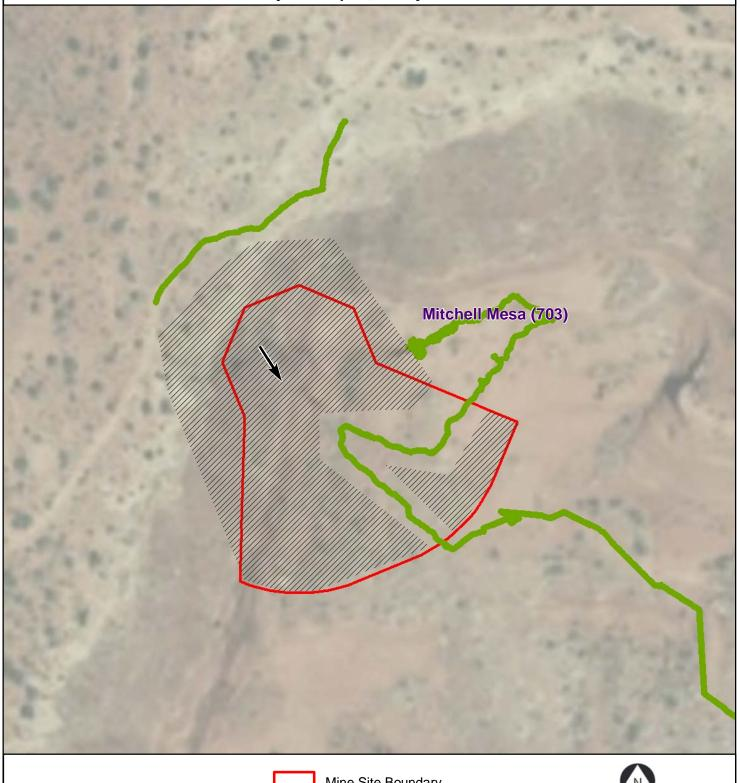


**Photo 5** Mine Site #703 – Shelter above site

## Part VII Contact Reports and Information

Name:	Eugene Esplain
Title or official role (if any):	Navajo EPA Superfund Program
Telephone number:	(928) 871-7331
Address:	PO Box 2946, Window Rock, AZ 86515
Information provided:	Lead Regulatory Agency
Name:	
Title or official role (if any):	
Telephone number:	
Address:	
Information provided:	
Name:	
Title or official role (if any):	
Telephone number:	
Address:	
Information provided:	

Figure 1 - Gamma Radiation Measurements, Above Two Times Background Mitchell Mesa (703) Oljato Chapter, Navajo Nation



#### **Gamma Radiation Measurements**

- < 2X Backgound
- > 2X Background

Measured as counts per minute (cpm)

Average background 10,289 cpm



**General Slope Direction** 

**Observed Reclamation Feature** 

Observed Waste Rock

**Observed Structure** 

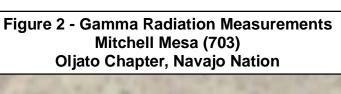


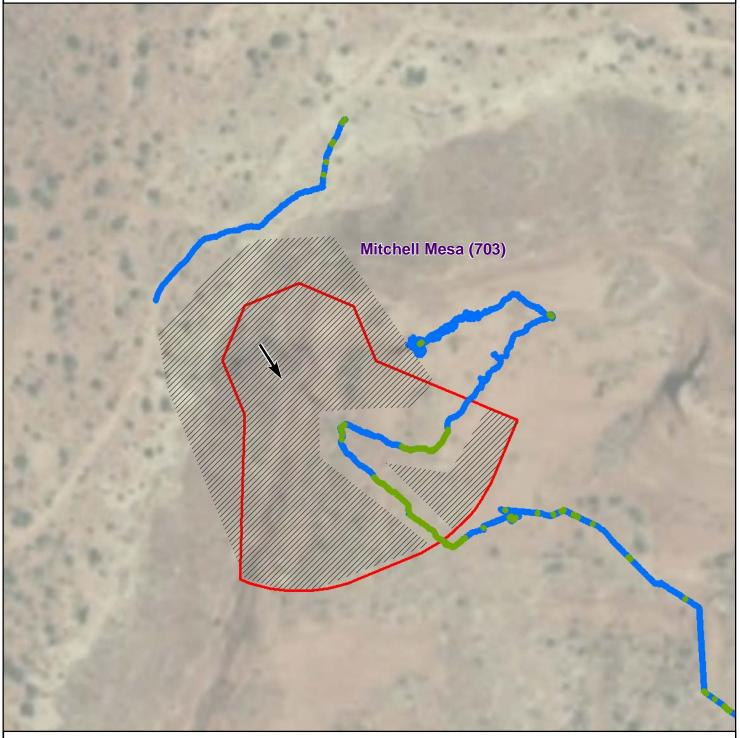




Feet







#### **Gamma Radiation Measurements**

- 0 10,000 cpm
- 10,000 25,000 cpm
- 25,000 50,000 cpm
- 50,000 100,000 cpm
- 100,000 250,000 cpm
- 250,000 500,000 cpm
- 500,000 1,000,000 cpm

Mine Site Boundary

General Slope Direction

Observed Reclamation Feature

Observed Waste Rock

Observed Structure

Observed Adit

Measured as counts per minute (cpm)



Average background 10,289 cpm