



Getting Started:ACRES Training for New Grantees



June 2019 Sanford & Chelmsford

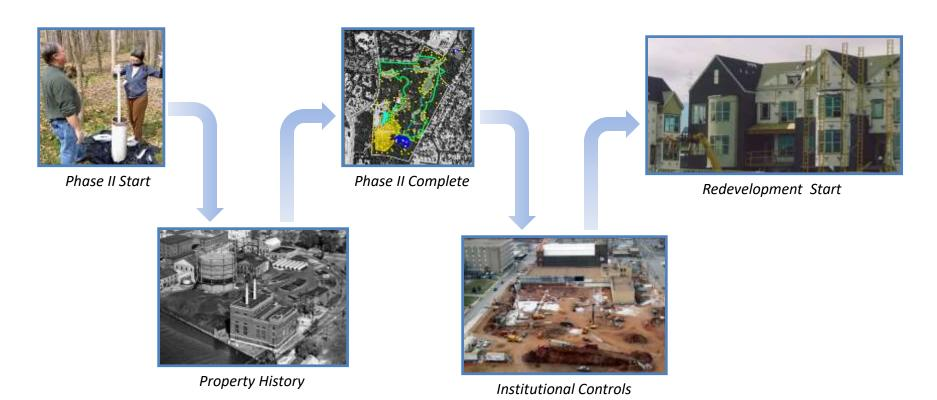
What Data Do You Report to ACRES?

- Geographic information about your sites
- Assessment activities and funding
- Contaminants found and media affected
- State program enrollment
- Cleanup activities and funding
- Redevelopment activities and funding
- Leveraging information
- Property history and ownership information
- Quarterly Report Generation (all assessment & cleanup)



When Do I Submit Data in ACRES?

 Data should be updated in ACRES as soon as there is new activity to report



In Place




How Does EPA Use the Data in ACRES?

- ACRES is the Brownfields Program system of record
- Programmatic data are primarily used to:
 - Analyze data across CAs to demonstrate and improve the success of the Brownfields Program
 - Respond to Congressional inquiries
 - Track and report Program goals and accomplishments
 - Create communication and outreach materials
 - Programmatic Capability Score Next Time You Apply



Brownfields Program Analysis – Sept 2010

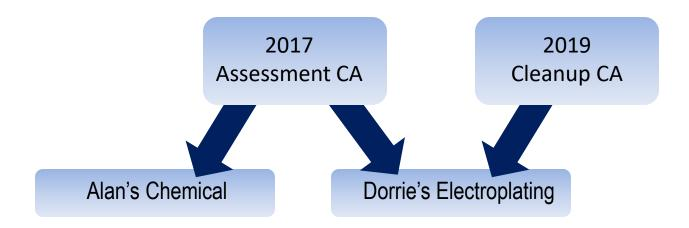
Brownfields At A Glance – July 2010





How Are Data Organized?

- Each signed Cooperative Agreement is one record in ACRES
- A single property record may be associated with more than one grant





Do I Need to Register? Yes!

- Follow instructions in your packet/Quick Reference Guide
 - FAQs/Quick Reference Guides
 - Webinars
 - Help Desk
 - Login Button
- Keep your ACRES handouts You will need them in December/January!
- You will need your eight-digit CA number and state abbreviation

DE 12345678 DE

♦ Your QEP can do ACRES - Include ACRES in your RFP/RFQ

