

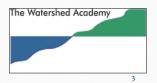


Guide to Our Webcasts

- To Ask a Question Type your question in the text box located at the bottom of your screen and click on the "Ask" button
- To Answer Poll Questions Click on the radio button to the left of your choice and click submit.
- To See Closed Captioning Turn your pop-up blocker off and click on the "closed captioning" button
- To Complete the Evaluation Answer questions in the slide window

Topics for Today's Webcast

- USDA's CEAP Project and US EPA
- USDA's CEAP Project: Project Overview and Watershed Assessments
- USDA's NIFA CEAP Watershed Synthesis: Lessons Learned



USDA's Conservation Effects
Assessment Project (CEAP)
and US EPA

Roberta Parry US EPA Office of Water

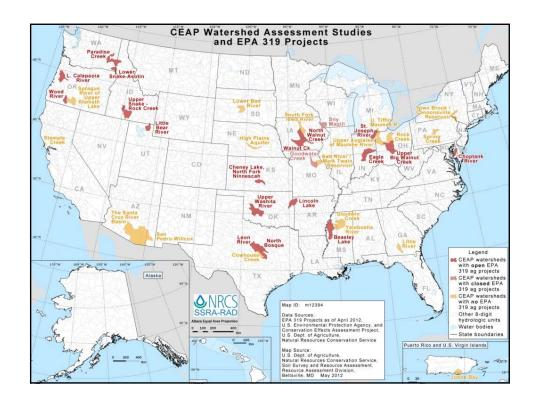
Conservation Effects Assessment Project (CEAP)

- Multi-agency effort to
 - quantify the environmental effects of conservation practices and programs, and
 - develop the science base for managing the agricultural landscape for environmental quality.
- Activities within CEAP
 - National / Regional Assessments
 - Watershed Assessment Studies
 - Bibliographies and Literature Reviews

5

US EPA History with CEAP

- 1st and 2nd CEAP coordinators were on detail to NRCS from EPA.
- EPA has served on the CEAP Steering Committee since the beginning.
- Participated in the watershed selection and other peer reviews.
- National / Regional Cropland Assessments
 - Mississippi River Basin
 - Utilization of the CEAP survey/modeling in design of the Mississippi River Basin Initiative
 - Chesapeake Bay
 - A 2nd, more intensive CEAP cropland survey is underway.
 - EPA will continue to coordinate with USDA as part of the joint 2011 workplan that outlines commitments for continued collaboration on accounting for agricultural conservation and coordinating modeling efforts.
 - This study will provide useful insights into how things have changed since the 2003-2006 study, what's working, what more needs to be done, and where there are opportunities to more comprehensively manage nutrients.
- Overlap with §319 projects in many of the CEAP watershed project areas.



CEAP Resources

- Wealth of information and products from CEAP.
- Cropland: Statistically valid survey on implementation of conservation practices
 - · complete nutrient management
 - sediment control
- Many journal articles
 - Synthesis paper from CEAP Agriculture Research Service watersheds.

Tomer & Locke (2011) Water Science & Technology 64:300-310

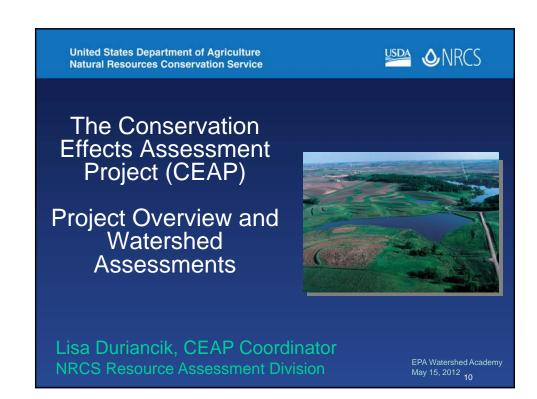
"The challenge of documenting water quality benefits of conservation practices: a review of CEAP watershed studies,"

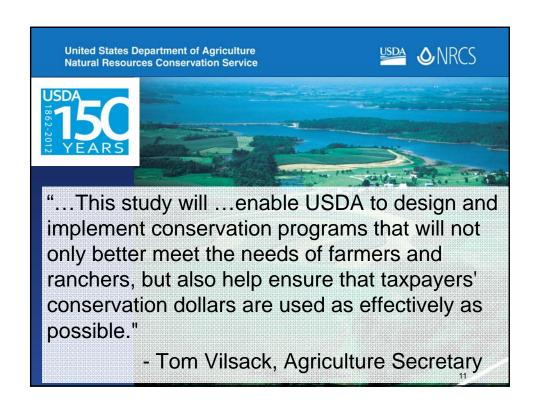
available in the National Agriculture Library digital collection at: http://ddr.nal.usda.gov/dspace/handle/10113/49869

- Conservation Insights watersheds, wildlife
- Literature Reviews: cropland, wildlife, wetlands, grazing lands

Applicability to EPA/State Programs

- CEAP provides many important lessons for
 - designing and targeting conservation practices, systems, and programs
 - understanding factors that effect the ability to measure changes in water quality
 - moving away from individual practice implementation to conservation systems at the watershed scale
- At a minimum these lessons can be applied to these EPA/state/local programs
 - nonpoint source
 - source water protection
 - TMDL development and implementation
 - wetland restoration
 - · water quality trading











Goals of CEAP

- Estimate conservation effects and benefits at regional and national scales (2003)
- · Quantify and establish the scientific understanding of conservation practice effects at watershed scales (2003)
- Improve efficacy of conservation practices and programs (2008)
 - Conservation Planning and Implementation
 - Management Decisions and

Policy

Duriancik, et al., 2008, JSWC Vol. 63, No. 6, pp.185A-197A. Maresch, et al., 2008, JSWC Vol. 63, No. 6, pp. 198A-203A.

United States Department of Agriculture Natural Resources Conservation Service





CEAP Vision for the Future (2008)

- Vision: enhanced natural resources and ecosystems through
 - more effective conservation
 - better management of agricultural landscapes
- Research
 - Build science base for environmental quality
 - · Evaluating alternative conservation strategies
 - · Identifying socio-economic factors
- Assessment
 - Estimate conservation effects and treatment needs
- Translating of Science into Practice
 - Implementing CEAP knowledge and insights Maresch, et al., 2008, JSWC Vol. 63, No. 6, pp. 198A-203A









AAAS Award: Exemplary Collaborative Case Study

Collaboration is critical to CEAP

- CEAP Interagency Steering Committee
 - USDA
 - Natural Resources Conservation Service
 - Agricultural Research Service & National Agricultural Library
 - National Institute of Food and Agriculture

 - Farm Service AgencyNational Agricultural Statistics Service
 - Economic Research Service
 - · U.S. Forest Service
 - U.S. Environmental Protection Agency
 - DOI U.S. Geological Survey
 - DOI Bureau of Land Management
 - DOI U.S. Fish and Wildlife Service
 - DOC National Oceanic and Atmospheric Administration
 - National Aeronautics and Space Administration
- Other partners: LGUs, State agencies, SWCS, TNC, Joint Ventures, AFWA, ESA, SSSA/ASA/CSSA...many others
- AAFC Watershed Evaluation of Beneficial Management Practices

United States Department of Agriculture Natural Resources Conservation Service





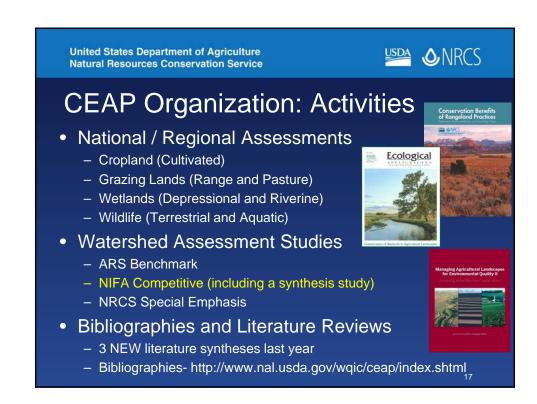
CEAP Organization: Activities

• National / Regional Assessments

- Cropland (Cultivated)
 - Grazing Lands (Range and Pasture)
 - Wetlands (Depressional and Riverine)
 - Wildlife (Terrestrial and Aquatic)

Focus on estimating conservation effects and assessing future conservation treatment needs CEAP Croplands









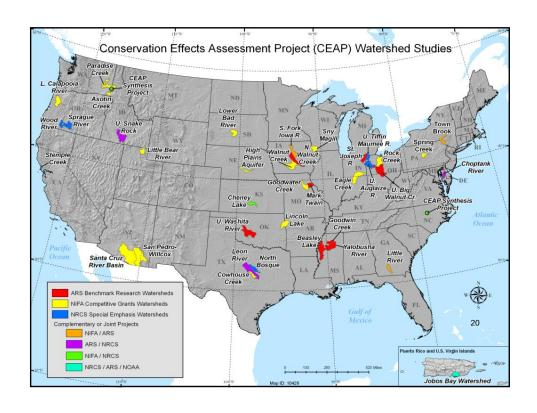
ARS CEAP Watersheds Key Findings —

"While practices improved water quality, problems persisted in larger watersheds.

This dissociation between practice-focused and watershedscale assessments occurred because:

- (1) Conservation practices were not [always] targeted at critical sources/pathways of contaminants;
- (2) Sediment in streams originated more from channel and bank erosion than from soil erosion;
- (3) Timing lags, historical legacies, and shifting climate combined to mask effects of practice implementation; and
- (4) Water quality management strategies addressed single contaminants with little regard for trade-offs among contaminants."

Tomer & Locke. 2011. Water Science & Technology 64:300-31. http://ddr.nal.usda.gov/dspace/handle/10113/49869



United States Department of Agriculture Natural Resources Conservation Service





Key questions: Watershed Assessments

- Effects of location, suites and timing of practices
- Interactions among practices
- Socio-economic factors that facilitate or impede implementation and maintenance
- Optimal suite and placement of conservation practices



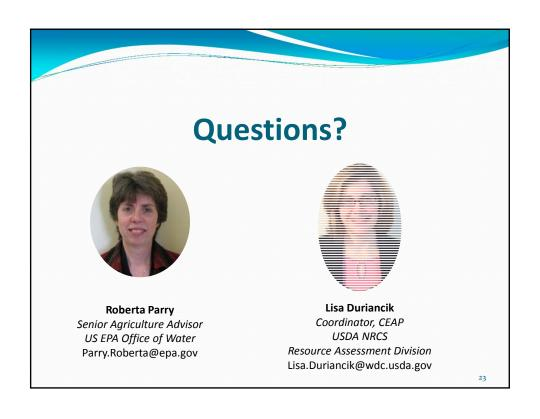
United States Department of Agriculture Natural Resources Conservation Service

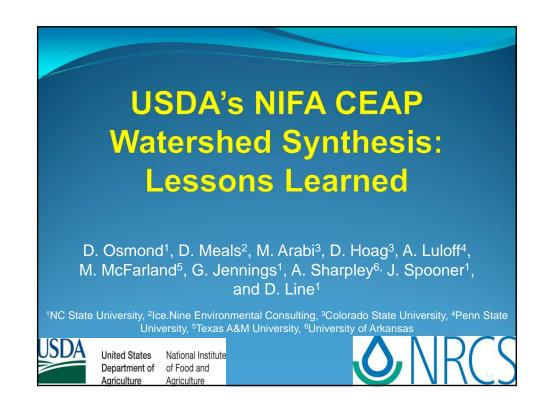




Approaches: Watershed Assessments

- Small Watershed Scale 8 to 12 HUCs
 - cropland and pastureland
- Long-term databases (10 to 30+ years)
 - retrospective analyses initially
- · Geospatially referenced data
 - land use history/land cover, soils, conservation practices, water monitoring data
- Model Use & Development
 - SWAT, AnnAGNPS, APEX, WEPP, CONCEPTS
- Human dimensions analysis





Relating Water Quality Change to Conservation Practice Adoption: A History

Black Creek Project,1978-1984. **NIFA CEAP, 2004-2011** The Rural Clean Water Program,1980-1995.

Hydrologic Unit Area Projects and Demonstration Projects, 1991-1994.

Model Implementation USEPA Section 319 National Nonpoint Program, 1978-1982 Source Monitoring Program, 1991 to present.




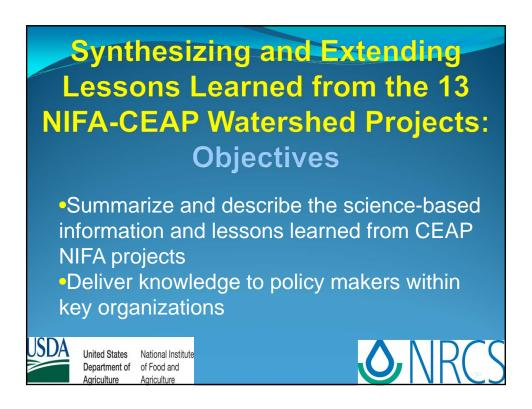
NIFA-CEAP Watershed Characteristics			
State	Water Resource	Pollutant of Concern	Pollutant Source
Arkansas	Lincoln Lake & streams	Р	Pastures, Animals, Development
Georgia	Little River	N, P	Crop Land
Idaho	Paradise Creek	Sediment	Crop Land
Indiana	Eagle Creek & Reservoir	Sediment, P, N, Atrazine, <i>E-Coli</i>	Crop Land, Development
Iowa	Walnut Creek	N	Crop Land
Kansas	Cheney Lake	P, Sediment	Crop Land, Animals
Missouri	Goodwater Creek	Atrazine, P, N, Sediment	Crop Land
Nebraska	High Plains Aquifer	N	Irrigated Crop Land
New York	Cannonsville Reservoir	Р	Crop Land, Animals
Ohio	Rock Creek to Lake Erie	Sediment, P	Crop Land
Oregon	Calapooia River	Temperature, E-Coli	Crop Land, Animals
Pennsylvania	Spring Creek	Sediment, N, P, Macro invertebrates	Pastures, Animals, Development
Utah	Little Bear River	P	Crop Land, Animals

Questions to Be Answered by All NIFA CEAP Projects

Four principal questions:

- 1. How do the timing, location, and implemented practices affect water quality at the watershed scale?
- 2. What are the relationships among conservation practices implemented with respect to their impact on water quality?
- 3. What social and economic factors facilitate or impede implementation of conservation practices?
- 4. What is the optimum set of conservation practices and optimal placement within the watershed in order to achieve water quality goals?





Methodology for Synthesizing Lessons Learned

- Framework or template
 - Compile information prior to site visit
 - Site visit: four person team
 - Project overview
 - Watershed tour
 - Discussions by topics
 - Template information reviewed by NIFA CEAP project personnel
 - Finalize project information

- Key informant survey
 - Identify participants
 - Project personnel
 - Agency personnel
 - Producers
 - Community leaders
 - NGOs
 - Agribusiness
 - Interview participants
 - Finalize key informant information

31

Number of Key Informant Interviews at Each NIFA-CEAP Watershed Conservation Effects Assessment Project (CEAP) Watershed Studies Co





Identify appropriate conservation practices



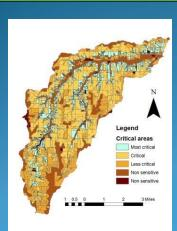
Before identifying and implementing appropriate conservation practices, it is critical to understand

- pollutants of concern
- pollutant sources
- hydrology

35

Land Treatment

Target practices to the most critical areas in the watershed and assure sufficient coverage



- Spatial distribution of treatment matters
- Past conservation practices have not been effectively targeted to critical source areas
- Sufficient numbers of practices

Understand how conservation practices function



- Conservation practices may function differently than expected
- Conservation practices may affect pollutants differentially
- Conservation practices may lead to other changes that affect water quality

37

Land Treatment

Understand the farmer's perspective



- Ability to see the pollutant or effects increases adoption
- Threat of regulation, implementation of regulation, or lawsuits focuses adoption

Understand the farmer's perspective



- Producers tend to select practices that encourage ease of management, increased yields, and or profits.
 - .."conservation competes with the time the farmer could be using to make money"

39

Land Treatment

Understand the farmer's perspective



- Technology changes or trust in a product can have large impacts in adoption
- Producers and professionals may see conservation practices differently
- Management practices are more frequently abandoned than structural practices

)

Understand human relations



- Conservation practice acceptance may take a generation
- Family dynamics affect conservation practice adoption

Conservation practice adoption is a multivariate choice

41

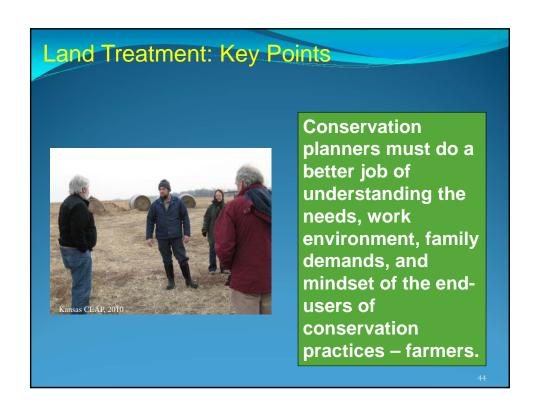
What would improve conservation education?

Focus on where farmers already obtain information

- Farmer to farmer works best
- Trusted local agency personnel
- Self-research, magazines, grower meetings, and demonstrations were also mentioned.
- Reduction in government services

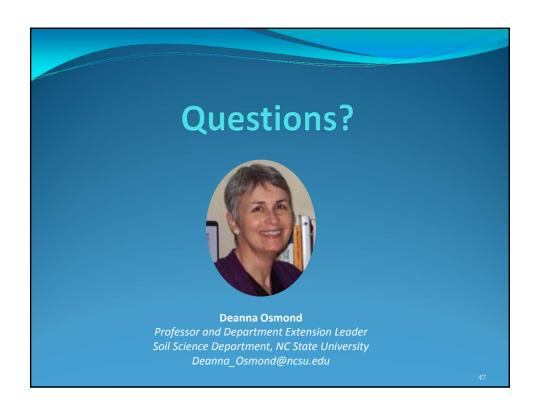




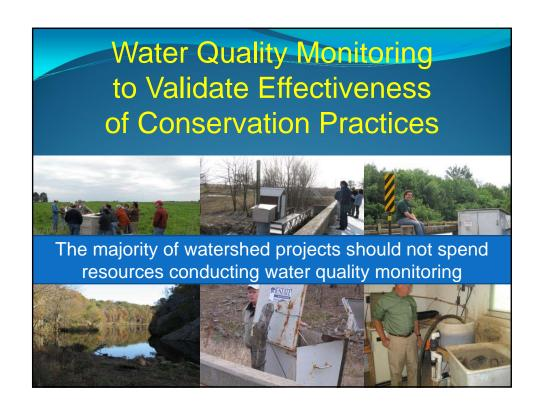


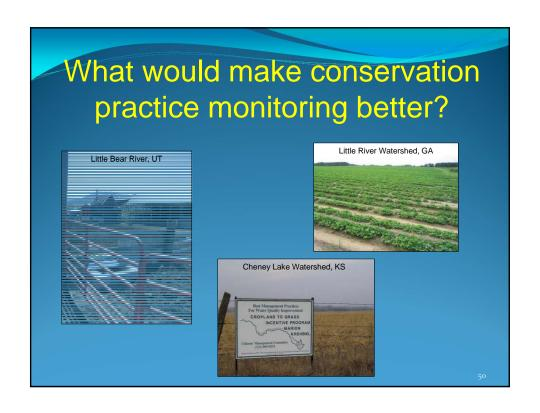


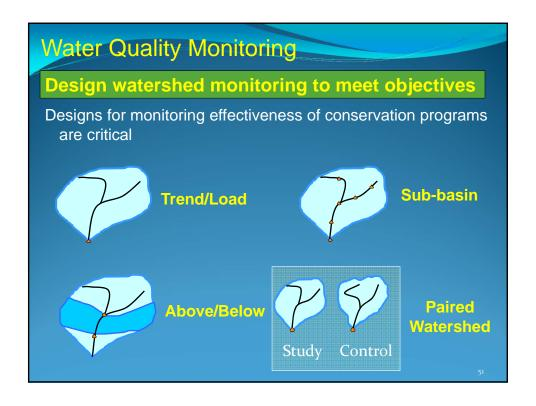















Water Quality Monitoring

Follow good monitoring practices



- Monitor the pollutant(s) being treated and important covariates
- Account for variability watershed, climate, pollutant generation
- Capture temporal patterns, e.g., storm events, seasons
- Capture spatial variation; focus on small watersheds
- Monitor at adequate duration to overcome lag time
- Monitor at adequate frequency
 - Infrequent fixed-interval grab samples for water quality variables coupled with sparse flow measurement cannot generate adequate load data

53

Water Quality Monitoring

Use care in relying on historical water quality data

- It is extremely challenging to rely on past water quality data for present-day analyses
- Historical water quality data should be evaluated critically as they may not be usable for contemporary purposes





Water Quality Monitoring

Use effective indicators of response to treatment



PA: effects of riparian buffers seen in simple number of aquatic organisms, but not community indices

UT: Aerial video used to evaluate effects of historical land treatment on riparian condition



55

Water Quality Monitoring

To couple water quality monitoring and land use it is critical to know status and location of practices

Must account for changes in land use and management when evaluating conservation practice impacts over time.

- Data on farming systems (e.g., split application of herbicides) needed to explain monitoring results
- Information on conservation practice operation and maintenance is critical in long-term projects, yet rarely obtained
- Need to extend oversight activity beyond initial installation period

Utah CEAP:



- Official records very limited on nature, location, timing, long-term operation and maintenance of conservation practice implementation
- More robust and accurate systems for tracking, operation, and maintenance are needed

Jackson-Smith et al. 2010. J Soil Water Cons. 65(6):413-423

Water Quality Monitoring

No matter how rigorous the water quality monitoring, it will be impossible to link observed changes in water quality to land treatment without equally rigorous land treatment and management monitoring.

- Lack of reliable data on conservation practice status especially operation and maintenance is a major problem
- Access to USDA practice data and records is very important and was difficult to obtain. However recent changes have made data access less difficult.

Without effective water quality AND land treatment monitoring, we are unlikely to be effective in linking conservation practices to water quality response.



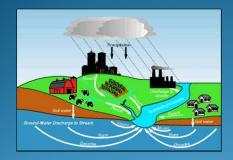
Water Quality Monitoring: Key Points



Monitoring must be designed to meet specific objectives in a specific context; generic programs or past data are unlikely to be effective

59

Water Quality Monitoring: Key Points



Understand the system being monitored – especially pollutants, sources, transport, and lag time

Water Quality Monitoring: Key Points

Good monitoring is necessary, but also complex, technically challenging, and expensive. Resources spent on poor design and execution are often wasted.

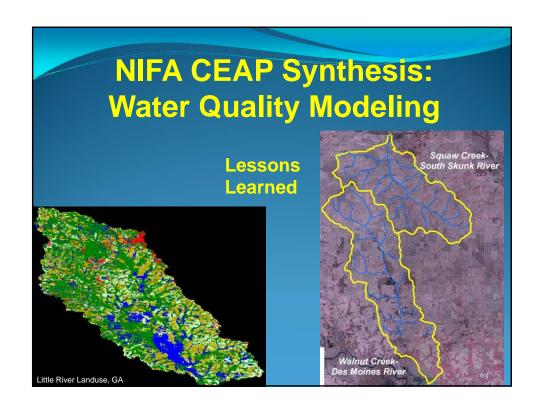


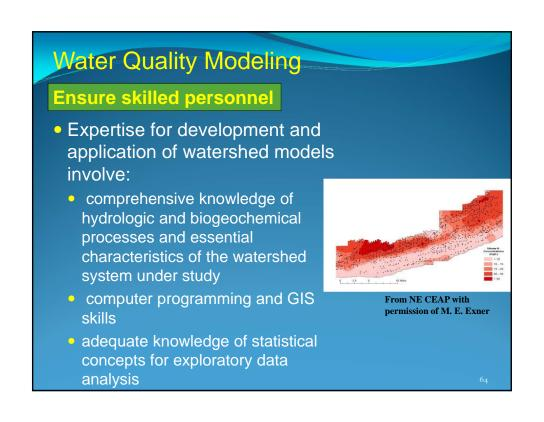
61

Water Quality Monitoring: Key Points

Knowledge of land use, management, and conservation practices is absolutely essential to understand effectiveness of conservation programs. Such data are often unavailable due to confidentiality or incomplete accounting.

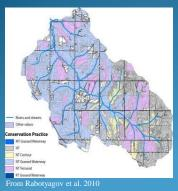






Water Quality Modeling

Select the appropriate model and analyze results



- Add additional algorithms if necessary to better represent hydrologic processes
- Use linked models, such as WEPP and CONCEPTS where appropriate but
 - be careful in linking models due to parameter interactions that lead to, for example, inaccurate identification of critical pollutant source areas and pathways
- Analyze model results relative to the biophysical system

65

Water Quality Modeling

Use modeling information and monitoring data

Benefits of land treatment options from modeling studies often overestimated reductions in sediment and nutrients relative to monitored trends due to:

- modeling uncertainties
- lack of sensitivity and/or statistical power in the monitoring program
- lag time between implementation of conservation practices and reduction of pollutants at the watershed outlet
- degradation of practices due to operation and maintenance issues
- unaccounted disturbances in the systems

Water Quality Modeling

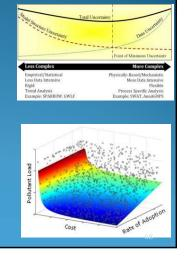
Models are still "young"

The Scientific basis of existing models for conservation planning is still evolving.....

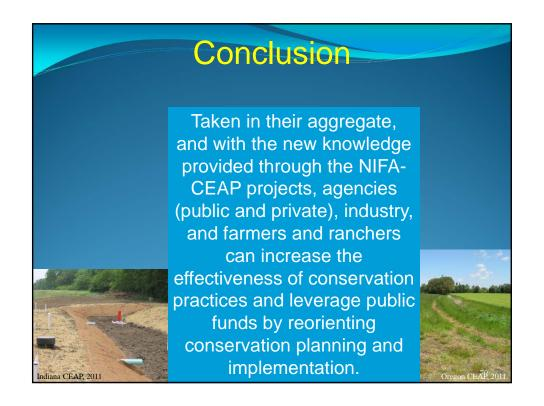
There are still many deficiencies in our knowledge and in existing modeling tools for representation of critical natural processes and key management actions at the watershed scale. In general, the complexity and non-linear nature of watershed processes overwhelm the capacity of existing modeling tools to reveal the water quality impacts of conservation practices.

Water Quality Modeling: Key Points

Models are very complex.
Select the correct model(s)
and modify if necessary.
Ensure sufficiently trained
personnel, well calibrated
and validate models, and
adequate water quality and
land treatment data, including
spatial and temporal changes
of these data.



Lessons From History Programs to link land treatment with water quality have been funded since 1978 with the goal of understanding conservation practice effects at the watershed scale. Some of the lessons learned in the NIFA-CEAP were observed in these earlier programs and projects; some 2004-2011. are new. The lessons were rarely integrated into most state and federal programming that funds conservation practices. With dwindling 91-1994. resources and mounting environmental onpoint degradation, it is essential that many of the 91 to present. lessons from NIFA-CEAP be integrated into policy and agency protocol if water resources are to be protected or improved.









June 14, 2012 Webcast:

Section 319 Nonpoint Source Projects Reducing Agricultural Pollution

Registration will be posted at www.epa.gov/watershedwebcasts

73

Participation Certificate

If you would like to obtain participation certificates for multiple attendees, type the link below into your browser:

http://owpubauthor.epa.gov/learn/training/wacad emy/upload/wawebcast_certificate_051512.pdf

You can type in each of the attendee's names and print the certificates.