

#### **EPA Tools & Resources Training Webinar**

#### **CyAN App:**

**Cyanobacteria Assessment Network Mobile Application** 

Tool for the Early Detection of Algal Blooms in US Freshwater Systems



Presenters: Blake Schaeffer, John Johnston and Darryl Keith US EPA Office of Research and Development (ORD)


#### **Partnership**












#### CyAN is a multi-agency (NASA, NOAA, USGS and EPA) effort

that supports environmental management and public use of US lakes and reservoirs by providing a capability of *detecting and quantifying algal blooms* using satellite data records and disseminating this information through a mobile application developed and hosted by EPA.

- CyAN App provides water quality managers with a user-friendly tool that reduces the complexities associated with accessing satellite data to allow *fast, efficient, initial assessments* across lakes and drinking water reservoirs.
- Data from the Ocean and Land Colour Instruments (OLCI) sensor onboard the European Space Agency Copernicus Sentinel-3 satellite are used in *near real-time* to make initial water quality assessments and quickly alert managers to potential problems and emerging threats related to cyanobacteria.

#### **Impact of CyAN**

Supporting the environmental management and use of U.S. waters, protecting human health, conserving money and resources using satellite data records





#### **Sentinel-3A Satellite Remote Sensing**



Video Source: European Space Agency

### Ocean and Land Colour Instrument (OLCI)

■ Revisit: 2-3 day

Spatial resolution: 300m

Surface water measures












## **Known Issues with Satellite Remote Sensing**

- Mixed pixels, drought/flood dynamics
- Ice and snow
- Provisional data may have errors
- Test QA flags now applied for mixed pixels and snow/ice

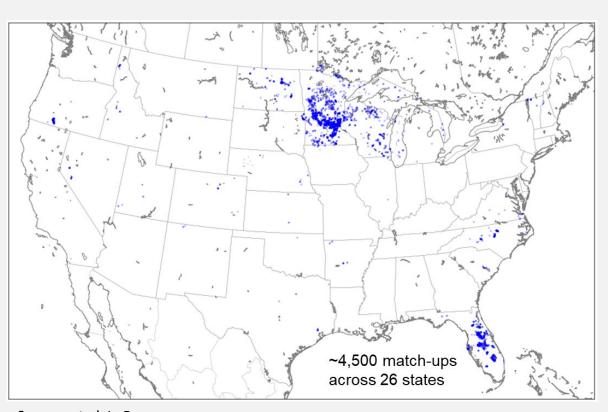








#### **Initial Chlorophyll Validation**




CI\_cyano Chl 120 Satellite Value 100 20 N: 4905 Mean Bias: 1.416 Mean Abs Err: 1.681 in situ chl (µg/L)

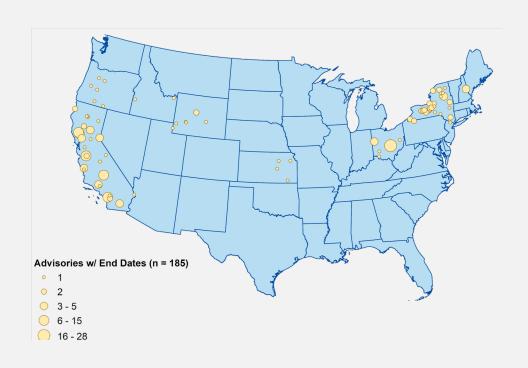
Seegers et al. In Prep.

**Bottle Samples** 



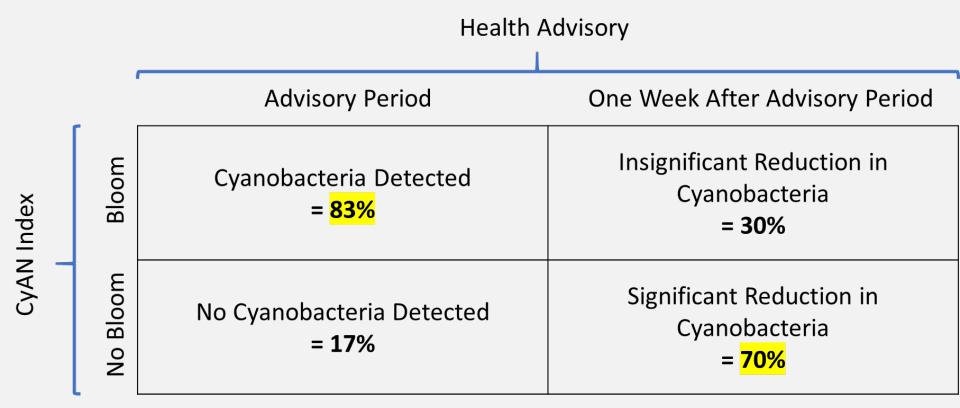
#### **State Health Advisory Validation**





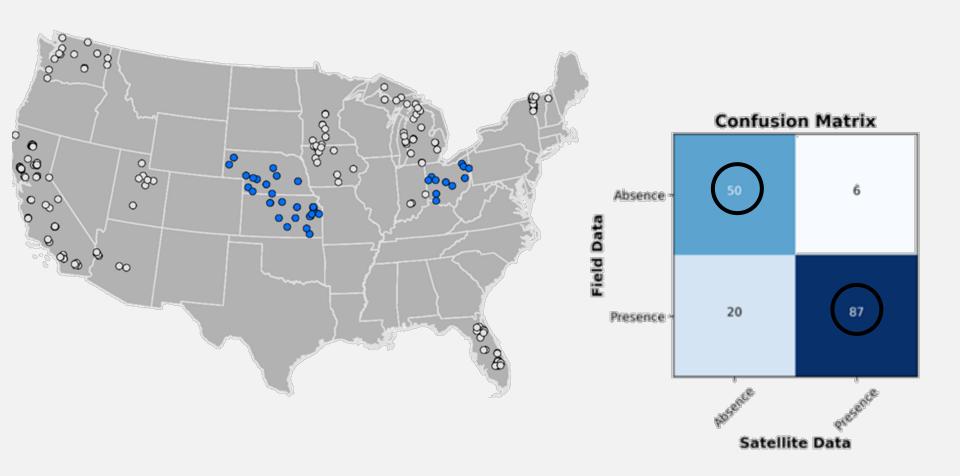


#### **Health Advisory Validation**





#### **Toxin Health Advisory Validation**









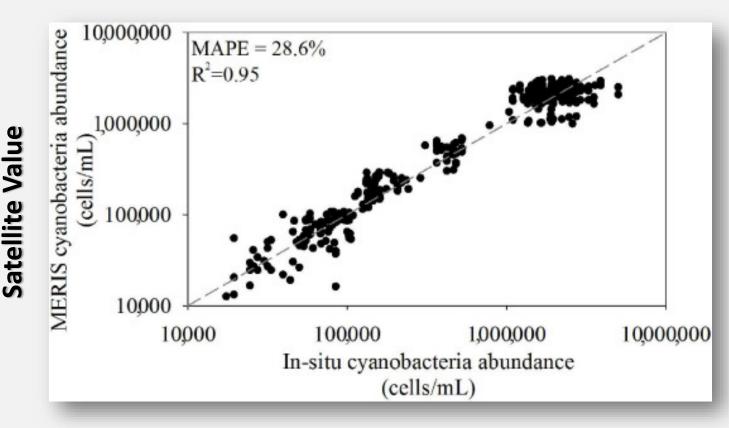
Clark et al. 2015. Ecological Indicators.

doi.org/10.1016/j.e colind.2017.04.046



Lunetta et al. 2015.
Remote Sensing of
Environment.
doi.org/10.1016/j.rse
.2014.06.008

#### **Initial Cyanobacteria Validation**



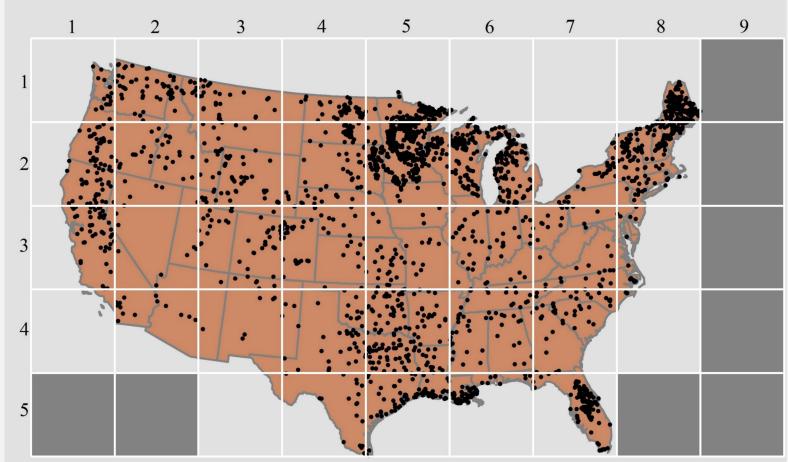
**Bottle Samples** 

Satellite results represent what is seen in the field.



#### Can I use the CyAN App for my lake?

CyAN app provides access to cyanobacterial bloom satellite data for over 2,000 of the largest lakes and reservoirs across the US



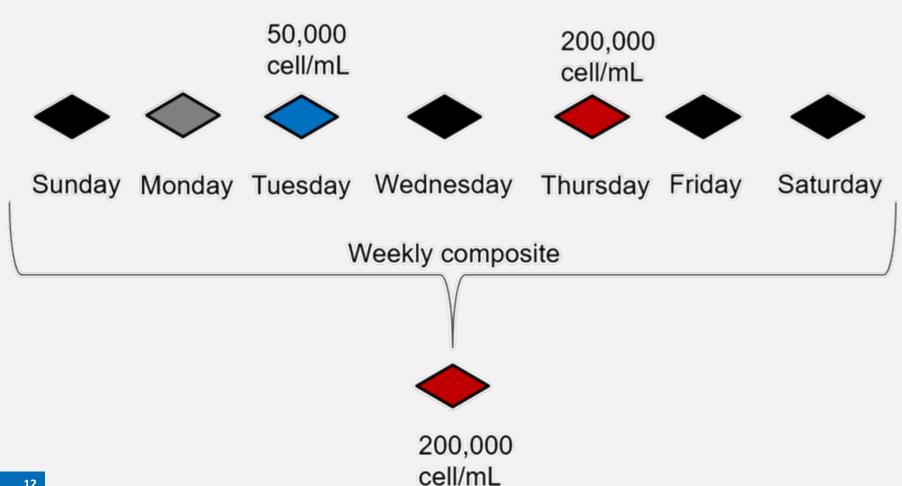


Schaeffer et al 2018.
Environmental
Modelling & Software.
doi.org/10.1016/j.e
nvsoft.2018.08.015



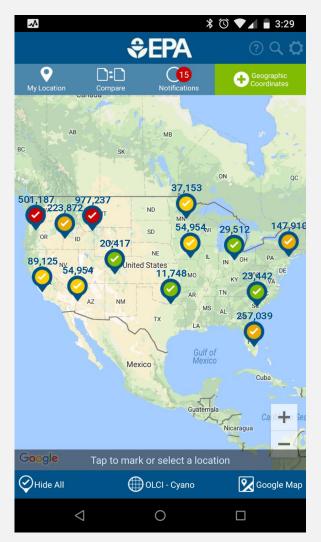
#### Weekly Data Behind the Scenes

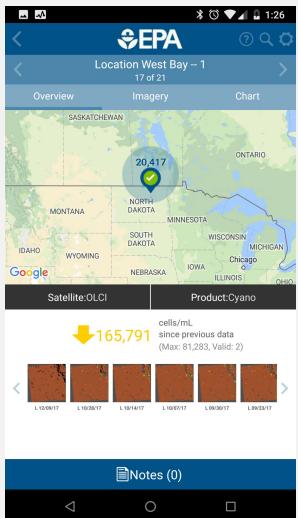


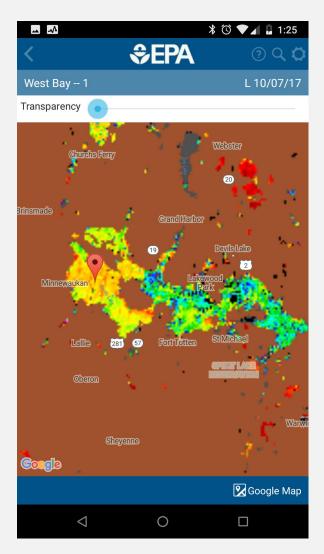




#### **Mobile App Overview**



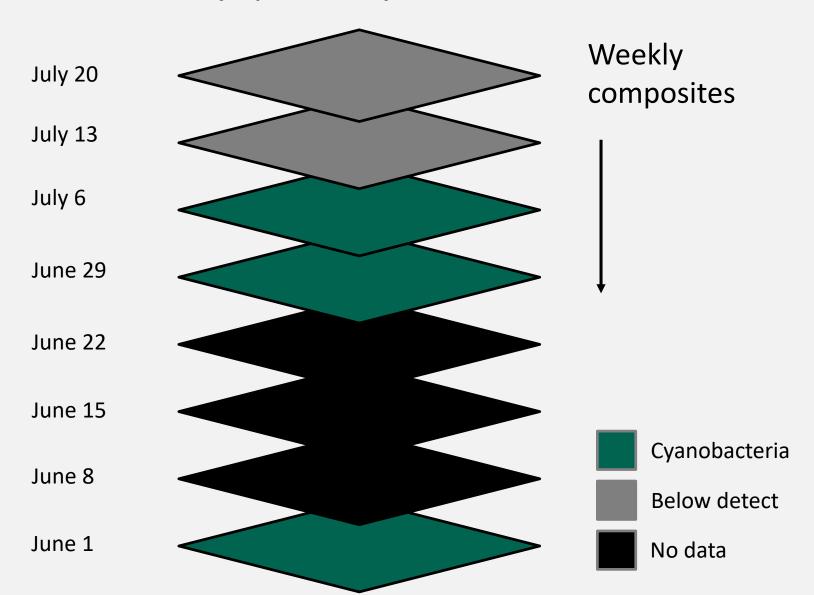


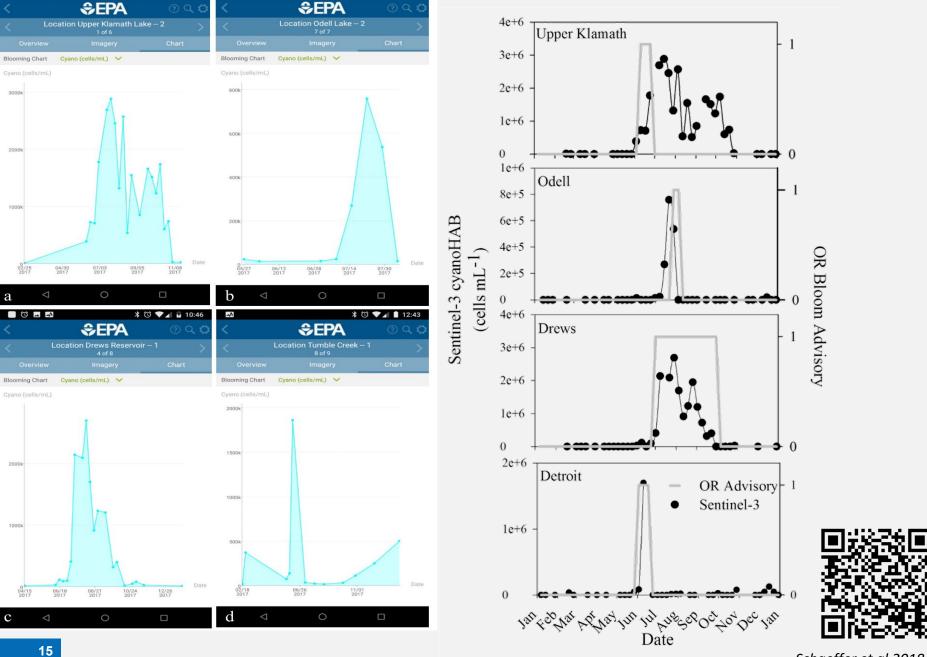




#### Is the App Up-to-Date?

Only reports when cyanobacteria is detected.





₮ 🛈 🔻 🛮 10:44

Schaeffer et al 2018.

© \_ ^

緣 🗑 ▼ 🔏 🖟 10:40



#### **Step-by-Step Training**





# Single point location example







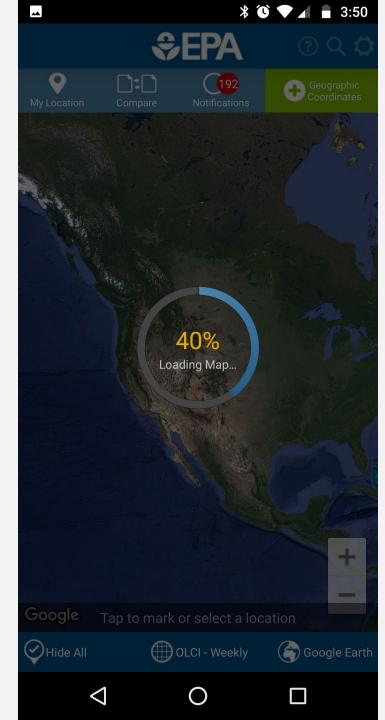








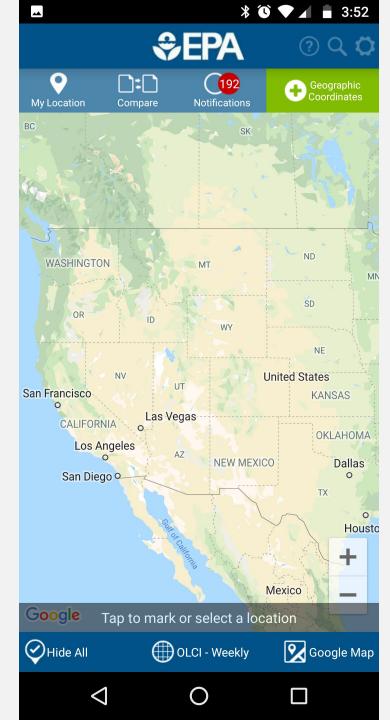








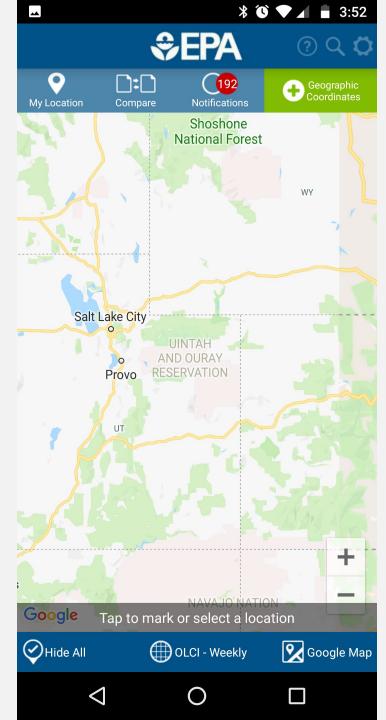












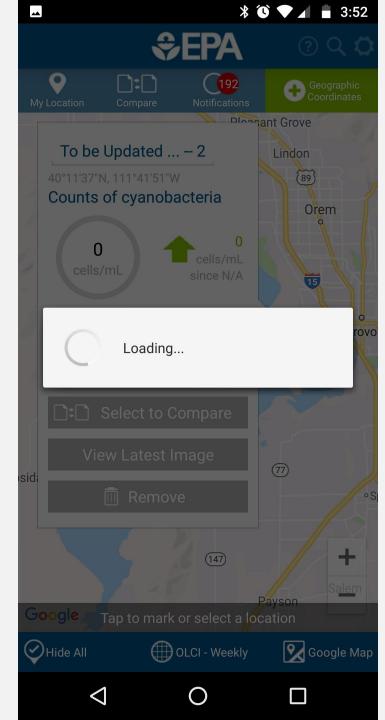




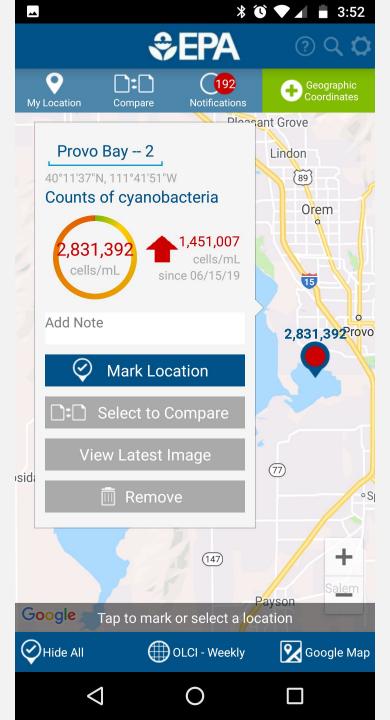








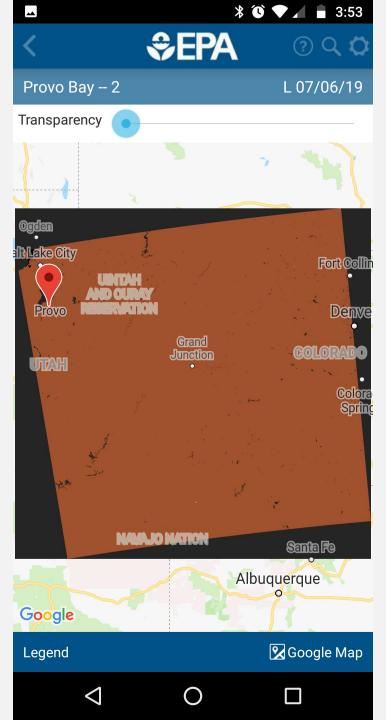




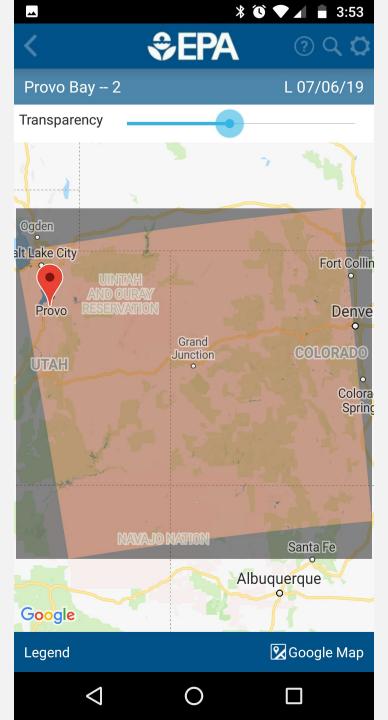




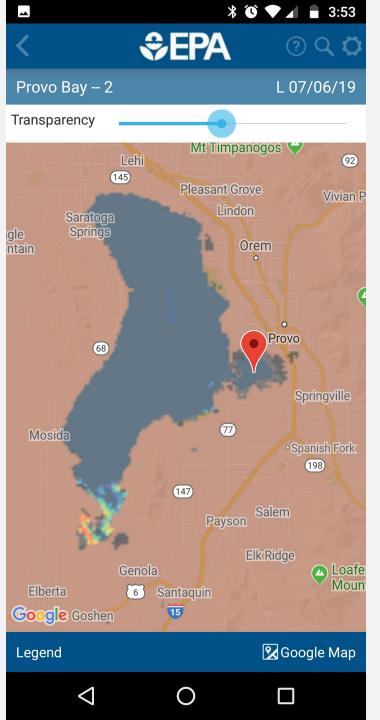












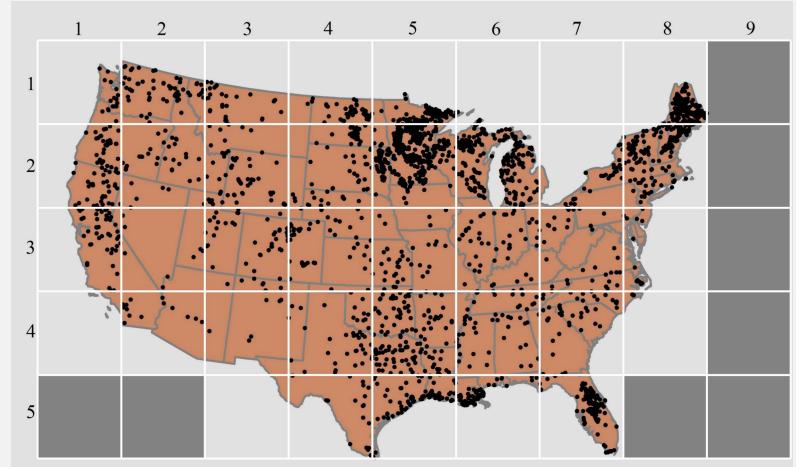


#### View the country in minutes



#### Can I use the CyAN App for my lake?

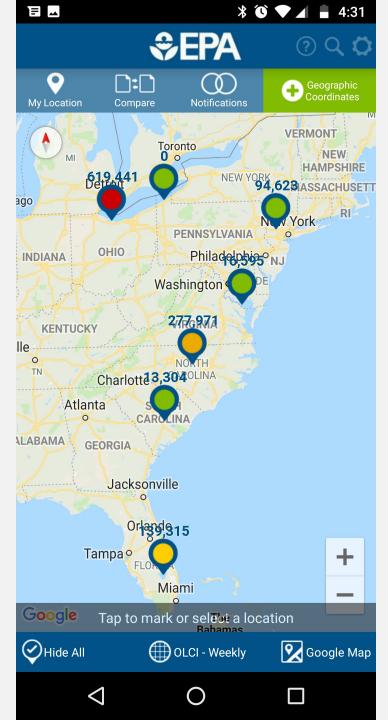
CyAN app provides access to cyanobacterial bloom satellite data for over 2,000 of the largest lakes and reservoirs across the US



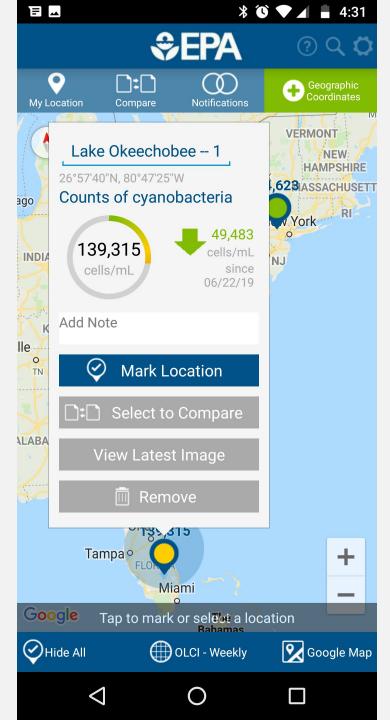


Schaeffer et al 2018. Environmental Modelling & Software. doi.org/10.1016/j.e nvsoft.2018.08.015

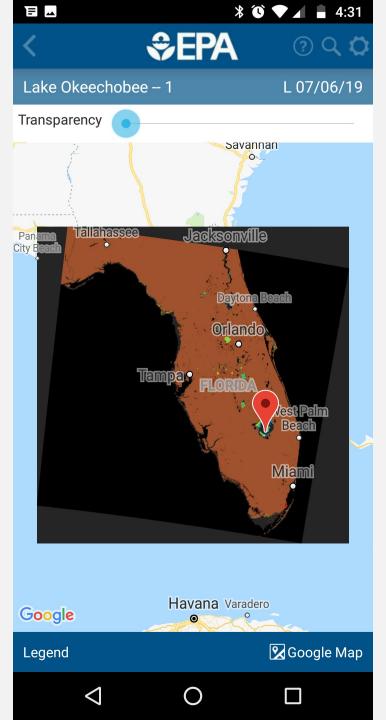









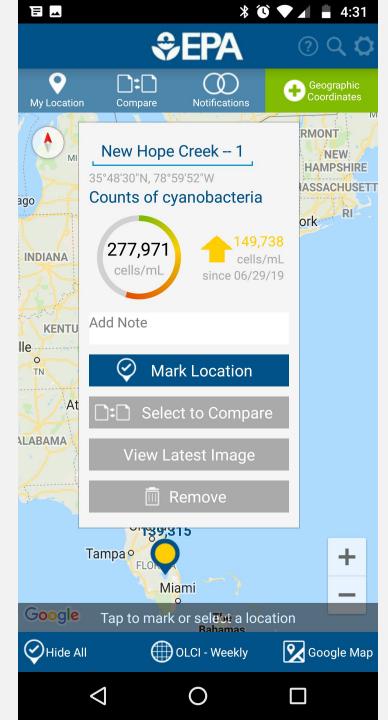




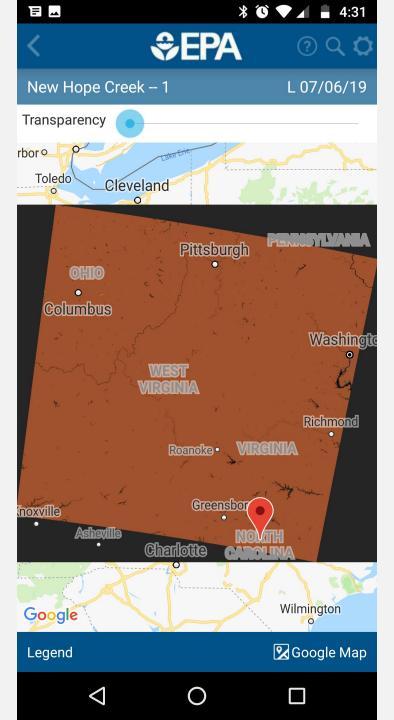




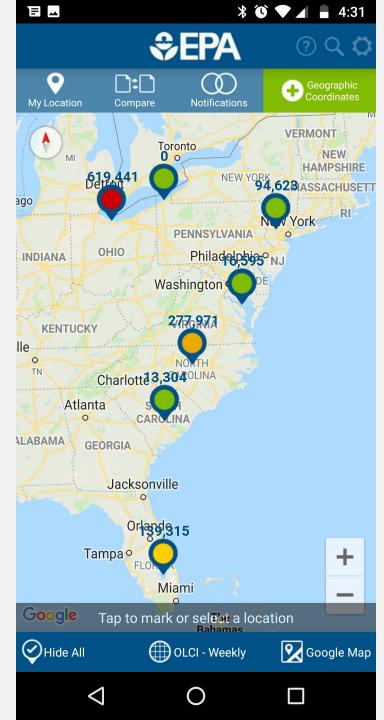




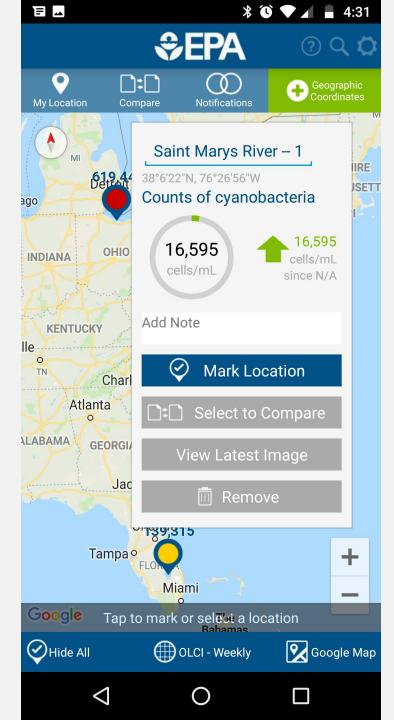




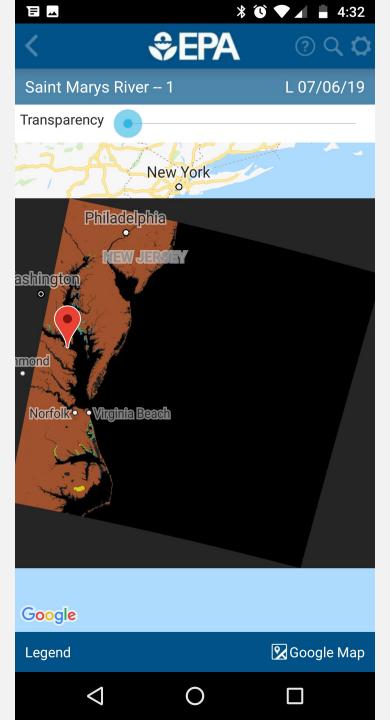




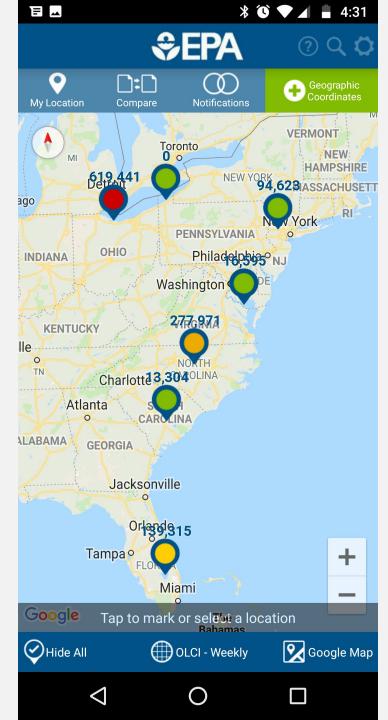




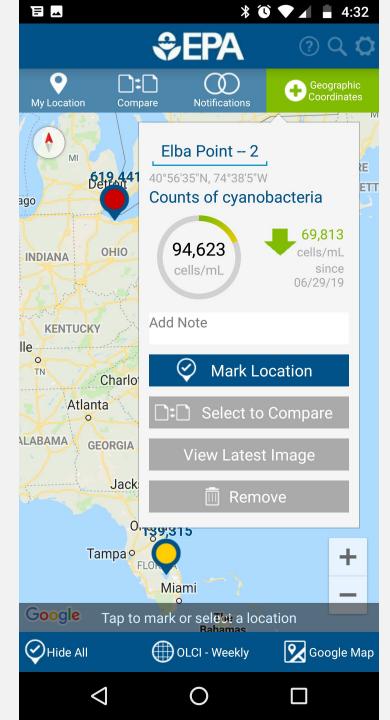








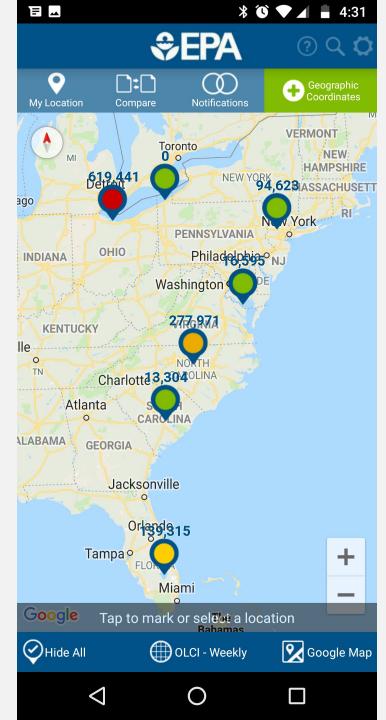




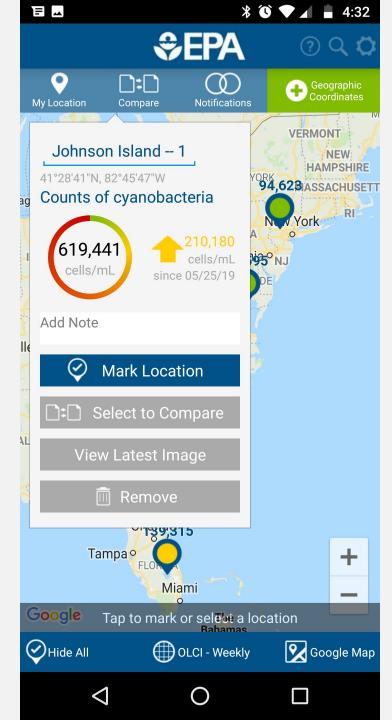













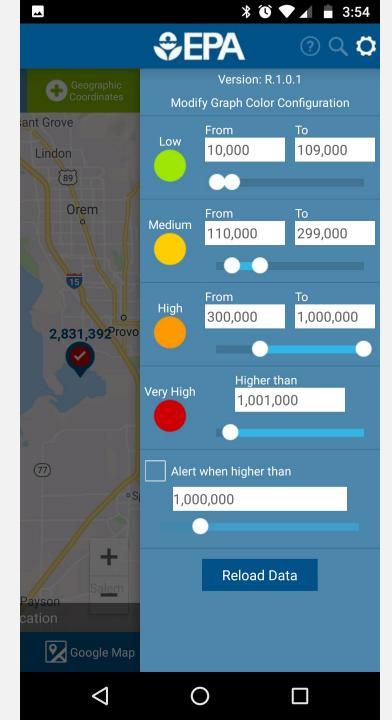




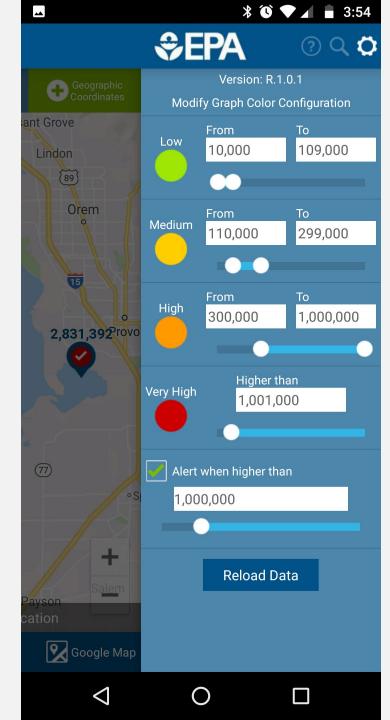




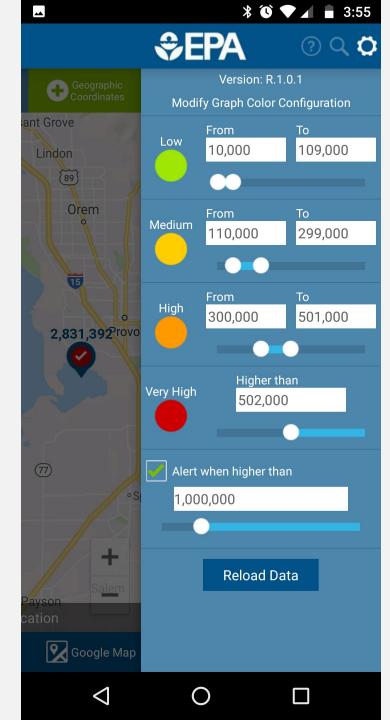








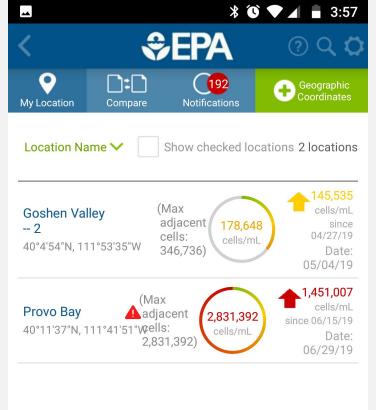




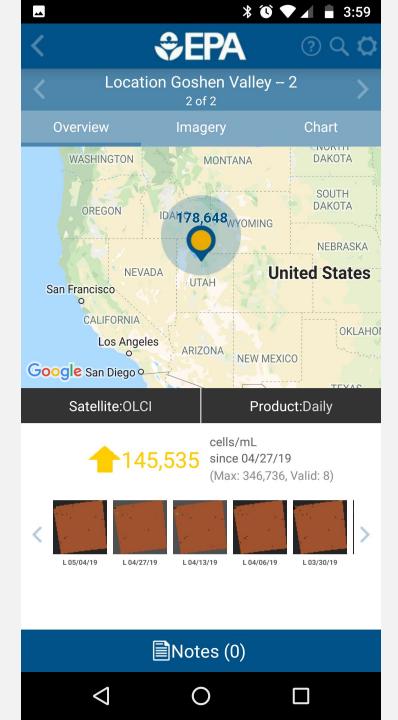




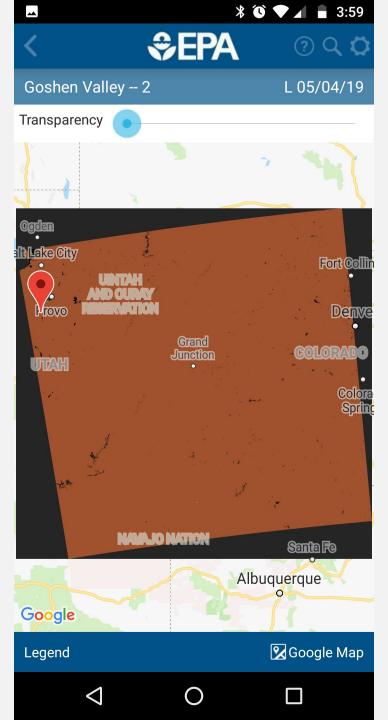








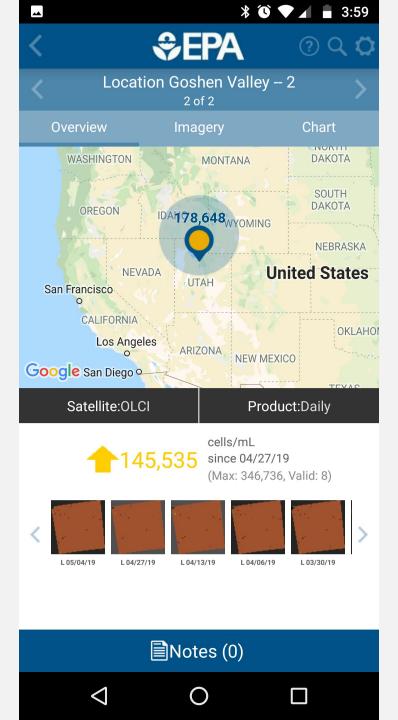




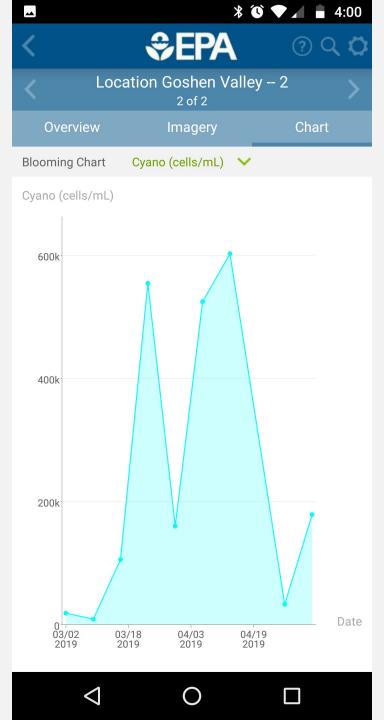












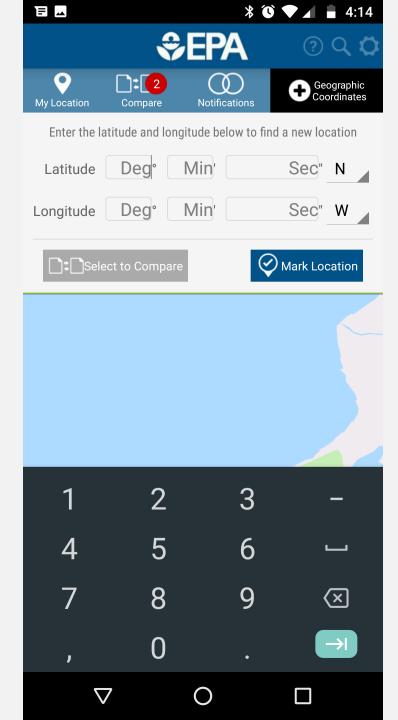


## **Specific GPS location**

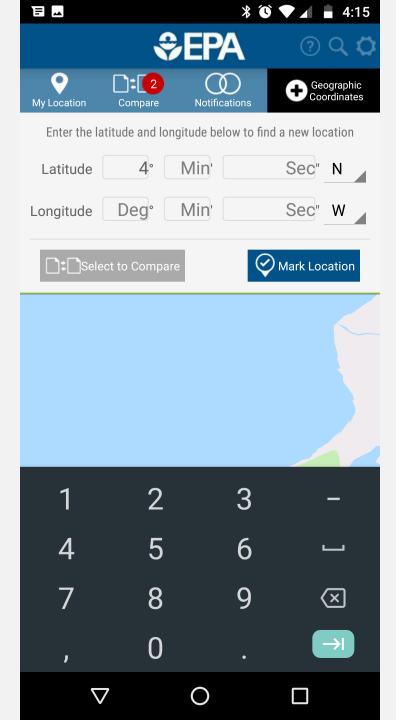




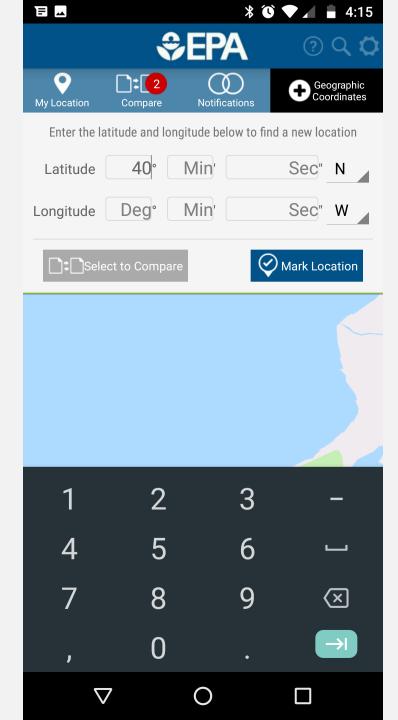




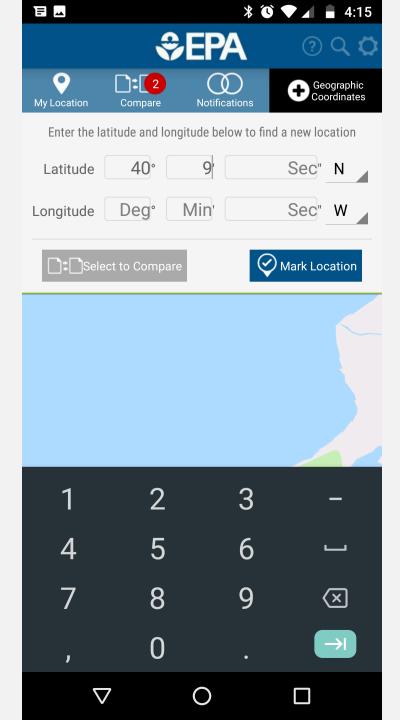




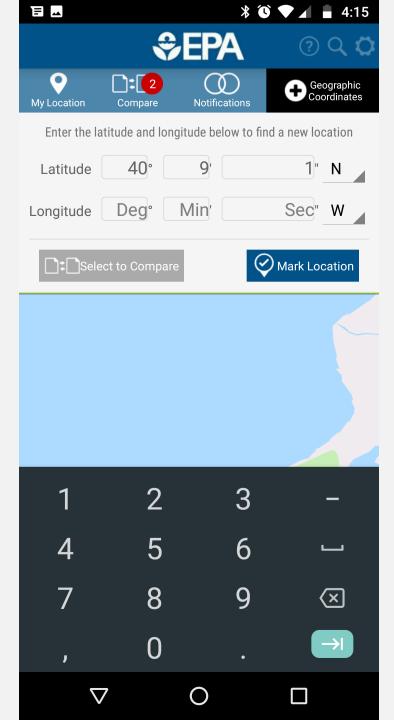




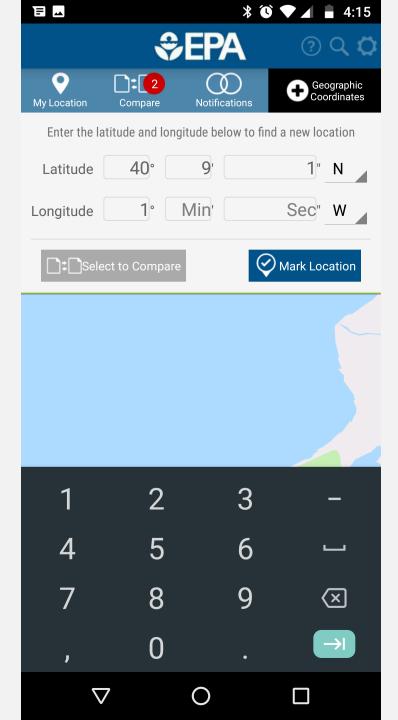




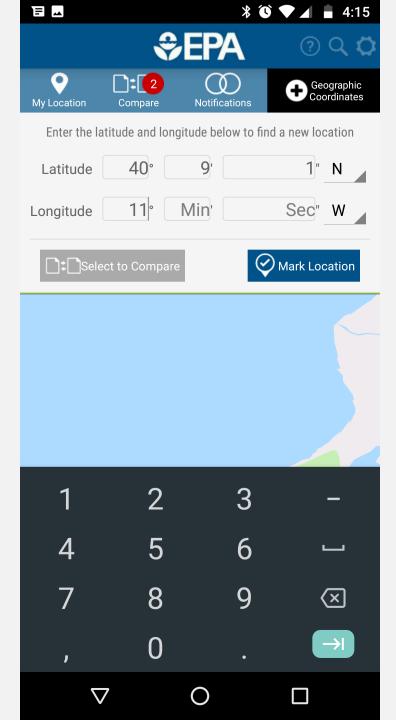




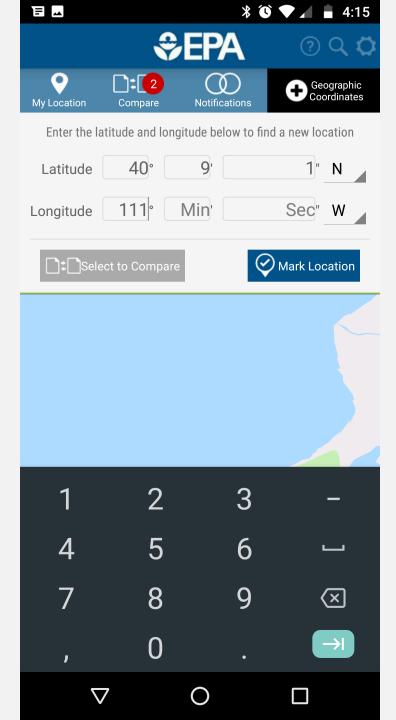




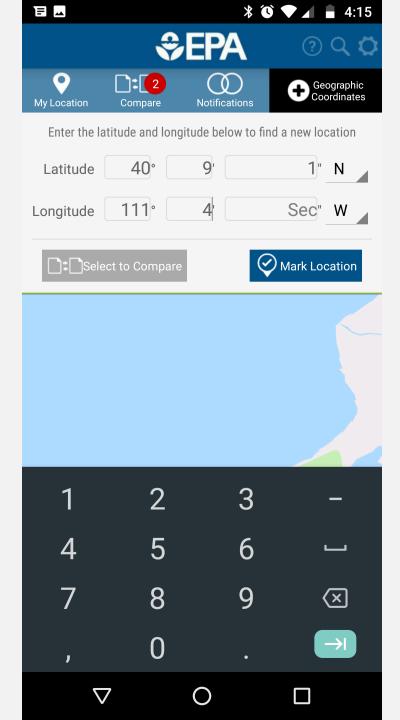




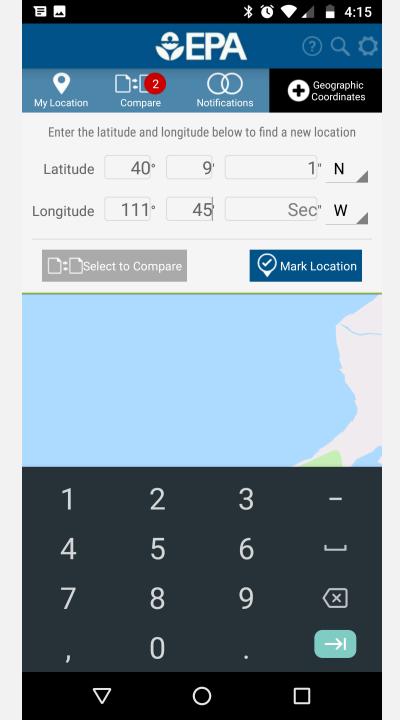




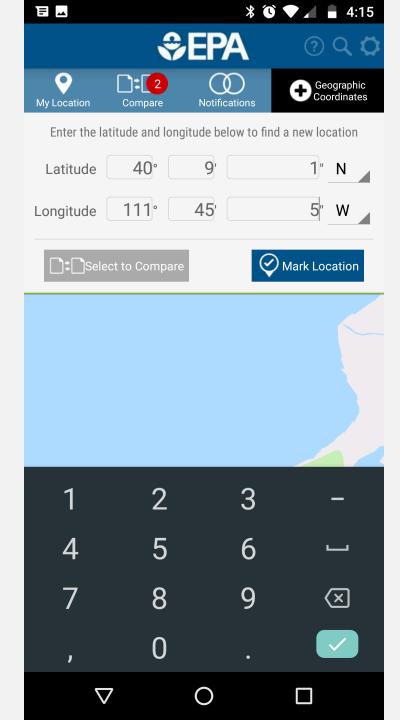




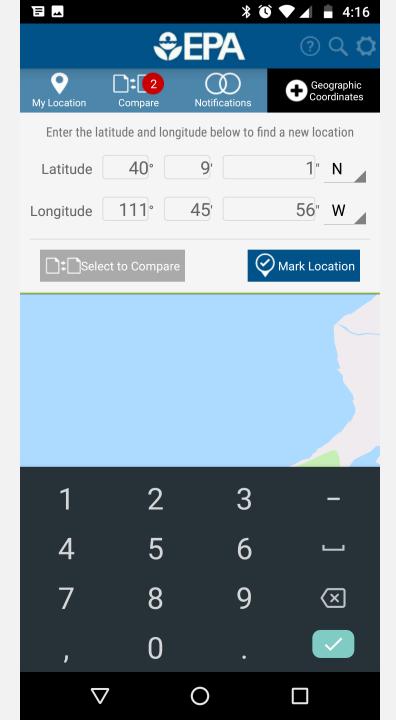




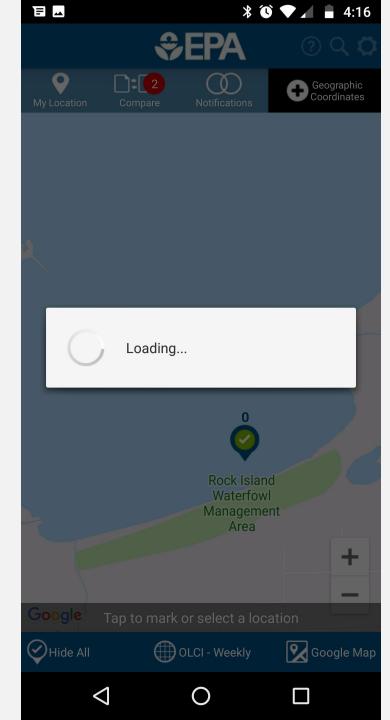




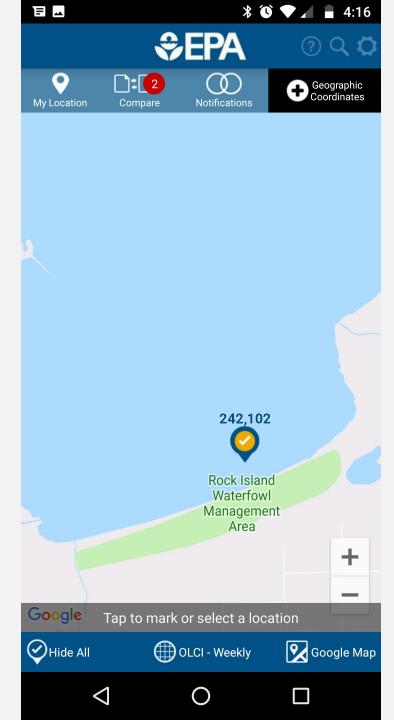








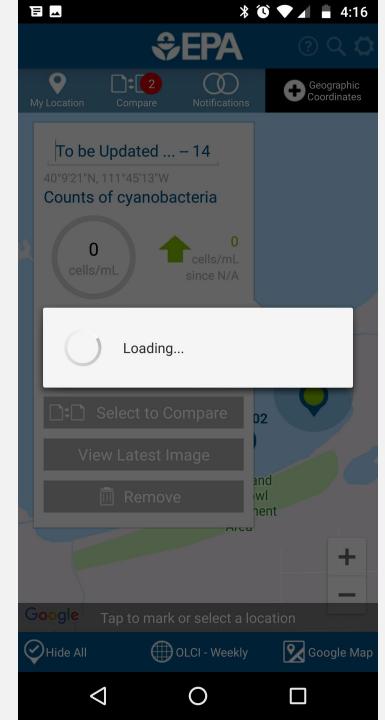




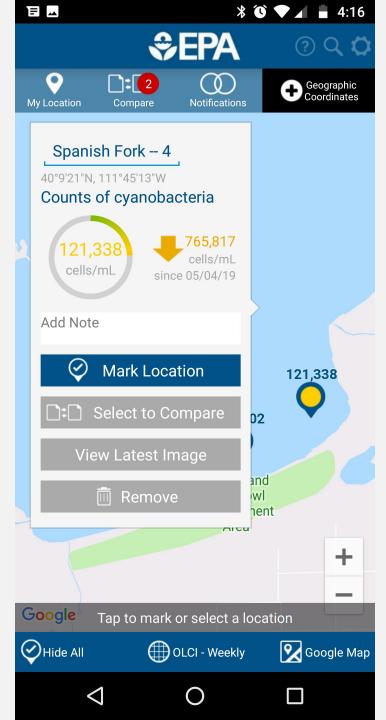


# **Recreation area**

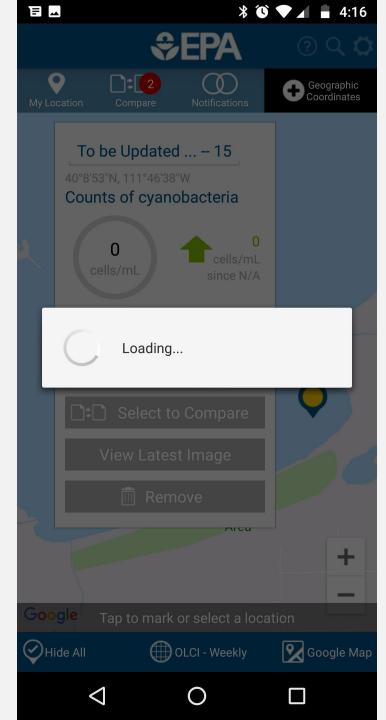




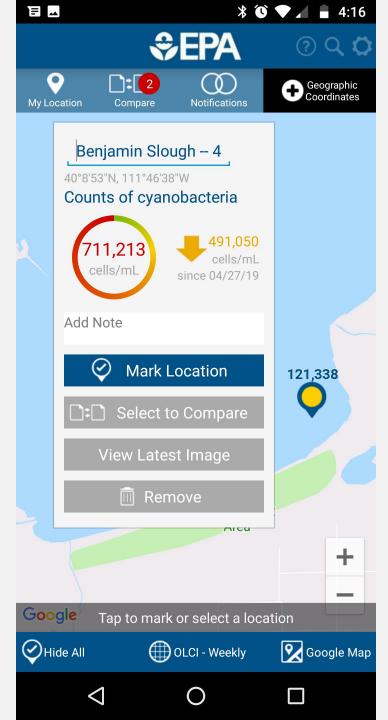








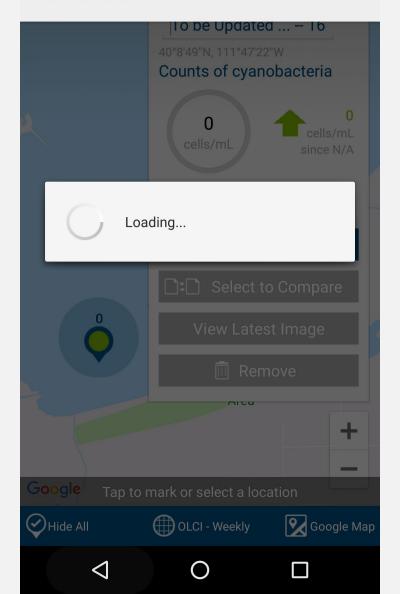




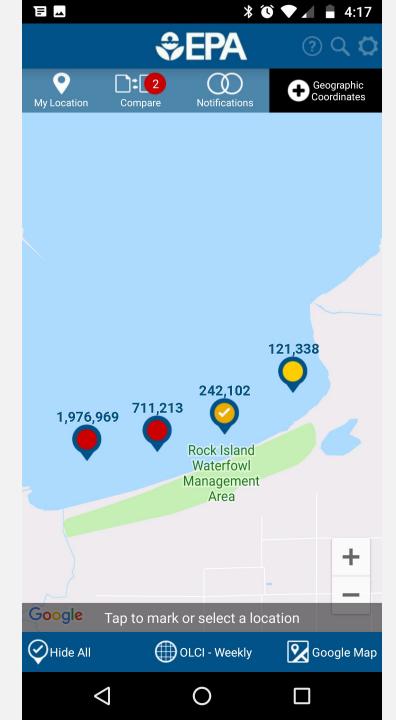




#### MARK AS READ REPLY









## **Contacts**

#### **Blake Schaeffer**

Physical Scientist
Center for Environmental Measurement and Modeling
EPA Office of Research and Development
Schaeffer.Blake@epa.gov

#### **John Johnston**

Supervisory Biologist
Center for Environmental Measurement and Modeling
EPA Office of Research and Development
Johnston.JohnM@epa.gov

### **Darryl Keith**

Research Oceanographer
Center for Environmental Measurement and Modeling
EPA Office of Research and Development
Keith.Darryl@epa.gov

Download the CyAN app today:

epa.gov/water-research/CyANapp

Contact us about the CyAN app: CyAN@epa.gov



Disclaimer: The views expressed in this presentation are those of the authors and do not necessarily represent the views or policies of the US EPA. Any mention of trade names or commercial products does not constitute EPA endorsement or recommendation for use.